Líttle Green Lake Aquatíc Plant Management Plan

June 9, 2011





Natural Resource Group, LLC

W7766 Redwood Road

Beaver Dam, WI 53916 (920) 210-7135

Aaron Gruenewald - Aquatic and Environmental Biologist

AQUATIC PLANT MANAGEMENT PLAN

LITTLE GREEN LAKE Green Lake County, Wisconsin

June 9, 2011

Prepared for:

Little Green Lake Protection and Rehabilitation District PO Box 212 Markesan, Wisconsin 53946

Prepared by:

Natural Resource Group, LLC

Aaron C. Gruenewald / Aquatic and Environmental Biologist, W7766 Redwood Road, Beaver Dam, WI 53916, Phone/Fax: 920-885-9219, acgruenewald@gmail.com

> Aaron C. Gruenewald Aquatic and Environmental Biologist

ACG

June 9, 2011

TABLE OF CONTENTS

1.0	EXECUTIVE SUMMARY	1
20	INTRODUCTION	3
2.0	2.1 Lake History and Morphology	
	22 Fishery	
	2.3 Watershed Overview	
	2.4 Water Quality	
	2.4.1 Trophic Status	.4
	2.5 Aquatic Plant Management History	6
	2.6 Goals and Objectives	6
30	PROJECT METHODS	7
U.U	3.1 Existing Data Review	
	3.2 Aquatic Plant Survey and Analysis	/
		/
4 N	AQUATIC PLANTS AND WATER QUALITY	8
- U	4.1 The Ecological Role of Aquatic Plants	
	4.2 Aquatic Invasive Plant Species	
	4.3 Other Aquatic Invasive Species	
	4.4 Aquatic Plant Survey (2005)	
	4.4.1 Free-Floating Plants	
	4.4.2 Floating-Leaf Plants	
	4.4.3 Submergent Plants	
	4.4.4 Emergent Plants	
	4.5 Floristic Quality Index	
	4.6 Water Quality	
	4.6.1 Temperature	
	4.6.2 Oxygen	
	4.6.3 Nutrients	
	4.6.3.1 Phosphorus	
	4.6.3.2 Nitrogen	
	4.6.3.3 Nitrogen/Phosphorus Ratio	
	4.6.4 Chlorophyll <i>a</i>	
	4.6.5 Alkalinity	
	4.6.6 Transparency	
b.U	CONCLUSIONS AND POSSIBLE MANAGEMENT OPTIONS	
		22
	5.2 Possible Management Options	
	5.2.1 Manual Removal	
	5.2.2 Mechanical Harvesting	
	5.2.3 Aquatic Herbicide Treatment	
	5.2.4 Drawdown	25
60	RECOMMENDED ACTION PLAN	26
	6.1 Manual Removal	
	6.2 Mechanical Harvesting	
	6.3 Selective Herbicide Treatment	
		29

June 9, 2011

TABLE OF CONTENTS (continued)

	6.5 Milfoil Weevils	29
	6.6 Sensitive Areas	30
	6.7 AIS Prevention and Control Plan	30
	6.7.1 Watercraft Inspection	
	6.7.2 Monitoring	
	6.7.3 APM and AIS Education	
	6.8 Nutrient Controls and Watershed Management	
	6.9 Public Education	33
	6.10 Monitoring	
	6.10.1 APM Technologies	33
	6.10.2 Public Input	00
	6.10.3 Periodic Aquatic Macrophyte Surveys	00
	6.10.4 Water Quality Monitoring	00
70		95 95
<i>I.</i> U		jj

FIGURES

Figure 1:	Little Green Lake Location
Figure 2:	Little Green Lake Bathymetry Map
Figure 3:	Little Green Lake Aquatic Plant Survey Sample Locations
Figure 4a-4c:	2005 WDNR Aquatic Plant Distribution Maps
Figure 5a-5c:	2006 WDNR Aquatic Plant Distribution Maps
Figure 6a-6c:	2007 WDNR Aquatic Plant Distribution Maps
Figure 7a-7c:	2008 WDNR Aquatic Plant Distribution Maps
Figure 8a-8c:	2009 WDNR Aquatic Plant Distribution Maps
Figure 9a-9c:	2010 WDNR Aquatic Plant Distribution Maps
Figure 10:	Little Green Lake Aquatic Plant Harvesting Areas

TABLES

- Table 1:
 Taxa Detected During 2005 2009 WDNR Aquatic Plant Survey's
- Table 2:
 Aquatic Plant Community Statistics
- Table 3:
 2005 Aquatic Plant Taxa-Specific Statistics
- Table 4:
 2006 Aquatic Plant Taxa-Specific Statistics
- Table 5:
 2007 Aquatic Plant Taxa-Specific Statistics
- Table 6:
 2008 Aquatic Plant Taxa-Specific Statistics
- Table 7:
 2009 Aquatic Plant Taxa-Specific Statistics
- Table 8:
 2010 Aquatic Plant Taxa-Specific Statistics
- Table 9:Floristic Quality Index
- Table 10:
 Milfoil spp., Curly-leaf Pondweed, Coontail, and Elodea Community Statistics

APPENDICES

Appendix A:	2005 - 2010 WDNR Aquatic Plant Survey Statistics	6 pages
Appendix B:	2005 - 2010 WDNR Aquatic Plant Survey Entry Data	53 pages
Appendix C:	Blue-Green Algae in Wisconsin Waters – Frequently Asked Questions	4 pages
Appendix D:	Summary of Aquatic Plant Management Alternatives	12 pages
Appendix E:	NR107 WI Adm Code and NR 109 WI Adm. Code	7 pages
Appendix F	WDNR Harvesting Worksheet and Record Keeping Logs	8 pages
Appendix G:	Sensitive Area Information	1 pages
Appendix H:	Public Education Materials	9 pages

Natural Resource Group, LLC

1.0 EXECUTIVE SUMMARY

Little Green Lake is a 466 acre lake located in the town of Green Lake in southeast Green Lake County, Wisconsin. Little Green Lake exhibits fair water quality but experiences periods of dense aquatic plant and algal growth. The aquatic plants on the lake provide important habitat for fish and wildlife, but dense plant growth has historically been a nuisance condition, interfering with recreation on the lake (e.g. boat navigation, swimming, canoeing, and other recreation activities). The District currently operates one aquatic plant harvester to address nuisance plant growth on the lake and developed an Aquatic Plant Management (APM) Plan to obtain a long term harvesting permit from the Wisconsin Department of Natural Resources (WDNR) and to help guide future aquatic plant management.

Water quality data collected in 1986 - 2007 indicate a eutrophic lake system. Nutrients from within the lake, nutrients flowing into the lake from two intermittent inlets and from land uses within the watershed are likely enhancing aquatic plant growth. During 2005 to 2010 the WDNR conducted aquatic plant survey's to help monitor current aquatic plant conditions. The aquatic macrophyte community of Little Green included a minimum of 7 species (9 visual) in 2005 to a max of 13 species in 2008 of floating leaved, emergent, and submerged aquatic vascular plant species. Floristic quality index's (FQI) (help assess lake quality using the aquatic plants that live in a lake) ranged from a low of 12.47 in 2005 to a high of 17.79 in 2008 and 17.75 in 2009 and 2010.

Two aquatic invasive plant species Eurasian watermilfoil (*Myriophyllum spicatum*) and Curly-leaf pondweed (*Potamogeton crispus*) were identified in high densities and frequency. Two native aquatic plants Elodea (*Elodea canadensis*) and Coontail (*Ceratophyllum demersum*) were also identified in high densities and frequency. All four species are many times at nuisance levels limiting lake access for both recreation and navigation.

The District has prepared a comprehensive APM Plan to manage nuisance aquatic plant growth on Little Green Lake which includes the following components

Manual Removal:	Individual property owners can manually remove nuisance aquatic plants in the lake offshore from their property to a maximum width of 30 feet for native aquatic plants and an unlimited width for exotic species to provide pier, boat lift, swimming, or fishing.
Mechanical Harvesting:	The District will continue mechanical harvesting for navigation purposes in accordance with the conditions of a WDNR-issued harvesting permit.
Selective /Nuisance Chemical Control:	The District will continue using chemical herbicides for navigation, recreation, and exotic species relief purposes in near shore areas where the harvestor can not operate and in open water areeas for aquatic invasive species (AIS) control. Both selective and nonselective chemicals will be used to maintain navigation, private access for boating, fishing and swimming, and to manage nuisance levels of aquatic plants both native and aquatic. This activity can be completed by the District or individual landowners (WDNR permit is required).

W7766 Redwood Road Beaver Dam, WI 53916 O: (920) 885-9219 C: (920) 210-7135

Other components of the APM Plan include periodic review of APM technologies, nutrient control efforts by the District and landowners, historic water quality monitoring in 1986-2001 and 2007, periodic aquatic macrophyte surveys completed in 2005 - 2010, aquatic species prevention and control, and public education about the value of aquatic plants and threat of aquatic invasive plant species.

An Aquatic Invasive Species (AIS) prevention and control plan will be implemented through watercraft inspection, monitoring, and APM and AIS education. Nutrient controls and watershed management will continue to drive many District goals and objectives. Water quality monitoring will also be completed to monitor lake water quality and its impact on and/or a result of proposed management activities to help facilitate future aquatic plant management.

June 9. 2011

Little Green Lake Aquatic Plant Management Plan – Little Green Lake Protection and Rehabilitation District

2.0 INTRODUCTION

Little Green Lake is located in the town of Green Lake just north of the City of Markesan in southeast Green Lake County, Wisconsin. Figure 1 depicts the lake location [Wisconsin Department of Transportation (WDOT)]. Little Green Lake provides year around activities ranging from, fishing, motorized boating activities, canoeing, pontooning, wildlife viewing, snowmobiling, cross country skiing, and ice fishing. Little Green Lake is primarily used for sport fishing, recreational activities, and relaxation.

Little Green Lake exhibits fair water quality and experiences periods of dense aquatic plant and algal growth (Ramaker & Associates, 1999). Excessive algae and rooted aquatic plant growth are identified as the primary lake use impairments. While the aquatic plants on the lake provide important habitat for fish and wildlife, dense aquatic plant growth on Little Green Lake has historically interfered with recreation on the lake (e.g. boat navigation, recreation and swimming). In response to the lake users concerns, the Little Green Lake Protection and Rehabilitation District (Little Green Lake P&R District) was formed in 1984. Recent changes in Wisconsin's aquatic plant management laws and the subsequent Wisconsin Department of Natural Resources' (WDNR) administration of their aquatic plant management program (NR 109 Wis. Adm. Code) have required that the District update there 1999 Aquatic Plant Management Plan (APM Plan).

This APM Plan was designed to meet the District's needs for nuisance aquatic plant relief and the WDNR's requirements (e.g. applying for permits under Chapter NR 107 and Chapter NR 109 Wisconsin Administrative Code for aquatic plant chemical control and harvesting). This APM Plan summarizes the lake morphology and lake watershed characteristics; reviews historical aquatic plant management activities; discusses the District's, goals and objectives; presents the aquatic plant ecology; presents results of the recent 2005 - 2009 WDNR aquatic plant survey's; evaluates feasible aquatic plant management alternatives; and provides a selected suite of aquatic plant management options in a comprehensive and integrated APM Plan.

2.1 Lake History and Morphology

Little Green Lake is a 466-acre groundwater seepage lake and has approximately 4.2 miles of shoreline. Groundwater seepage lakes are defined as systems that lack a significant inlet or outlet. Surface water enters Little Green Lake from precipitation, groundwater and via two intermittent inlets. A static water level is maintained on Little Green Lake by a dam-regulated outlet structure on the east side of the lake on Highway 44. The lake's mean depth is 10 feet with a maximum depth of 26.5 feet (Ramaker and Associates, 1999). Figure 2 illustrates the bathymetry of Little Green Lake.

2.2 Fishery

The fishery is comprised of panfish, largemouth bass, smallmouth bass, northern pike, walleye, and muskellunge. The WDNR has stocked Little Green Lake with walleye, muskellunge, and northern pike over a variety years since 1972.

2.3 Watershed Overview

Little Green Lake's watershed is approximately 2,131 acres or 3.33 square miles with a watershed-to-lake surface area ratio of 3.57, a low-ratio lake. A low watershed to lake ratio generally means that runoff within the watershed has less of an impact on a lake's water quality. This relatively low watershed-to-lake ratio also means that projects within the watershed often help reduce point and non-point nutrient sources and are sometimes easier to identify within a watershed dominated by agricultural land uses and fertile soils.

The watershed consists predominantly of the Plano-Mendota-St. Charles soils association (United States Department of Agriculture, 1977). Watershed topography is gently rolling, with the most dramatic elevation changes just north of Little Green Lake. The lake's elevation is situated at approximately 922 feet above mean level (Ramaker & Associates, 1997).

Land uses within the watershed of Little Green Lake are identified as:

Agriculture 77% or 1,641 acres Wooded 15% or 320 acres Urban 5% or 106 acres Road 3% or 64 acres

Potential nutrient loadings to Little Green Lake may be occurring from all of the above land uses. Agricultural runoff however, is known to contribute significant quantities of sediment-laden runoff and nutrient loading to receiving water bodies, especially after significant rainfall events.

2.4 Water Quality

2.4.1 Trophic Status

Trophic status is a measure of nutrient enrichment and primary productivity as determined by correlating total phosphorus, chlorophyll *a*, and secchi disk depths. A trophic state is a measure of a lake's biological productivity, which may range from nutrient-poor and relatively unproductive to nutrient-rich and highly productive. Water resource managers and scientists use the Carlson's and/or Wisconsin Trophic State Index (TSI) to monitor Wisconsin lakes water quality. Aquatic resource managers use the secchi disk, total Phosphorus, and chlorophyll *a* data and apply Carlson's and/or Wisconsin's TSI to place the water into one of the following categories based upon the degree of eutrophication.

Category	TSI	Lake Characteristics
Oligotrophic	1-40	Clear water; oxygen rich at all depths, except if close to mesotrophic border; then may have low or no oxygen; cold-water fish likely in deeper lakes.
Mesotrophic	41-50	Moderately clear; increasing probability of low to no oxygen in bottom waters.
Eutrophic	51-70	Decreased water clarity; probably no oxygen in bottom waters during summer; warm-water fisheries only; blue-green algae likely in summer in upper range; plants also excessive.
Hypereutrophic	70-100	Heavy algal blooms throughout the summer; if > 80 , fish kills likely in summer and rough fish dominate.

Trophic Category Descriptions

All lakes undergo a natural aging process, shifting from an oligotrophic state to an eutrophic state. Human activities can accelerate this aging process through nutrient and sediment additions from agriculture, lawn fertilizers, septic systems, and urban storm sewers. TSI values have held very constant over the years on Little Green ranging from the 40's in spring/early summer and increasing to the 60's during the summer months. Eutrophic lakes typically have turbid water, can develop anoxic hypolinia during the summer, may have excessive aquatic macrophytes, and will normally only support warm-water fisheries (Shaw, 1994). TSI = 60 - 14.41 ln Secchi disk (meters) or 9.81 ln Chlorophyll a (ug/L) + 30.6 or 14.42 ln Total phosphorus (ug/L) + 4.15.

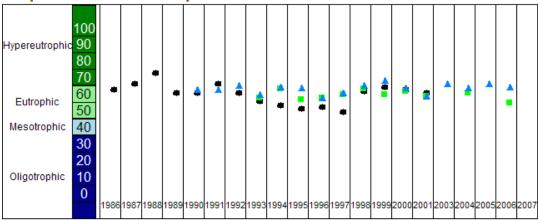
Page 5	
--------	--

June &), 2011
--------	----------------

TSI	TSI Description
TSI < 30	Classical oligotrophy: clear water, many algal species, oxygen throughout the year in bottom water, cold water, oxygen-sensitive fish species in deep lakes. Excellent water quality.
TSI 30-40	Deeper lakes still oligotrophic, but bottom water of some shallower lakes will become oxygen- depleted during the summer.
TSI 40-50	Water moderately clear, but increasing chance of low dissolved oxygen in deep water during the summer.
TSI 50-60	Lakes becoming eutrophic: decreased clarity, fewer algal species, oxygen-depleted bottom waters during the summer, plant overgrowth evident, warm-water fisheries (pike, perch, bass, etc.) only.
TSI 60-70	Blue-green algae become dominant and algal scums are possible, extensive plant overgrowth problems possible.
TSI 70-80	Becoming very eutrophic. Heavy algal blooms possible throughout summer, dense plant beds, but extent limited by light penetration (blue-green algae block sunlight).
TSI > 80	Algal scums, summer fishkills, few plants, rough fish dominant. Very poor water quality.

Several sampling events by WDNR staff in 2005 and 2006 also provided secchi disk, total phosphorus, or chlorophyll *a* data that was also used to establish the TSI of Little Green Lake. Historical TSI values were calculated from these sample results. Water quality parameters were collected as part of the Self-Help Lake Monitoring program in 1986 – 2001 and 2007. Analysis of the water quality information from these events indicate that Little Green Lake is an eutrophic lake. Eutrophic lakes have the potential for: heavy algal blooms throughout the summer, fish kills, and a fishery typically dominated by rough fish.

Trophic State Index Graph



Monitoring Station: Little Green Lake - Deep Hole, Green Lake County Past Summer (July-August) Trophic State Index (TSI) averages.

Source: WDNR Lake Water Quality Report – Report data can be found at: <u>http://www.dnr.state.wi.us/lakes/CLMN/reportsanddata/index.asp?project=clmn&folder=CLMN</u>

2.5 Aquatic Plant Management History

Lake users have historically reported problems with dense aquatic plant growth on Little Green Lake. The District acquired an aquatic plant harvester in 2005. The District has continued operation of the harvester since then to manage excessive aquatic macrophyte growth. Periodic chemical treatment was also completed for many years. A very active chemical treatment program has been undertaken since 2005 to help reduce the presence of Myriophyllum spicatum (Eurasian watermilfoil - EWM) and Potamogeton crispus (Curly-leaf Pondweed – CLP).

A lake management planning grant project was completed in conjunction with an aquatic plant survey in 1994 by Northern Environmental. This report identified fourteen genera of aquatic macrophytes. Myriophyllum spicatum was reported as an identified species in 1993 (Northern Environmental, 1994). EWM has not officially been verified by WDNR staff on Little Green Lake as indicated on the WDNR web page listing water bodies with positive id's, however, hybrid milfoil was identified in 1993 (WDNR, 2010).

Curly-leaf Pondweed was the second most abundant species identified in 2004 (Northern Environmental, 1994). CLP was not positively identified until 2005 by WDNR staff on Little Green Lake (WDNR, 2010).

Dense aquatic plant growth continues to impair most recreation on Little Green Lake weather it be boating, fishing or swimming in near shore areas. EWM and CLP in particular have been problem exotic species along with native stands of Coontail (Ceratophyllum demersum) and Elodea (Elodea canadensis). As a result, aquatic plant harvesting and chemical control have been used to manage abundant vegetation.

2.6 Goals and Objectives

The main project objective is to complete an updated APM Plan integrating aquatic plant survey data that has been collected by WDNR staff in 2005 thru 2010. This information is then used to quantify and map the abundance and distribution of aquatic plant species. Since there has not been an updated APM Plan written since 1999 (Ramaker and Associates, 1999). Harvesting in conjunction with chemical control have been used as a successful management tool for controlling nuisance aquatic plant growth on Little Green Lake since 2005. APM Plan goals and objectives are a follows:

- \checkmark Achieve and maintain frequency of occurrence's for EWM and CLP < 15% as achieved in 2006 -2008
- ✓ Manage coontail and elodea through harvesting to maintain and improve recreational activities including boating and fishing
- ✓ Continue selective chemical control as needed to reduce prevalence and density of EWM and CLP lake wide
- ✓ Maintain and improve recreational opportunities using selective and/or nuisance chemical control, manual removal, and mechanical harvesting
- ✓ Start and continue a water quality monitoring program to track how proposed and ongoing management actions are affecting lake water quality
- ✓ Educate lake users on invasive species and benefits of native aquatic plant communities
- ✓ Maintain an effective chemical control program in near shore areas for exotic species (EWM and CLP) and nuisance aquatic plant growth as needed
- ✓ Preserve native aquatic plants except in localized areas where they pose a nuisance and inhibit access to open water or prohibit recreation
- ✓ Protect sensitive areas
- ✓ Continue an efficient mechanical control program
- ✓ Prevent the spread of AIS, such as Eurasian watermilfoil and Curly-leaf pondweed
- ✓ Protect and improve fish and wildlife habitat
- ✓ Manage potential sources of nutrients leading to algae blooms
- ✓ Provide limited individual nuisance or access control of aquatic plants
- ✓ Work in partnership with the WDNR to continue remediation efforts on Little Green while simultaneously aiding the WDNR in fulfilling their Mission Statement
- ✓ Continue to improve water quality of Little Green Lake by collecting and maintaining appropriate scientific data to provide evidence of progress
- ✓ To be a model for other lakes by demonstrating positive results through cooperative efforts among governing bodies, concerned citizens, and lake users

June 9. 2011

June 9. 2011

Little Green Lake Aquatic Plant Management Plan – Little Green Lake Protection and Rehabilitation District

3.0 PROJECT METHODS

To accomplish the District's goals, the District needs to make informed decisions regarding APM on the Lake. To make informed decisions, the District proposed to:

- ✓ Collect, analyze, and interpret basic aquatic plant community data while using existing plant data collected by WDNR staff from 2005 2010
- ✓ Recommend practical, scientifically-sound aquatic plant management strategies to help guide future management objectives for Little Green Lake
- ✓ Collect, analyze, and interpret basic water quality parameters to track how proposed and ongoing management activities are affecting lake water quality and make scientifically based management decisions

<u>3.1 Existing Data Review</u>

A variety of background information resources were researched to develop a thorough understanding of the ecology of the Lake. Information sources included:

- ✓ Local and regional geologic, limnologic, hydrologic, and hydrogeologic research
- ✓ Discussions with District members and Citizens
- ✓ Available topographic maps and aerial photographs
- ✓ Data from WDNR files
- ✓ Past Lake Study Reports

These sources were essential to understanding the historic, present, and potential future conditions of the Lake, as well as to ensure that previously completed studies were not unintentionally duplicated. Specific references are listed in Section 7.0 of this report.

3.2 Aquatic Plant Survey and Analysis

The aquatic plant community of the Lake was surveyed during June 6, 2005, July 31 and August 2, 2006, July 5 and 6, 2007, July 2, 2008, June 30, 2009, and June 30, 2010. The survey's were conducted using the point intercept sampling method described by Madsen (1999), as is recommended in the draft guidance on APM in Wisconsin (WDNR, 2006). The point intercept method is readily adapted to "whole-lake" or large plot assessments as compared to the transect method that is best used in evaluating study plots or selected areas to evaluate aquatic macrophyte communities.

To use the point intercept method, a base map was developed with 377 sampling points (i.e., intercept points) established on a 70 meter grid (Figure 3). Latitude and longitude coordinates and sample identifications were assigned to each intercept point on the grid (Appendix B). A global positioning system (GPS) was used by WDNR staff to navigate to intercept points. At each intercept point, plants were observed visually (V is recorded) or collected with a rake on a telescopic pole (P is recorded) or a rake attached to a rope (R is recorded).

All observed plants were identified to the lowest practicable taxonomic level (e.g., typically genus or species) and recorded on field data sheets. Water depth and sediment type was recorded at each intercept point (when detectable) on field data sheets. A (M) was reported for muck, a (S) was recorded for sand, and a (R) was recorded for rock.

At each intercept point, a value of 1-3 was assigned to the species collected based on densities observed on the rake, or rake fullness ratings. 1 being a few plants on the rake head, 2 when the rake head is approximately ½ full, and three being full of aquatic plants with the rake head not visible. If a species was not collected at that point, the space was left blank. For the survey, the data for each sample point was entered into the WDNR "Worksheets" (i.e., a data-processing spreadsheet) to calculate the following statistics:

- ✓ **Taxonomic richness** (the total number of taxa detected)
- ✓ Maximum depth of plant growth
- ✓ Community frequency of occurrence (number of intercept points where aquatic plants were detected divided by the number of intercept points shallower than the maximum depth of plant growth)
- ✓ Mean intercept point taxonomic richness (the average number of taxa per intercept point)
- ✓ Mean intercept point native taxonomic richness (the average number of <u>native</u> taxa per intercept point)
- ✓ Taxonomic frequency of occurrence within vegetated areas (the number of intercept points where a particular taxon (e.g., genus, species, etc.) was detected divided by the total number of intercept points where vegetation was present)
- ✓ **Taxonomic frequency of occurrence at sites within the photic zone** (the number of intercept points where a particular taxon (e.g., genus, species, etc.) was detected divided by the total number of intercept points which are equal to or shallower than the maximum depth of plant growth)
- ✓ Relative taxonomic frequency of occurrence (the number of intercept points where a particular taxon (e.g., genus, species, etc.) was detected divided by the sum of all species' occurrences)
- ✓ Mean density (the sum of the density values for a particular species divided by the number of sampling site)
- ✓ Simpson Diversity Index (SDI) is an indicator of aquatic plant community diversity. SDI is calculated by taking one minus the sum of the relative frequencies squared for each species present. Based upon the index of community diversity, the closer the SDI is to one, the greater the diversity within the population.
- ✓ Floristic Quality Index (FQI) (This method uses a predetermined Coefficient of Conservatism (C), that has been assigned to each native plant species in Wisconsin, based on that species' tolerance for disturbance. Non-native plants are not assigned conservatism coefficients. The aggregate conservatism of all the plants inhabiting a site determines its floristic quality. The mean C value for a given lake is the arithmetic mean of the coefficients of all native vascular plant species occurring on the entire site, without regard to dominance or frequency. The FQI value is the mean C times the square root of the total number of native species. This formula combines the conservatism of the species present with a measure of the species richness of the site. Each plant is assigned a number from 1 to 10. Low nutrient and undisturbed conditions are given a higher number and plants typically found in more nutrient rich and/or disturbed waters are given a lower coefficient of conservatism. Lake quality is quantified by the number of species found, the identity of plants and the coefficient of conservatism. The FQI was developed by Stan Nichols (Wisconsin Geological and Natural History Survey) to help assess lake quality using the aquatic plants that live in a lake.

All of the above statistics can be found in Appendix A and Tables 2 - 10.

June 9. 2011

Little Green Lake Aquatic Plant Management Plan – Little Green Lake Protection and Rehabilitation District

4.0 AQUATIC PLANTS AND WATER QUALITY

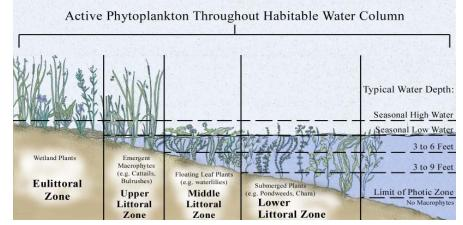
Aquatic plants are vital to the health of a water body. Unfortunately, people too often refer to rooted aquatic plants as "weeds" and ultimately wish to eradicate them. This type of attitude, and the misconceptions it breeds, must be overcome in order to properly manage a lake ecosystem. Rooted aquatic plants (macrophytes) are extremely important for the well being of a lake community and posses many positive attributes. These attributes are what make the littoral zone the most important and productive aquatic habitat in freshwater lakes. Despite their positive role, aquatic macrophytes can become a nuisance when aquatic invasive species (AIS) occupy large portions of a lake and/or excessive growth of AIS or native macrophytes negatively affect recreational activities. When "managing" aquatic plants, it is important to maintain a well-balanced, stable, and diverse aquatic plant community that contains high percentages of desirable native species. To be effective, aquatic plant management in most lakes must maintain a plant community that is:

- ✓ Robust
- ✓ Species rich
- ✓ Diverse
- ✓ Predominantly native

4.1 The Ecological Role of Aquatic Plants

Aquatic plants can be divided into two major groups: microphytes (phytoplankton and epiphytes) composed mostly of single-celled algae, and macrophytes that include macroalgae, flowering vascular plants, and aquatic mosses and ferns. Wide varieties of microphytes co-inhabit all hospitable areas of a lake. Their abundance depends on light, nutrient availability, and other ecological factors. In contrast, macrophytes are predominantly found in distinct habitats located in the littoral (i.e., shallow near shore) zone where light sufficient for photosynthesis can penetrate to the lake bottom. The littoral zone is subdivided into four distinct transitional zones: the eulittoral, upper littoral, middle littoral, and lower littoral (Wetzel, 1983).

Eulittoral Zone:	Includes the area between the highest and lowest seasonal water levels, and often contains many wetland plants.
Upper Littoral Zone:	Dominated by emergent macrophytes and extends from the water edge to water depths between 3 and 6 feet.
Middle Littoral Zone:	Occupies water depths of 3 to 9 feet, extending lakeward from the upper littoral zone. The middle littoral zone is dominated by floating-leaf plants.
Lower Littoral Zone:	Extends to a depth equivalent to the limit of the photic zone, which is defined as percent of surface light intensity.



Aquatic Plant Communities Schematic

Page 10

June 9, 2011

The abundance and distribution of aquatic macrophytes are controlled by light availability, lake trophic status as it relates to nutrients and water chemistry, sediment characteristics, and wind energy. Lake morphology and watershed characteristics relate to these factors independently and in combination (NALMS, 1997).

In many instances aquatic plants serve as indicators of water quality due to the sensitive nature of plants to water quality parameters such as water clarity and nutrient levels. To grow, aquatic plants must have adequate supplies of nutrients. Microphytes and free-floating macrophytes (e.g., duckweed) derive all their nutrients directly from the water. Rooted macrophytes can absorb nutrients from water and/or sediment. Therefore, the growth of phytoplankton and free-floating aquatic plants is regulated by the supply of critical available nutrients in the water column. In contrast, rooted aquatic plants can normally continue to grow in nutrient-poor water if lake sediment contains adequate nutrient concentrations. Nutrients removed by rooted macrophytes from the lake bottom may be returned to the water column when the plants die. Consequently, killing aquatic macrophytes may increase nutrients available for algal growth.

In general, an inverse relationship exists between water clarity and macrophyte growth. That is, water clarity is usually improved with increasing abundance of aquatic macrophytes. Two possible explanations are postulated. The first is that the macrophytes and epiphytes out-compete phytoplankton for available nutrients. Epiphytes derive essentially all of their nutrient needs from the water column. The other explanation is that aquatic macrophytes stabilize bottom sediment and limit water circulation, preventing resuspension of solids and nutrients (NALMS, 1997).

If aquatic macrophyte abundance is reduced, then water clarity may suffer. Water clarity reductions can further reduce the vigor of macrophytes by restricting light penetration, reducing the size of the littoral zone, and further reducing water clarity. Studies have shown that if 30 percent or less of the area of a lake occupied by aquatic plants is controlled, water clarity will generally not be affected. Every lake system can react differently based on active management and site conditions.

Aquatic plants also play a key role in the ecology of a lake system. Aquatic plants provide food and shelter for fish, wildlife and invertebrates. Plants also improve water quality by protecting shorelines and the lake bottom, improving water quality and adding to the aesthetic quality of the lake.

4.2 Aquatic Invasive Plant Species

Invasive species have invaded our backyards, forests, prairies, wetlands, and waters. Invasive species are often transplanted from other regions, even from across the globe. "A species is regarded as invasive if it has been introduced by human action to a location, area, or region where it did not previously occur naturally (i.e., is not native), becomes capable of establishing a breeding population in the new location without further intervention by humans, and spreads widely throughout the new location " (Source: WDNR website, Invasive Species, 2010). Aquatic invasive species (AIS) include plants and animals that affect our lakes, rivers, and wetlands in negative ways. Once in their new environment, AIS often lack natural control mechanisms they may have had in their native ecosystem and may interfere with the native plant and animal interactions in their new "home". Some AIS have aggressive reproductive potential and contribute to ecological declines and problems for water based recreation and local economies. AIS often quickly become a problem in already disturbed lake ecosystems (i.e. one with relatively few native plant species). While native plants provide numerous benefits, AIS can contribute to ecological decline and financial constraints to manage problem infestations.

Eurasian Watermilfoil (Myriophyllum spicatum)

EWM is the most common AIS found in Wisconsin lakes. EWM was first discovered in southeast Wisconsin in the 1960's. During the 1980's, EWM began to spread to other lakes in southern Wisconsin and by 1993 it was common in 39 Wisconsin counties. EWM continues to spread across Wisconsin and is now found in the far northern portion of the state.

Unlike many other plants, EWM does not rely on seed for reproduction. Its seeds germinate poorly under natural conditions. It reproduces vegetatively by fragmentation, allowing it to disperse over long distances. The plant produces



Eurasian watermilfoil Source: WDNR Website

fragments after fruiting once or twice during the summer. These shoots may then be carried downstream by water currents or inadvertently picked up by boaters. EWM is readily dispersed by boats, motors, trailers, bilges, live wells, or bait buckets, and can stay alive for weeks if kept moist (WDNR website, 2010).

Once established in an aquatic community, EWM reproduces from shoot fragments and stolons (runners that creep along the lake bed). As an opportunistic species, EWM is adapted for rapid growth early in spring. Stolons, lower stems, and roots persist over winter and store the carbohydrates that help milfoil claim the water column early in spring, photosynthesize, divide, and form a dense leaf canopy that shades out native aquatic plants. Its ability to spread rapidly by fragmentation and effectively block out sunlight needed for native plant growth often results in monotypic stands. Monotypic stands of EWM provide only a single habitat, and threaten the integrity of aquatic communities in a number of ways; for example, dense stands disrupt predator-prey relationships by fencing out larger fish, and reducing the number of nutrient-rich native plants available for waterfowl (WDNR website, 2010).

Dense stands of EWM also inhibit recreational uses like swimming, boating, and fishing. The visual impact that greets the lake user on milfoil-dominated lakes is the flat yellow-green of matted vegetation, often prompting the perception that the lake is "infested" or "dead". Cycling of nutrients from sediments to the water column by EWM may lead to deteriorating water quality and algae blooms of infested lakes (WDNR website, 2010).

Curly-leaf pondweed (Potamogeton crispus)



Curly-leaf Pondweed Source: WDNR Website

Curly-leaf pondweed (CLP) spreads through burr-like winter buds (turions), which are moved among waterways. These plants can also reproduce by seed, but this plays a relatively small role compared to the vegetative reproduction through turions. New plants form under the ice in winter, making CLP one of the first nuisance aquatic plants to emerge in the spring.

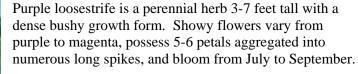
The leaves of CLP are reddish-green, oblong, and about 3 inches long, with distinct wavy edges that are finely toothed. The stem of the plant is flat, reddish-brown and grows from 1 to 3 feet long. The plant usually drops to the lake bottom by early July.

June 9. 2011

CLP becomes invasive in some areas because of its tolerance for low light and low water temperatures. These tolerances allow it to get a head start on and out-compete native plants in the spring. CLP forms surface mats that interfere with aquatic recreation in early-summer, when most aquatic plants are growing, CLP plants are dying off. Plant die-offs may result in a critical loss of dissolved oxygen. Furthermore, the decaying plants can increase nutrients which contribute to algal blooms, as well as create unpleasant stinking messes on beaches (WDNR website, 2010).

Purple Loosestrife (Lythrum salicaria)

Purple Loosestrife



Purple loosestrife was first detected in Wisconsin in the early 1930's, but remained uncommon until the 1970's. It is now widely dispersed in the state, and has been recorded in 70 of Wisconsin's 72 counties. Low densities in most areas of the state suggest that the plant is still in the

pioneering stage of establishment. Areas of heaviest infestation are sections of the Wisconsin River, the extreme southeastern part of the state, and the Wolf and Fox River drainage systems. This plant's optimal habitat

includes marshes, stream margins, alluvial flood plains, sedge meadows, and wet prairies. It is tolerant of moist soil and shallow water sites such as pastures and meadows, although established plants can tolerate drier conditions. Purple loosestrife has also been planted in lawns and gardens, which is often how it has been introduced to many of our wetlands, lakes, and rivers. Purple loosestrife spreads mainly by seed, but it can also spread vegetatively from root or stem segments. A single stalk can produce from 100,000 to 300,000 seeds per year. Seed survival is up to 60-70%, resulting in an extensive seed bank. Mature plants with up to 50 shoots grow over 2 meters high and produce more than two million seeds a year. Germination is restricted to open, wet soils and requires high temperatures, but seeds remain viable in the soil for many years. Even seeds submerged in water can live for approximately 20 months (WDNR website, 2010).

4.3 Other Aquatic Invasive Species

The following AIS are not plants, but are mentioned here because they also can significantly disrupt healthy aquatic ecosystems.

Zebra mussels (Dreissena polymorpha)

Zebra mussels are a tiny (1/8-inch to 2-inch) bottom-dwelling clam native to Europe and Asia. Zebra mussels were introduced into the Great Lakes in 1985 or 1986, and have been spreading throughout them since that time. They were most likely brought to North America as larvae in ballast water of ships that traveled from freshwater Eurasian ports to the Great Lakes. Zebra mussels look like small clams with a yellowish or brownish D-shaped shell, usually with alternating dark- and light-colored stripes. They can be up to two inches long, but most are under an inch. Zebra mussels usually grow in clusters containing numerous individuals. http://www.seagrant.umn.edu/ais/zebramussel



Zebra Mussels Source: WDNR Website

Page 12

Rusty crayfish (Orconectes rusticus)



Rusty Crayfish Source: WDNR Website

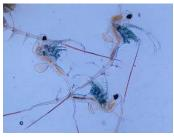
Rusty crayfish have invaded portions of Minnesota, Wisconsin, Ontario, and many other areas. Although native to parts of some Great Lakes states, rusty crayfish have spread to many northern lakes and streams where they cause a variety of ecological problems. Rusty crayfish were probably spread by non-resident anglers who brought them north to use as fishing bait. As rusty crayfish populations increased, they were harvested for the regional bait market and for biological supply companies. Such activities probably helped spread the species further. Invading rusty crayfish frequently displace native crayfish, reduce the amount and kinds of aquatic plants and invertebrates, and reduce some fish populations. Long term and labor intensive trapping

efforts, along with special fishing regulations designed to increase predation on juvenile crayfish has demonstrated control of a "rusty" infestation. The best way to prevent further ecological problems is to prevent or slow their spread into new waters.

http://www.seagrant.umn.edu/exotics/rusty

Spiny Water Flea (Bythotrephes cederstoemi) are predatory

zooplankton (tiny aquatic animals) that have a barbed tail making up most of their body length (one centimeter average). They compete with small fish for food supplies (zooplankton) and small fish cannot swallow the spiny water flea due to the long spiny appendage. More research is being completed to determine the potential impacts of the spiny water flea. More information about this invader can be found at http://dnr.wi.gov/invasives/fact/spiny



Spiny Water Flea Source: WDNR Website

4.4 Aquatic Plant Survey's (2005 – 2010)

The aquatic macrophyte community of the Lake included a minimum of 7 species (9 including visual) in 2005 to a max of 13 species in 2006 and 2008 of floating leaved, emergent, and submerged aquatic vascular plant species. The survey included sampling at 377 intercept points and the observed taxa are summarized in Table 1. The distribution of aquatic plant species during the WDNR surveys are illustrated in Figures 4-9, respectively.

The aquatic plant community present on Little Green Lake from 2005 - 2010 exhibited a relatively low species diversity. The Simpson Diversity Index value of the community was 0.75 in 2005, 0.79 in 2006, 0.79 in 2007, 0.79 in 2008, 0.81 in 2009, and 0.82 in 2010 (Table 2). Aquatic vegetation was detected on an average of 247 intercept points of 377 total sample points from 2005 – 2010 of site shallower than the maximum depth of plants. The photic zone depth ranged from 20 feet in 2006 to 13 feet in 2009 as indicated by the maximum depth that plants were observed at (Table 2). The taxonomic richness of the aquatic plant community was 7 taxa in 2005 (9 including visual), 11 taxa (13 including visual) in 2006 and 2007, 13 taxa in 2008, 12 taxa in 2009, and 11 taxa in 2010 (15 including visual) (Table 2). An average of 1.28 taxa were detected at intercept points in 2005, 1.98 taxa in 2006, 1.29 taxa in 2007, 1.27 taxa in 2008, 1.64 taxa in 2009, and 1.73 taxa in 2010 in areas shallower than the max depth.

The most abundant aquatic plants in 2005 included hybrid watermilfoil, CLP, elodea, and coontail, in 2006 elodea, coontail, EWM, and watermilfoil, in 2007 coontail, elodea, CLP and hybrid milfoil, in 2008 coontail, CLP, EWM, and elodea, in 2009 elodea, coontail, EWM and CLP, and in 2010 elodea, coontail, EWM and CLP.

Page 14

Invasive species, such as Eurasian watermilfoil (*Myriophyllum spicatum*) and curly-leaf pondweed (*Potamogeton crispus*), tend to densely colonize affected lakes and out compete native species. Unfortunately, both invasives were detected in Little Green Lake all five survey years ranging from 2005 to 2010. Additional information about these exotic aquatic plants is available in the educational materials in Appendix H. Additional information is also available from the WDNR website:

http://dnr.wi.gov/invasives/aquatic/

4.4.1 Free-Floating Plants

Free-floating aquatic plant species identified during the WDNR aquatic plant surveys in 2005 - 2010 are listed in Table 1. A brief description about these plants follows.

Lemna minor (Small Duckweed)



Small Duckweed Source: University of Florida Website

Lemna minor (Small Duckweed), is a common free-floating aquatic plant. Duckweed has round oval shaped leaf bodies called fronds. These fronds float individually or in groups on the waters surface. Duckweed reproduces commonly by budding. The plants obtain nutrients from the water by absorbing nutrients through its leaf undersurface and dangling roots. Duckweed is a nutritious food source for a variety of waterfowl. Duckweed can reproduce at tremendous rates sometimes doubling in number in as little of three to five days (Borman, et al., 1997).

Lemna trisulca (Forked Duckweed)

Lemna trisulca (Forked Duckweed), is a common free-floating aquatic plant. Common watermeal is composed of a simple flattened leaf body or frond that is long stalked with three faint nerves and a single root. Forked duckweed is commonly found just beneath the surface of quite waters. It may drift with the wind or current and is not dependent on depth, sediment type or water clarity, however, there must be adequate nutrients in the water to sustain growth. Forked duckweed is a good waterfowl food consumed by a variety of ducks and geese including mallard and scaup. (Borman, et al., 1997).



Forked Duckweed Source: UW Herbarium Website

4.4.2 Floating-Leaf Plants

Floating-leaf aquatic plant species identified during the WDNR aquatic plant surveys in 2005 – 2010 are listed in Table 1. A brief description about these plants follows.

Nuphar variegata (Spatterdock)



Nuphar variegata (Spatterdock) shows a preference for soft sediment and water that is 6 feet or less in depth. Floating leaves emerge in early summer from rhizomes that are actively growing in the soft sediments. Yellow flowers occur throughout the summer. Floating leaves provide cover and shade for fish as well as habitat for invertebrates (Borman, et al., 1997).

Spatterdock Source: UW Herbarium Website

Nymphaea odorata (White water lily) was also visually observed in 2007-2010 during the boat survey.

4.4.3 Submergent Plants

Submergent aquatic plant species identified during the WDNR aquatic plant surveys in 2005 – 2009 are listed in Table 1. A brief description about these plants follows.



Coontail Source: UW Herbarium Website

Ceratophyllum demersum (Coontail)

Coontail (*Ceratophyllum demersum*) is a submergent aquatic plant. Unlike most other submergent aquatic plants, coontail is not rooted and can drift, making it tolerant to higher water levels. Because it does not have roots, it absorbs nutrients dissolved in the lake water. Coontail provides excellent shelter and foraging opportunities for fish and invertebrates, and waterfowl consume its foliage and fruit (Borman, et al., 1997). Coontail is also commonly misidentified and mistaken for *Myriophyllum spicatum* (Eurasian watermilfoil).

Elodea canadensis (Elodea)

Elodea canadensis (Elodea or common waterweed) is an abundant native plant species that is distributed statewide. It prefers soft substrate and water depths to 15 feet (Nichols, 1999). Elodea reproduces by seed and sprigs (USDA, 2002). The stems of elodea offer shelter and grazing to fish, but very dense elodea can interfere with fish movement. Elodea can be considered invasive at times and out-competes other more desirable plants.



Source: UW Herbarium Website

Myrionphyllum spicatum (Eurasian watermilfoil-EWM)



Eurasian watermilfoil Source: UW Herbarium Website

Eurasian watermilfoil (EWM) is a submersed aquatic plant native to Europe, Asia and northern Africa. It was introduced to the United States by early European settlers. Eurasian watermilfoil has proliferated in waterways across North America. Eurasian watermilfoil was first detected in Wisconsin lakes during the 1960's. In the past three decades, this exotic species has significantly expanded its range to about 61 of Wisconsin's 72 counties. The range of Eurasian watermilfoil continues to expand in Wisconsin from 1994 to 2001 (DNR, 2004). Because of its potential for explosive

growth and its incredible ability to regenerate, Eurasian watermilfoil can successfully out-compete most native aquatic plants, especially in disturbed areas.

Eurasian watermilfoil shows no substrate preference, and can grow in water depths greater than 4 meters (Nichols, 1999). Eurasian watermilfoil does not rely on seed for re-production; its seeds germinate poorly under natural conditions. It reproduces vegetatively by fragmentation, allowing it to disperse over long distances. The plant produces fragments after fruiting once or twice during the summer. These shoots may then be carried down or up the Lake by water currents or inadvertently picked up by boaters. EWM is readily dispersed by boats, motors, trailers, bilges, live wells, or bait buckets, and can stay alive for weeks if kept moist. Once established in an aquatic community, milfoil reproduces from shoot fragments and stolons (runners that creep along the substrate).

As an opportunistic species, Eurasian watermilfoil is adapted for rapid growth early in spring. Stolons, lower stems, and roots persist over winter and store the carbohydrates that help milfoil claim the available light from water column early in spring, photosynthesize, divide, and form a dense leaf canopy that shades out native aquatic plants. Its ability to spread rapidly by fragmentation and effectively block out sunlight needed for native plant growth often results in monotypic stands. Monotypic stands of Eurasian watermilfoil provide only a single habitat, and threaten the integrity of aquatic communities in a number of ways. For example, dense stands disrupt predator-prey relationships by fencing out larger fish, and reducing the number of nutrient-rich native plants available for waterfowl (DNR 2002).

Myriophyllum sibiricum (Northern watermilfoil)

Myriophyllum sibiricum (Northern watermilfoil) has light colored stems that emerge from rootstalks and rhizomes. Stems are sparingly branched and fairly erect in water. Leaves are divided like a feather, with 5-12 pairs of thread-like leaflets. Leaves are arranged in whorls. Waterfowl eat the foliage and fruit of northern watermilfoil, while beds of this plant provide cover and foraging opportunities for fish and invertebrates. Northern watermilfoil is usually found growing in soft sediment in fairly clear-water lakes and can grow in depths over 12 feet deep.



Northern watermilfoil Source: UW Herbarium Website

Najas flexilis (Slender Naiad)



Najas flexilis (Slender Naiad) is sometimes called bushy pondweed and has fine branched stems that emerge from a slight rootstalk. Leaves are paired and sometimes smaller leaves are bunched. Slender Naiad can grow in very shallow and very deep waters. Waterfowl, marsh birds, and muskrats consume the stems, leaves, and seeds of naiad. The foliage produces forage and shelter opportunities for fish and invertebrates (Borman, et al., 1997).

Slender Naiad Source: UW Herbarium Website

Potamogeton crispus (Curly-leaf Pondweed -CLP)

Curly-leaf pondweed (*Potamogeton crispus*) is also an exotic plant of eurasian origin that forms surface mats that interfere with aquatic recreation. CLP was the most severe nuisance aquatic plant in the Midwest until Eurasian watermilfoil appeared. CLP grows under the ice, but dies relatively early, releasing nutrients to the water column in summer possibly leading to algal blooms. It provides cover and foraging opportunities to fish and invertebrates. It also provides critical spawning habitat for perch in March and April. The plant usually drops to the lake bottom throughout July. It prefers soft substrate and shallow water depths (Nichols, 1999). CLP reproduces by seed and vegetative buds called turions. Seeds play a relatively small role in reproduction compared to germination of turions. CLP can also out-compete more desirable native plant species.



Curly-leaf pondweed Source: UW Herbarium Website

Stuckenia pectinata (Sago Pondweed)

Stuckenia pectinata (Sago Pondweed) resembles two other pondweeds with needle-like leaves, but sago pondweed is more common. The fruit and tubers of sago pondweed are very important food sources for waterfowl, while leaves and stems provide shelter for small fish and invertebrates (Borman, et al., 1997).

4.4.4 Emergent Plants

No Emergent aquatic plant species were recorded at identified sampling points. *Typha sp.* (Cattail) and *Sparganium eurycarpum* (Common Bur-Reed) were identified during the 2009 and 2010 boat survey's.

4.5 Floristic Quality Index

Floristic quality index (FQI) varies around the state of Wisconsin and ranges from 3.0 to 44.6 with the average FQI of 22.2 (Aquatic Plant Management in Wisconsin - Draft, 2006). FQI is used to help compare lakes around the state and to assess the lake over time. Higher FQI numbers indicate better lake quality. Little Green Lake's FQI ranged from a low in 2005 of 12.47 to a high in 2008 of 17.79 a value below Wisconsin's median of 22.2 (Table 9). This FQI value suggests that the Lake has below average water quality.



Sago Pondweed Source: UW Herbarium Website

June 9. 2011

4.6 Water Quality

Water quality parameters, specifically secchi depth readings, chlorophyll *a* levels, and phosphorus levels help determine the health of a lake and are easy parameter s to test for. During each season of the year water quality is very dynamic and varies greatly over time.

Trophic class	Total phosphorus µg/l	Chlorophyll a µg/l	Secchi Disc feet
Oligotrophic	3	2	12
	10	5	8
Mesotrophic	18	8	6
	27	10	6
Eutrophic	30	11	5
	50	15	4

4.6.1 Temperature

Water temperature profoundly affects lake characteristics. Temperature influences water circulation patterns, solubility of various compounds, chemical reaction rates, and species and distribution of aquatic plants and animals. The temperature regimens of a lake are controlled by climatic and wind conditions, lake basin morphology, surrounding topography and vegetation, water inflows and outflows, and water chemistry.

Trankia alassification of Missouris Jalas haved on oblassic II

Most deeper lakes in Wisconsin thermally stratify. In such lakes, temperature-induced density changes cause a lake to develop three distinct temperature zones. During summer, these zones include the epilimnion (warm surface layer), metalimnion (transitional layer), and the hypolimnion (cold bottom layer). Little mixing occurs between these layers while the lake is stratified. Since the hypolimnion is not exposed at the lake surface, it does not exchange gases with the atmosphere. In eutrophic lakes, decomposing organic debris in the hypolimnion can deplete oxygen, leading to an anoxic hypolimnion. Anoxic water is not habitable for most aquatic life and encourages dissolution of phosphorus from bottom sediment (Shaw, et al., 1994).

In most lakes, thermal stratification breaks down each fall as the atmosphere cools, allowing deeper water formerly trapped in the hypolimnion to mix with surface layers. During winter, many lakes once again stratify. Since water reaches its maximum density at 4° Centigrade (a temperature slightly above the freezing point of water), warmer water is found at depth, while cooler, near-freezing water is found directly below the ice. This inverse temperature stratification is easily disrupted, and lakes usually mix during spring. Mixing can bring large amounts of nutrients to the surface of a lake, enhancing productivity. Lakes that stratify and undergo two periods of mixing are termed "dimictic."

4.6.2 Oxygen

Oxygen solubility varies with temperature, water purity, and atmospheric pressure. More oxygen can dissolve into pure cold water at low elevations. Increasing water temperature, salinity, and elevation decrease oxygen saturation potential. Dissolved oxygen is also affected by biological productivity. Aquatic plants produce oxygen, but plant and animal decomposition and respiration use oxygen. When respiration and decomposition use more oxygen than can be replenished by exchange with the atmosphere and plant oxygen production, oxygen levels decrease. Oxygen can be exhausted in some cases, especially when water cannot freely mix and exchange gases with the atmosphere. Fish kills can occur during winter because ice does not allow air to water oxygen transfer while ice and snow limit light penetration, hindering photosynthetic oxygen production. Although less common, excessive aquatic plant growth and subsequent decomposition of dead organic matter can also cause excessively low dissolved oxygen concentrations. In some lakes, abundant aquatic plant growth can cause dissolved oxygen concentrations to rise above saturation values. Supersaturated oxygen concentrations can also be detrimental to aquatic organisms.

June 9, 2011

19

Little Green Lake Aquatic Plant Management Plan – Little Green Lake Protection and Rehabilitation District

Water should contain at least 5 milligrams per liter (mg/l) oxygen to support a healthy warm-water fishery. To support trout, at least 7 mg/l oxygen should be present. Even though fish can tolerate lower oxygen concentrations for variable periods, low oxygen levels stress the fish, and often promote the success of less desirable species, such as carp and bullheads.

Little Green Lake receives significant quantities of groundwater seepage. Under many conditions, groundwater contains very little oxygen. When the water is exposed to the atmosphere, however, oxygen concentrations increase to near saturation. The deepest sections of Little Green Lake thermally stratify and therefore cannot contact the atmosphere. Decaying organic material consumes oxygen in this deeper water; consequently, little oxygen is found in the deepest portions of the Lake.

4.6.3 Nutrients

Nitrogen and phosphorus are macronutrients essential to plant growth. While plants require many compounds to live, most are readily available in sufficient quantities to allow growth. Nitrogen and phosphorus are typically not as available, and the concentrations of one or the other usually limit aquatic plant growth. Consequently, knowing the concentration of these compounds in lake water can help us understand current and potential plant growth limitation factors.

4.6.3.1 Phosphorus

In 80 percent of Wisconsin lakes, phosphorus is the key nutrient controlling excessive aquatic plant and algae growth (Shaw, et al., 1994). Lake water phosphorus concentrations are usually measured as soluble reactive phosphorus and total phosphorus. Soluble reactive phosphorous is readily available to plants. Consequently, its concentration can vary widely over short periods. A potentially better measure of lake water phosphorus level is total phosphorus, which measures dissolved phosphorus as well as phosphorus in plants and animal fragments suspended in lake water.

Phosphorus is very reactive in the environment, being absorbed by plants and attaching itself tightly to sediments. Consequently, sediments carried by surface water are typically the largest external source of phosphorus to lakes. Phosphorus does not readily dissolve in lake water, forming insoluble precipitate with iron, calcium, and aluminum. Consequently, most fully oxygenated lakes have a net flux of phosphorus to the lake bottom. However, if lake water lacks oxygen, iron precipitates become unstable and release phosphorus to the

Total phosphorus concentrations for Wisconsin's natural lakes and impoundments. (Adapted from Lillie and Mason, 1983.)

overlying water. The hypolimnia in eutrophic lakes are often devoid of oxygen during summer, increasing the concentration of phosphorus available to plant growth. Lakes with total phosphorous levels below $2 \mu g/l$ will generally not have nuisance algae blooms (Shaw, et al., 1994).

hosphorus	Total P (µg/l)	Water Quality Index
		Very poor
	150 -	all chains with the
	140 -	
	130 -	
	120	
	110	
	100	Poor
	90 -	
	80 -	
Average for	70 -	
impoundments	60-	
	50-	
	40 -	Fair
Average for	30-	
natural lakes	20-	Good
narorar raicos	10-	Very good
	01	Excellent

4.6.3.2 Nitrogen

Nitrogen is another nutrient limiting the growth of aquatic plants, usually second in importance to phosphorus. Nitrogen limits the growth of plants in a few Wisconsin lakes. Nitrogen can be found in lakes in many forms including nitrate (NO_3^-) , nitrite (NO_2^-) , and ammonium (NH_4^+) . These inorganic forms of nitrogen can be readily used by aquatic plants and algae. Nitrite is usually present in only trace quantities and is readily transformed to nitrate in oxygenated water. Nitrogen can enter a lake via precipitation (which can have concentrations of nitrogen as high as 0.5 mg/l), breakdown of organic compounds (forming ammonia), and human-induced sources of nitrogen such as fertilizers, sewage effluent, and animal waste.

Even though nitrogen demand in vegetated terrestrial soils is high during active growing periods, nitrogen can move through soil and reach ground water if:

- ✓ Vegetation is not actively growing
- ✓ Nitrogen supply exceeds vegetative demand
- ✓ Nitrogen is injected directly to subsurface sediment (e.g., septic system drainfields)

Once nitrate "leaches" to the ground-water table, nitrate migrates freely with groundwater moving towards discharge points such as surface waters, wetlands, and drinking water wells.

Kjeldahl nitrogen includes nitrogen contained in suspended organic matter and ammonium. Total nitrogen is calculated by adding nitrate and nitrite to kjeldahl nitrogen. Inorganic nitrogen is the sum of nitrate, nitrite, and ammonia. If spring inorganic nitrogen levels are below 0.3 mg/l, summer algae blooms are less likely (Shaw, et al., 1994). The average organic concentration in a study of 61 southeastern Wisconsin lakes was 0.94 mg/l while the average total nitrogen concentration for these lakes was 1.43 mg/l (Lillie and Mason, 1983).

4.6.3.3 Nitrogen/Phosphorous Ratio

When the ratio of total nitrogen to total phosphorus is greater than 15 to 1, plant and algal growth in a lake is controlled by the amount of phosphorus available and is considered "phosphorus-limited." When the ratio is below 10 to 1, nitrogen is the limiting nutrient for plant and algae growth; values between 10 to 1 and 15 to 1 are considered transitional (Shaw, et al., 1994). Most Wisconsin lakes are phosphorus-limited.

Available total nitrogen to total phosphorus ratios on Little Green Lake indicate that the lake is phosphorus limited using historic water chemistry data collected and recorded for Citizen Lake Monitoring (WDNR, 2010). As such, ample nitrogen is present to fuel growth of aquatic plants, and additional phosphorus loading will fuel additional aquatic plant growth and potential algae blooms.

4.6.4 Chlorophyll a

Chlorophyll *a* concentrations correspond to the abundance of algae in lake water. Chlorophyll *a* concentrations respond to seasonal light changes, lake water nutrient content and transparency, aquatic macrophyte growth, temperature, and zooplankton abundance. High chlorophyll *a* concentrations relate to algal blooms. Algal blooms can occur when events liberate nutrients into the lake system or otherwise upset nutrient equilibrium. Examples of events that could cause an algal bloom are:

- ✓ Severe thunderstorms washing nutrient-laden water or sediment into a lake
- ✓ Decrease in zooplankton abundance
- ✓ Significant manipulation of the macrophyte community

If significant amounts of aquatic macrophytes are destroyed and are not removed from the water, the demand for limiting nutrients is decreased and nutrients are returned to the water from decomposing aquatic plants. This chain of events can cause algal blooms.

Blue-green algae levels were measured by the WDNR in 2008. A water sample was collected on Little Green indicating high concentrations of blue-green algae. When blue-green algae are growing, they sometimes produce toxins and store them within the algal cell. Algal toxins are naturally produced chemical compounds that are sometimes found within the cells of certain species of blue-green algae. If a cell is broken open, the toxins may be released. Additional information about blue-green algae is available in Appendix C.

4.6.5 Alkalinity and pH

Lake water alkalinity is largely attributable to bicarbonate and carbonate that are typically released from dissolution of calcite and dolomite. Dissolution of calcite and dolomite also releases calcium and magnesium, producing hard water. Median alkalinity concentration in 61 southeastern Wisconsin lakes is 160 mg/l. Alkalinity buffers the effects of acidic rainfall by neutralizing low pH rainfall.

Lakes with abundant plant growth and high alkalinity water often have marl deposits. Marl is composed primarily of calcium carbonate but also includes phosphorus. Plant growth fosters marl formation by removing carbon dioxide from the water which subsequently increases pH and converts most alkalinity to carbonate. Marl in often visible on the leaves of certain aquatic macrophytes. Marl formations also contribute to phosphorus precipitating out of the water column and subsequently reducing algae

growth.

pH is an exponential index of hydrogen ion concentration used to measure acidity. pH is represented on a logarithmic scale from 1 to 14, 7 being neutral. Readings above 7 have less hydrogen ions and are basic (alkaline); readings below 7 have more hydrogen ions and are considered acidic.

Water clarity index.	
Water clarity	Secchi depth (ft.)
Very poor	3
Poor	5
Fair	7
Good	10
Very good	20
Excellent	32

4.6.6 Transparency

Transparency is a function of water color and turbidity and is usually measured with a secchi disk. A secchi disk is an 8-inch circular plate with alternating black and white quadrants fixed to a length of graduated cord. During the middle of the day, the disk is lowered on the shaded side of the boat until an observer can no longer see the secchi disk. The depth is noted, the disk is then raised until it just again is visible, and the depth again is noted. The two measurements are averaged to give a reading. The deeper the secchi disk reading, the clearer the water. High concentrations of algae or suspended sediment usually account for shallow secchi disk readings. In some instances, colored water can also account for low secchi readings.

Weekly secchi depth readings collected over a number of years during open water periods would provide an excellent, low-cost method to evaluate changes in lake clarity that may relate to other changes in the Lakes' conditions.

5.0 CONCLUSIONS AND POSSIBLE MANAGEMENT OPTIONS

5.1 Conclusions

Little Green Lake has historically been perceived as a lake with fair water quality and abundant aquatic macrophytes. Water quality data collected over the years indicate a eutrophic lake system and some parameters sometimes borderline on hypereutrophic (WDNR, 2010). Nutrients from both within the lake land uses within the watershed are likely contributing nutrients to the lake which can enhance aquatic plant and algal growth. Little Green Lake is similar to many Wisconsin "shallow water" lake ecosystems. Aquatic macrophytes compete with algae for available nutrients. If too many macrophytes are removed, algae can become the dominant form of plant growth. Carp can excaserbate the problem.

A report published and prepared in 1999 by Ramaker and Associates was written to quantify the sources of the various nutrient inputs into Little Green Lake. This information was used to determine high nutrient-loading areas and to select management techniques that are the most cost-effective and best designed to address these problem areas. The phosphorus budget was used to determine the significance of internal and external loading in Little Green Lake. The budget showed that internal recycling contributes the majority of the phosphorus to the lake. The best-fit model estimated that 69% of the load was coming from internal recycling (Ramaker, 1999). The best-fit model also showed that approximately 25% of the load was coming from land use, 5% from precipitation, and 1% from septic tanks (Ramaker, 1999). These conclusions led to the installation of a destratification system to prevent or greatly reduce the longevity of stratification leading to anoxia in the bottom waters resulting in phosphorus being released from the sediments.

A report published by Paul Garrison – WDNR (LakeLine, 2009) on Destratifying of Moderately Shallow Lakes concludes that Little Green's increased mixing of phosphorus (P) rich anoxic waters resulted in a shift in phytoplankton communities from cyanobacteria to diatoms and improved water clarity on Little Green. However, with decreased amounts of phosphorus being released for deep water areas other sources of internal loading may be compensating for the lack of reduction P values (LakeLine, 2009).

One potential source of P may be a result of anoxic conditions forming in dense aquatic plant beds. Large amounts of P can be released from sediments in plant beds. Because of high photosynthetic activity in these beds the pH is elevated to levels above 9.0 which can result in the release of P from bottom sediments (Lakeline, 2009). Once P is released storm events may cause P to be resuspended in the water column creating a source of nutrients of algal blooms.

The conclusion of the report states that the destratification system was successful in reducing the release of phosphorus form the deep water sediments. It was achieved by injecting air bubbles into the water column, which resulted in the resistance of the water column to mixing (Lakeline, 2009).

Little Green Lake is a popular sport fishing lake especially in the winter. Recreational activities are extremely limited due to excessive aquatic plant growth in many near shore areas. Open water recreation occurs in areas that do not support aquatic plant growth mostly in areas greater than 15 feet. An aquatic plant harvester helps manage dense aquatic plant growth for boat navigation and provides lanes for game fish.

During the WDNR aquatic plant surveys from 2005 – 2010, 7 aquatic plant species (9 including visuals) were found in 2005, 11 species (13 including visuals) in 2006, 11 species in 2007, 13 species in 2008, 12 species in 2009, and 15 species in 2010 are an indicator of a low to moderately diverse aquatic plant community. EWM and CLP, two aquatic invasive species were identified. The most abundant aquatic plants in 2005 included hybrid watermilfoil, CLP, elodea, and coontail, in 2006 elodea, coontail, EWM, and watermilfoil, in 2007 coontail, elodea, CLP and hybrid milfoil, in 2008 coontail, CLP, EWM, and elodea, in 2009 elodea, coontail, EWM and CLP, and in 2010 elodea, coontail, EWM and CLP.

As confirmed in Table 10, the frequency of occurrence of Milfoil spp. and CLP have decreased since 2005 with a relative resurgence in 2009 and 2010 with historic lows in 2006 and 2007. Conversely, coontail and elodea have increased during this same time period. Intense and widespread chemical control programs targeting EWM and CLP were done from 2005 – 2008. The chemical control permit in 2009 was reduced to half the requested acreage resulting in a potential rebound in frequency of EWM and CLP. Again in 2010 the chemical control permit was limited in acreage. As the data shows, an aggressive chemical control program helped promote the native species coontail and elodea while reducing the frequency of milfoil and CLP.

Dense growth of Curly-leaf Pondweed, Eurasian watermilfoil, Elodea and Coontail cause navigation problems for boats throughout the summer as well as property owners trying to access the lake for swimming, boating and fishing. Dense aquatic plant growth makes it extremely difficult for lake users to access many parts of the lake and also may contribute to stunted fish populations.

5.2 Possible Management Options

Many areas of Little Green Lake exhibit aquatic plant growth that interferes with recreational activities. Dense aquatic plants tangle boat props and riparian landowners report problems getting their boats from their piers to open water areas. As a result, the District has operated an aquatic plant harvesting program along with a chemical control program. Historically, the harvesting activities were often largely un-





Page 24

June 9, 2011

regulated statewide. The WDNR promulgated NR 109, Wis. Adm. Code requiring development of APM Plans in order to obtain a multi-year aquatic plant management permit for harvesting activities. The NR 109 program is intended to allow management for nuisance conditions but protect aquatic plant communities from improper management.

NR 109 requires that an applicant review all available aquatic plant management techniques before selecting a management strategy. Existing physical, biological, and chemical management techniques and current available research were reviewed in detail. A comprehensive comparision of APM techniques, including descriptions about the technology, benefits, drawbacks, and costs are included in Appendix D. Based on these comparisons and the specific aquatic plant problems on Little Green Lake, the following potential management strategies were considered.

5.2.1 Manual Removal

Hand raking or hand pulling can be completed to remove aquatic plants from the water. Benefits include low costs, and the drawbacks are the labor intensive nature of this option. Manual removal by individual landowners can be completed to a maximum width of 30 feet to provide pier, boat, or swimming raft access. A permit is not required for hand pulling or raking if the maximum width cleared does not exceed 30 feet. Manual removal exceeding 30 feet in width requires a permit from the WDNR for native aquatic macrophytes. Removal exceeding 30 feet in width is allowed without a permit for exotic species such as EWM and CLP.

5.2.2 Mechanical Harvesting

Aquatic plant harvesting allows easy treatment of large areas of nuisance aquatic plant stands. Advantages of this technology include immediate results, removal of plant material and nutrients, and the flexibility to move to problem areas and at multiple times of the year "as needed". Disadvantages of this method include the limited depth of operation in shallow areas, high initial equipment costs, disposal site requirements, and a need for trained staff to operate the harvester.

The District currently operates one aquatic plant harvester and a shore conveyer.

5.2.3 Aquatic Herbicide Treatment

Use of aquatic herbicides was considered as a potential management option. Chemical treatments are discussed at length in Appendix D. Chemical treatment of aquatic plants offers more control in confined areas (e.g. around docks) than harvesters can. The systemic herbicide containing an active ingredient of 2,4-Dichlorophenoxy acetic acid (2,4 D) has demonstrated EWM control and selectivity for protection of native plant species. 2, 4-D results can be seen in 10 to 14 days. A suitable herbicide applied at a suitable dose by an experienced licensed pesticide applicator can target exotic plant species but leave native species relatively unaffected. Navigate[®], a granular 2,4-D product, has demonstrated watermilfoil control while not affecting white water lilies, yellow water lilies, or other high value aquatic plant species found in Little Green Lake. Disadvantages include: 2,4-D lasts only a short time in water and may potentially be detected in sediments after application.

Endothall is a contact herbicide, attacking a wide range of plants at the point of contact. The chemical is not readily transferred to other plant tissue, therefore regrowth can be expected and repeated treatments may be needed. It is sold in liquid and granular forms under the trade names of Aquathol K[®], Aquathol [®], or Hydrothol[®]. Hydrothol is also an algaecide. Most endothall products break down easily and do not remain in the aquatic environment. Endothall products can result in plant reductions for a few weeks to several months. Multi-season effectiveness is not typical. A permit is required for use of this herbicide After the application, water use restrictions may be necessary as well.

Diquat is a fast-acting contact herbicide effective on a broad spectrum of aquatic plants. It is sold under the trade name of Reward[®]. Diluted forms of this product are also sold as private label products. Since Diquat binds to sediments readily, its effectiveness is reduced by turbid water. Multi-season effectiveness is not typical. A permit is required for use of this herbicide.

5.2.4 Drawdown

Little Green Lake's water level is maintained by a dam located on the east side of the Lake. The intake structure allows the water level to be lowered (one should consult dam engineering documents for an approximate elevation). By lowering the lake level, parts of the lake bed could be exposed and subject to freezing conditions during a winter drawdown. Advantages of drawdowns include the relative inexpense of the proposed action. Drawdowns have the capability to significantly impact populations of aquatic plants, including EWM. Disadvantages include: adverse effects on other aquatic plants; the controversy associated with shoreline landowners if the drawdown and a dry spring result in low water levels once summer returns; complex coordination effort with multiple regulatory agencies; and possible negative affects on fish populations. A drawdown may be largely successful if there is a cold winter with relatively little snow cover. Mild winters and increased snow limit their effectiveness.

A "Water Level Manipulation Study – Little Green Lake" (Montgomery and Associates, 2006) analyzed the various drawdown scenarios for Little Green and analyzed the environmental and social impacts of various drawdown levels. Through evaluation of the dam structure and modeling on the feasibility of a drawdown of 1,2,3,4, and 5 feet, it was determined that the dame structure could reliably drawdown the lake between 2.5 and 3.0 feet from the normal level resulting in 40 – 60 acres of desiccated sediments (Montgomery, 2006). In order to achieve a drawdown greater than 3 feet, a pump would need to be used to draw the lake down resulting in an additional 0.10 to 0.15 feet under normal conditions (Montgomery, 2006).

On major concern of the study was the potential change in the aquatic plant community in some of the shallow bay areas in respect to the decrease in densities of EWM and the increase of waterweed and coontail (Montgomery, 2006). This shift to a native species community dominance is a positive and desirable condition but a drawdown of greater than 2 feet may eliminate all of the plants in these shallow bays and during recovery, exotic species such as EWM and curly-leaf pondweed may have a chance to out-compete the native species resulting in a backward shift to the exotic species dominance (Montgomery, 2006). During a drawdown exposed mudflats will provide the opportunity for invasive and exotic species such as reed canary grass, cattail, and purple loosestrife to germinate and become established as well (Montgomery, 2006).

Social and economic impacts of a summer drawdown would be numerous and increasingly affected by drawdowns greater than 2 feet in depth (Montgomery, 2006). A drawdown of 3 feet would take approximately 45 days to achieve (if all stop logs are removed at the same time) and take the lake 6 to 8 months to recover to "normal" pool elevation (Montgomery, 2006).

A summer drawdown has the capability to emulate natural wet-dry cycles of flooding and drought that stimulate regrowth. Water manipulation has been a management strategy used to alter aquatic plant community density's while also compacting shallow flocculent sediments. Compacting shallow flocculent sediments increases water column depth by exposing and compacting submergent vegetation and bottom sediments by allowing the oxidation of organic materials.

This plan was presented at the annual Lake District meeting and was not well received at that time. Many concerns were raised by not only riparian property owners but also business owners that rely on a percentage of business generated by boat access to near-shore or beach areas during the summer recreational boating season.

This study along with a demonstrated "success story" of a shallow groundwater seepage lake, and not an impoundment, would help support the viability of this type of management option to help restore and or improve emergent aquatic plant populations.

June 9. 2011

Little Green Lake Aquatic Plant Management Plan – Little Green Lake Protection and Rehabilitation District

6.0 RECOMMENDED ACTION PLAN

Consistent with the goals of the APM Plan, and the feasible aquatic plant management alternatives discussed in Section 5.2, the **District should implement comprehensive aquatic plant management plan that integrates aquatic plant management techniques for nuisance growth and AIS control on Little Green**. These techniques and other important components of the comprehensive APM Plan are discussed in the following sections. The District should periodically update this APM Plan to reflect current aquatic plant problems, and the most recent acceptable APM methods. Information is available from the WDNR website: <u>http://dnr.wi.gov/lakes/plants/</u>.

Little Green Lake has approximately 232 acres of total lake area <12' in depth. Maximum depth of aquatic plants found during the 2005 to 2009 aquatic plant surveys ranged from 13 to 20 feet. In keeping with recommendations of only controlling no more than 50% of the lake occupied by aquatic plants (not adversely affecting water clarity, (NALMS, 1997)) generally speaking active management can occur on 70 to 80 acres (30 - 35% of the lake controlled) in any given year and never exceed 115 acres in any given year.

6.1 Manual Removal

Individual property owners may manually remove nuisance aquatic plants in the lake offshore from their property. **Manual removal can be completed to a maximum width of 30 feet to provide pier or swimming raft access.** A permit is not required for hand pulling or raking if the maximum width cleared does not exceed 30 feet. Manual removal of native aquatic plant species exceeding 30 feet in width requires a permit from the WDNR. Removal exceeding 30 feet in width is permitted without a permit for exotic species such as EWM and CLP making sure not to disturb native species that may be present. However, requests to exceed 30 foot removal width should be brought to the District's attention and alternative management could be considered (e.g. harvesting and/or chemical treatment).

6.2 Mechanical Harvesting

The District should continue mechanical harvesting for navigation purposes using District-owned harvesting equipment. The WDNR reguates mechanical harvesting under Chapter NR109 of the Wisconsin Administrative Code (NR 109 Wis. Adm. Code). The District must comply with the conditions of a WDNRissued harvesting permit. A copy of NR 109 Wisconsin Adm. Code is included in Appendix E. Harvesting is allowed to provide nuisance relief for navigation subject to the following restrictions.



Little Green Lake, Markesan Wisconsin

<u>Depth</u>

The harvester operator shall not operate the harvester in less than 3 feet of water depth to prevent disruption of the bottom sediments, turbidity, and/or damage to the cutting head. If any sediment is encountered, the cutter head will be raised immediately. Harvesters will cut approved harvesting areas at half the water column depth. Full cutter depth (5 feet) is only operated at water depths of 6 feet or greater.

June 9, 2011

<u>Areas</u>

Aquatic plant harvesting should be completed on Little Green for navigation purposes only within the permitted area illustrated on Figure 10. Harvester operators shall target nuisance areas of dense submergent aquatic plant growth that interferes with boat traffic or other recreation activities within these areas. The operator shall not harvest emergent (e.g. cattails) or floating leaved plants (e.g. water lilies). Harvesting operations as shown in Figure 10 only impact ~8% or 18 acres <12' in depth. Harvesting as a whole only impacts ~4% of the entire lake area. The area illustrated is between 3 and 12 feet of water depth minus areas where floating leaved vegetation is present or shoreline areas that are not developed.

A full discussion about harvesting is included in Appendix D.

The nuisance aquatic plants within the mapped area are only harvested for pier access, swimming areas, and boat navigation lanes. Furthermore, the harvester is not operated in less than 3 feet of water depth. Harvesting may occur at half the water column depth and aquatic plants growing to 12 feet are only cut to the 5 foot harvester cutter head depth. Some areas of harvesting may have 12 feet of vertical plant growth and only require a few cuttings to a depth of 5 feet to provide safe boating. Floaters are removed from all approved aquatic plant harvesting areas such as the multi-use channels and open water areas. Floaters along shorelines are also removed, however the cutter head is not operated lower than the minimum depths established above. Residents not wanting an access channel should request "No Cut" in front of their property.

Operators

Prior to each harvesting season, each operator will be required to review the APM Plan and conditions of the harvesting permit. Harvester operators will be trained to know the limitations of harvesting (areas and depths). The approved harvesting area map (Figure 10), a copy of the DNR harvesting permit, and the harvesting restrictions listed above will be included in a harvester guidance binder on the aquatic plant harvester. Harvesting operators report to the District commissioners who identify proposed harvesting routes based on plant density and navigation need.

<u>Timing</u>

Timing of aquatic plant harvesting is a useful tool in selective management and therefore is considered an important component of the APM Program activities. Aquatic plant harvesting activities should normally begin after Memorial Day. This date is protective of April and May fish spawning seasons.

Early June harvesting in approved areas targets areas with higher densities of curly-leaf pondweed. By harvesting curly-leaf pondweed before their turions are dropped in late June early July, the spread of this exotic may be reduced. After the turions have dropped, intensity will typically increase into late summer when EWM, coontail, and elodea become significant nuisance species.

Record Keeping

The District should maintain detailed records including harvesting dates, harvesting areas, types, and amounts of aquatic plants harvested. A sample record keeping form is included in Appendix F.

Additional specific information about the Little Green Lake harvesting program (completed WDNR harvesting worksheet) is included in Appendix F.

6.3 Selective Herbicide Treatment

The District will continue using approved aquatic herbicide's to treat dense areas of EWM and/or CLP in near shore areas by individual properties (e.g. by individual piers) where the harvestor can not operate. Treatments is also occur in other areas of Little Green where EWM and CLP are found to reduce the prevalence of both EWM and CLP in a effort to restore a more diverse native aquatic plant community while ulimately controling the spread of these two AIS. This activity could be completed by the District or individual landowners (WDNR permit is required). Aquatic herbicide treatments have changed greatly over the past couple of years on selectivity and have also demonstrated safety to other aquatic plants while providing safety to both other plants and animals. Early spring treatments (before water reaches 60° F) for CLP and EWM in nearshore areas around piers using endothall (Aquathol) for CLP and 2,4-D (Weedar, Navigate) for EWM are an effective alternative. A typical control measure for EWM is described below. A similar management plan would be followed for CLP control.



Little Green Lake, Markesan Wisconsin

A granular 2,4 D product sold under the trade name Navigate[®] or a liquid 2,4-D product sold under the trade name Weedar 64[®] are herbicides that have been used to selectively reduce populations of EWM. Navigate[®] and Weedar 64[®] have demonstrated EWM control while not affecting white water lilies, yellow water lilies, or other high value aquatic plant species based on application rate and timing in which the treatment takes place. A typical treatment scenario follows.

In early to mid-May a EWM Assessment should be completed to map proposed treatment areas. The

assessment along with a permit for chemical application should be submitted to the WDNR Water Resource Specialist for Green Lake County. Once an approved permit is awarded, a chemical treatment using a selective systemic aquatic herbicide like Navigate[®] or Weedar 64[®] could be applied by a licensed applicator.

The treatment using Navigate[®] or Weedar 64[®] targeting EWM should occur once water temperatures reach 50°F. In some instances one treatment may only be required, however, a potential follow up "spot treatment" may also be needed. All NR 107 public notice and water use restriction posting requirements would need to be followed. A public notice would also be published in the largest circulating newspaper for Little Green Lake if the proposed treatment area exceeds 10 acres in size or over 10% of the total littoral area is proposed to be treated. A public hearing may be requested if more than five or more individuals, organizations, or special units of government request a meeting to be held.

A yellow sign describing the treatment should be posted by the dock or shoreline of any property being treated. A swimming and water use restriction for 24 hours would follow the application. Also, the water should not be used to irrigate fruit or vegetable plants until an approved assay analyzing for 2,4-D is completed and residual levels have dropped below 70 parts per billion (ppb).

Selective chemical control of EWM and CLP will continue to help restore more desirable native plant communities while also controlling the spread of these two AIS. A pre-treatment survey should be completed before each treatment season to help target areas of EWM and CLP. Treatment areas change on a yearly basis based upon specific lake conditions, treatment success and to a greater extent weather. For this reason a specific site figure is not included showing treatment areas. A site specific map would be created based upon a pre-treatment survey and known site conditions. Areas of Little Green <12' in depth would be targeted.

June 9. 2011

Page 29

Completing a pre-treatment survey insures that areas of greatest concern are targeted by avoiding areas that do no warrant treatment. Management areas should be limited in size to ensure a well balanced aquatic plant community and never exceed 30% of the total littoral area or approximately 70 acres (232 littoral acres) of TOTAL active management. AIS chemical control areas and acres will depend on population levels of EWM and CLP from year to year and should be completed before water reaches 60° F. Small summer spot treatments for EWM would also be possible based on population levels and conditions. A post-treatment survey should also be completed by the District to document treatment success. Frequency of occurrence's for EWM and CLP < 15% are able to be achieved as indicated in 2006 – 2008 after several years of intense management (Table 10).

Chemical treatment using contact herbicides is allowed in high use areas where a harvester cannot navigate such as near shore in and around piers, boat lifts and swimming rafts. A typical chemical treatment using contact herbicides would include a mixture of diquat, endothall, and algaecide sold under the typical trade names Reward[®], Aquathol K[®] and Cutrine[®]. This type of treatment is not plant specific and would affect all species within a given treatment area. A qualified licensed aquatic herbicide applicator will need to complete these treatments. Individual riparian landowners can contract for chemical aquatic plant control.

6.4 Native Vegetation

Native plants are an important natural biological AIS control measure. A healthy native plant population can inhibit or slow an invasion of EWM and CLP by competing for space and nutrients, although in some lakes, even healthy native plant populations may eventually become infested with EWM and CLP. A diverse aquatic plant community also limits monotypic stands of native aquatic plants that sometimes demonstrate invasive characteristics. Damaging or stressing native plant communities may increase the potential for a severe AIS infestation and promote bigger and more dense areas of EWM and CLP infestation.

Chemical treatment using contact herbicides is allowed in high use areas where a harvester cannot navigate such as near shore in and around piers, boat lifts and swimming rafts. A typical chemical treatment using contact herbicides would include a mixture of diquat, endothall, and algaecide sold under the typical trade names Reward[®], Aquathol K[®] and Cutrine[®]. This type of treatment is not plant specific and would affect all species within a given treatment area. A qualified licensed aquatic herbicide applicator will need to complete these treatments. Individual riparian landowners can contract for chemical aquatic plant control.

Broad spectrum herbicide treatments would only be done in areas following a pre-treatment survey and permit request to help pier access, swimming areas, and boat navigation lanes for riparian property owners to access the lake. Currently, areas of greatest concern would target dense stands of Coontail and Elodea. Management areas for native vegetation should be limited to 5-7 acres of chemical control for nuisance relief around docks where water depths are too shallow for mechanical control and mechanical control areas and acres should be limited as indicated in the WDNR mechanical harvesting permit.

6.5 Milfoil Weevils

The use of aquatic weevils (*Euhrychiopsis lecontei*) is a biological control option that has shown effective EWM control in some Wisconsin lakes. The aquatic weevil is native to Wisconsin and normally is present in healthy stands of northern watermilfoil. The weevils however, prefer to feed on EWM plants. The weevil burrows into the plant's stem, destroying plant tissue. Increasing a natural population of weevils can be a costly endeavor but EWM reductions can be observed if the weevil population is maintained. This management alternative is best suited for lakes with limited shoreline development because the insects need to over-winter on a shoreline with vegetation and adequate leaf litter. It is unknown if a weevil population exists on Little Green Lake. A survey would need to be completed to determine if weevils do indeed exist. It is unlikely that a weevil augmentation program would be cost effective in controlling EWM with active harvesting and chemical control programs, however, promoting native buffer shorelines would help weevil populations if they do exist while also providing a nutrient near shore buffer as well.

6.6 Sensitive Areas

WDNR may designate sensitive areas on Wisconsin Lakes. Sensitive Areas are defined as "areas of aquatic vegetation identified by the department as offering critical or unique fish and wildlife habitat, including seasonal or lifestage requirements, or offering water quality or erosion control benefits to the body of water". Sensitive areas are often located where there is little to no shoreline development. WDNR has not conducted any sensitive area surveys on Little Green. If such surveys are completed, additional restrictions to the harvesting program or APM in general may be required. Information about

6.7 AIS Prevention and Control Plan

sensitive areas is included in Appendix G.

An important component of the overall APM plan is an AIS Prevention and Control Plan (AIS Plan). The current AIS on the Little Green include EWM and CLP. To date other common AIS (purple loosestrife, zebra mussels, rusty crayfish, spiny water flea, etc.) have not been found. Invasive aquatic plants were discussed in Section 4.2. Additional AIS were discussed in Section 4.3.

The AIS component of the APM Plan includes the following components to address the current AIS and prevent new infestations.

6.7.1 Watercraft Inspection

A watercraft inspection program should be developed for Little Green Lake in accordance with the Clean Boat/ Clean Waters (CB/CW) Program developed by the University of Wisconsin Extension Lakes Program. CB/CW is a highly regarded volunteer watercraft inspection program developed by the WDNR and UWEX Lakes Program. The CB/CW efforts in Wisconsin involves providing information to lake users about what invasive species look like and what precautions they should take to avoid spreading them. It also involves visual inspection of boats to make sure they are "clean" and demonstration to the public of how to take the proper steps to clean their boats and trailers. Watercraft inspectors also install signs at boat landings informing boaters of infestation status, state law, and steps to prevent spreading AIS. The <u>Clean Boats Clean Waters</u> Program is sponsored by the DNR, UW Extension, and the Wisconsin Association of Lakes and offers training to volunteers on how to organize a watercraft inspection program. For more information see the following website:

http://www.uwsp.edu/cnr/uwexlakes/CBCW/default.asp

Training materials, a list of workshop dates, publications, supplies, and links to other important information are all provided on the CB/CW web page. Volunteers may also contact Erin McFarlane, Volunteer Coordinator for the Invasive Species Program, UW Extension-Lakes Program at (715) 346-4978 for details. Please note if any of the above hyperlinks to web addresses become inactive, please contact the WDNR, UW Extension Lakes Program for appropriate program and contact information. At a minimum, AIS and CB/CW signs at public boat launches should be maintained.

6.7.2 Monitoring

In addition to monitoring boat launches, volunteers should establish a lake monitoring program. An organized volunteer monitoring group should be established to closely observe the aquatic plant community of the Lake and document any noteworthy changes in the abundance of aquatic plants or algae. Close attention should be paid to frequency of algae blooms.

The District should either contract for annual AIS monitoring or have a volunteer trained to complete the AIS monitoring through the WDNR self help program. At a minimum the harvester operator should be able to recognize AIS such as EWM and CLP. The monitors should report any significant expansion of CLP or EWM to a District commissioner. Also any noted changes in native aquatic plants should also be reported as this may indicate current management practices may need modification to increase protection of native species. Additional information about these exotic aquatic plants is available in the educational materials in Appendix G. Additional information is also available from the WDNR website http://dnr.wi.gov/invasives/aquatic/. The operator shall report any new AIS areas to a District Commissioner immediately. Grants may be available to help fund hiring professionals to complete these monitoring efforts or local lake enthusiasts can become trained in the WDNR self-help citizen monitoring program. For more information on having volunteers provide AIS monitoring, please visit the following website:

http://dnr.wi.gov/invasives/aquatic/

Or contact your local lake coordinator from the list at:

http://dnr.wi.gov/invasives/aquatic/contacts/

6.7.3 APM & AIS Education

Education is the key to understanding the negative impacts of AIS, identifying AIS, and preventing the spread (both in the Lake and to nearby lakes). The District should establish an organized education effort focusing on AIS prevention and control. The following education approaches could be implemented.

- 1) A newsletter is an excellent way to reach a large audience and share information. The District currently publishes and distributes a newsletter. AIS article topics can be published in the newsletter.
- 2) **Annual meeting** the District currently holds an annual meeting. This meeting can also serve as an education opportunity. Topics focusing on AIS issues can include a summary of the previous year's efforts and successes, and samples of EWM and CLP.
- 3) A web page is an easy way to address large audiences and to share information. The District currently has a web site. Maintaining an undated web page is imperative so current issues can be addressed. The site should be updated with current information regarding meeting dates and topics relevant to lake stewardship.
- 4) Conduct a "Clean Sweep" Lake Day the District should coordinate a day in late July or early August where property owners observe their shoreline for all plant species present. Any unknown or suspicious plants should be identified by trained volunteers or WDNR staff to document the spread of EWM and CLP and the presence of native plants.
- 5) **Purchase plastic buckets** to be placed at the boat landings for residents and transient boaters to place any plant fragments.

In addition to informing the Little Green Lake community, the District should publish an article in the local newspaper detailing the efforts the District is taking to address AIS on the Lake and prevent the spread of AIS to other area lakes.

Information should emphasize:

- ✓ The values aquatic plants provide
- ✓ The importance of keeping excessive nutrients out of a lake
- \checkmark The importance of preventing and controlling AIS

Several WDNR and UW Extension fact sheets are available. The District can order copies of WDNR and UW Extension publications by visiting the following website: <u>http://www.uwsp.edu/cnr/uwexlakes/publications/</u>

Public education should continue with emphasis on the above topics. If you need additional public education materials, contact your WDNR lake coordinator or local UW Extension agent

6.8 Nutrient Controls and Watershed Management

Recognizing that nutrients in runoff and from septic systems can contribute to excessive aquatic plant growth on Little Green, the District should consider developing a Lake Management Plan incorporating an aggressive nutrient and water quality component to help assess "problem areas" around Little Green. See also Section 6.9.

Little Green has both natural and manicured shoreline areas. Natural shorelines are beneficial to a lake's health in that they filter nutrients and sediments from storm water runoff. The District should also consider encouraging landowners to install a natural shoreline buffer on their property. Offering lakeshore residents within the District who complete such a project a tax credit may encourage members to participate.

Since agriculture makes up 77% or 1,641 acres of the surrounding 2,131 acre watershed this land use is predicted to contribute the majority of the nutrients to Little Green Lake. Efforts should be made to minimize agricultural runoff. Agricultural best management practices (BMPs) can help prevent erosion and nutrient runoff. The Disrict should continue to work with the Green Lake County LCD to identify areas of potential concern and implement BMPs as needed. The District has been very active in trying to protect areas of greatest concern within the surrounding watershed.

The District is currently eligible for several WDNR grant funds (e.g. Lake Management **Planning** grants). However, completing a lake management plan would allow the District to qualify for WDNR Lake Management **Protection** grant funds.

As always, contact your local WDNR grant specialist and lake staff to discuss your project ideas and the potential for funding sources.

6.9 Public Education

The District should continue to educate lake users about the importance of aquatic plants to the lake ecosystem. Several WDNR and UW Extension fact sheets about aquatic plants and aquatic plant management are provided an included in Appendix H. The District can order copies of WDNR and UW Extension publications by visiting the following website: http://www.uwsp.edu/cnr/uwexlakes/publications/

Little Green Lake Aquatic Plant Management Plan – Little Green Lake Protection and Rehabilitation District

6.10 Monitoring

To evaluate the effectiveness of the APM Program, the District should complete monitoring of multiple APM Plan components. The District should constantly evaluate their program for potential improvement opportunities, however, the following items are considered minimum monitoring components.

6.10.1 APM Technologies

The APM technologies listed in Appendix D should be re-visited periodically to evaluate if new or improved technologies are available. The professional environmental science community includes universities, state natural resource regulatory agencies (e.g. WDNR), and federal regulatory agencies (e.g. USFWS, USACE, EPA, and USGS). These parties along with private conservation groups continuously seek government funding for research about exotic species. **The District is encouraged to "stay current" with this research as the knowledge gained from these endeavors may prove useful for APM activities or overall aquatic ecosystem management in the future.**

6.10.2 Public Input

The District should assess the public's perception of APM on Little Green. Periodic questionnaires should be solicited in District mailings to evaluate the opinions of lake users about aquatic plants and management on Little Green.

6.10.3 Periodic Aquatic Macrophyte Surveys

In addition to evaluating EWM and CLP, the District should complete lakewide aquatic macrophyte surveys every 3 to 5 years to monitor changes in the aquatic plant community and the effects of APM in the management area. Aquatic plant communities may change with varying water levels, water clarity, nutrient levels, and aquatic plant management. At a minimum, the aquatic plant surveys should duplicate the WDNR point intercept survey.

6.10.4 Water Quality Monitoring

Little Green Lake's water quality is determined to be fair and an adequate monitoring system can help track changes within the lake and prevent significant lake problems. **The District should complete water quality monitoring. A good program to be involved in is the WDNR Self-Help Citizen Lake Monitoring Network.** WDNR records indicate that self help monitoring has been completed in 1986-2001 and 2007. Using the self help program, volunteers measure water clarity, using the Secchi Disk method, as an indicator of water quality. Volunteers may also collect water chemistry, parameters, temperature, and dissolved oxygen data.

The WDNR provides all equipment to the volunteer. Training of the volunteers is provided by either DNR or University of Wisconsin - Extension staff. Volunteers provide their time to collect samples. The information can be used by WDNR and other lake experts to track changes in the lake's health. Portions of the equipment and laboratory work are eligible for funding through lake management planning grant funds. For more information on volunteer monitoring, visit the following DNR web page on the internet: <u>http://dnr.wi.gov/lakes/CLMN/.</u> Or contact your local DNR lake professionals for more information.

Page 33

June 9, 2011

The following illustrates a typical WDNR Citizen Lake Monitoring Network parameter and schedule for citizen lake monitoring.

	April – May	June	July	August	Sept. – Oct.	Winter
Water Clarity	Biweekly	Biweekly	Biweekly	Biweekly	Biweekly	
Total Phosphorus	Х	Х	Х	Х	Х	
Chlorophyll a		Х	Х	Х	Х	
Dissolved Oxygen / Temperature	Х	Х	Х	Х	Х	Х

* Note: Completing Nitrogen sampling is also encouraged to better understand nutrient sources.

Every few years, this data should be reviewed collectively to determine if the lake's trophic status has changed. A lake management planning grant could pay for updating and interpreting this lake data. If the lake's clarity, chlorophyll *a*, or phosphorus levels indicate a reduction in water quality or lake users notice a perceived change in water quality, then the District may consider completing a full lake water budget and nutrient budget to determine the sources of water quality deterioration. After that is completed, the District should consider completing a feasibility study for controlling the nutrient sources of concern.

7.0 REFERENCES

While not all references are specifically cited, the following references were used in preparation of this report.

Borman, Susan, Robert Korth, and Jo Temte, *Through the Looking Glass, A Field Guide to Aquatic Plants*, Wisconsin Lakes Partnership, 1997.

Fassett, Norman C., *A Manual of Aquatic Plants*, The University of Wisconsin Press, Madison, Wisconsin, 1975.

Garrison, Paul J., Destratifying Moderately Shallow Lakes, Lakeline, Page 15-18, Fall 2009.

Getsinger, Kurt D., and H.E. Westerdahl, Aquatic Plant Identification and Herbicide Use Guide, Volume II Aquatic Plants and Susceptibility to Herbicides, U.S. Army Corps of Engineers Waterways Experiments Station, Technical Report A-88-9, 1988.

Hotchkiss, Neil, Common Marsh, Underwater and Floating-Leafed Plants of the United States and Canada, Dover Publication, Inc., New York, 1972.

Little Green Lake Wisconsin Lake Management Planning Grant Project, *Little Green Protection and Rehabilitation District*, Northern Environmental, 1994.

Little Green Lake Management Plan, *Little Green Protection and Rehabilitation District*, Ramaker & Associates, 1997.

Little Green Lake Aquatic Plant Management Plan, *Little Green Protection and Rehabilitation District*, Ramaker & Associates, 1999.

Little Green Lake Limited Phosphorus Budget, *Little Green Protection and Rehabilitation District*, Ramaker & Associates, 1999.

Madsen, John, Point Intercept and Line Intercept Methods for Aquatic Plant Management, Aquatic Plant Control Technical note MI-02, February 1999.

Nichols, Stanley A. *Distribution and habitat descriptions of Wisconsin lake plants*, Wisconsin Geological and Natural History Survey Bulletin 96, 1999.

Nichols, Stanley A. Floristic quality assessment of Wisconsin lake plant communities with extensive applications. Lake and Reservoir Management 15 No. 2: 133-141, 1999.

North America Lake Management Society of Aquatic Plant Management Society (NALMS), Aquatic Plant Management in Lakes and Reservoirs, 1997.

Prescott, G.W., How to Know the Aquatic Plants, Wm. C. Brown Publishers, Dubuque, Iowa, 1980.

United States Department of Agriculture, Soil Survey of Green Lake County, Wisconsin, 1977.

United States Geological Survey, Green Lake, Wisconsin Quadrangle, 7.5 minute (Topographic) Series, 1992.

Water Level Manipulation Feasibility Study, *Little Green Protection and Rehabilitation District*, Montgomery Associates and Eco-Resource Consulting, 2006.

Welsh, Jeff, *Guide to Wisconsin Aquatic Plants*, Wisconsin Department of Natural Resources Publication WR 173, 1992 revised.

Wetzel, Robert G., Limnology, 1983

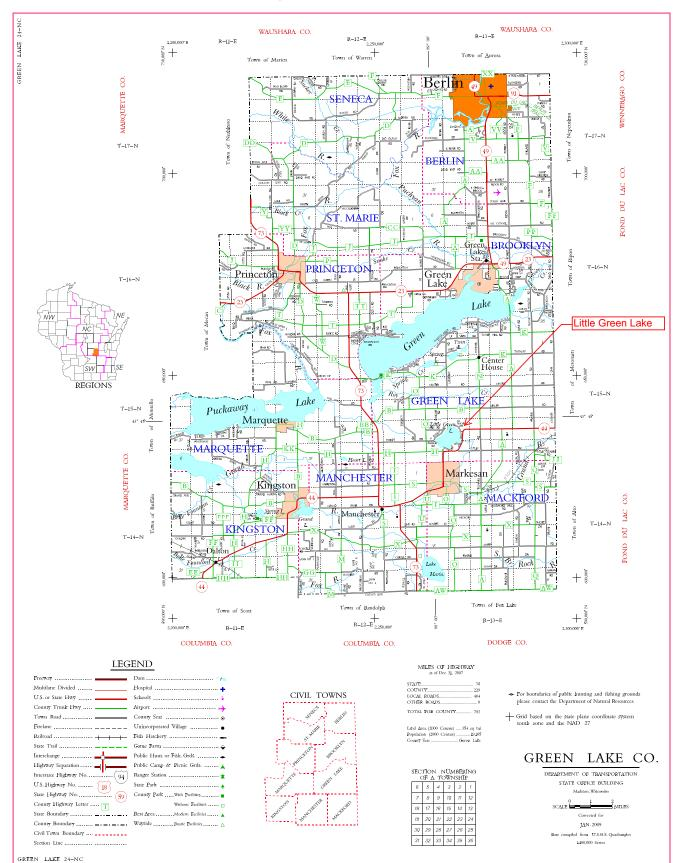
Wisconsin Department of Natural Resources, *Eurasian Watermilfoil in Wisconsin as of October 16, 2009* (fact sheet from WDNR website), 2009.

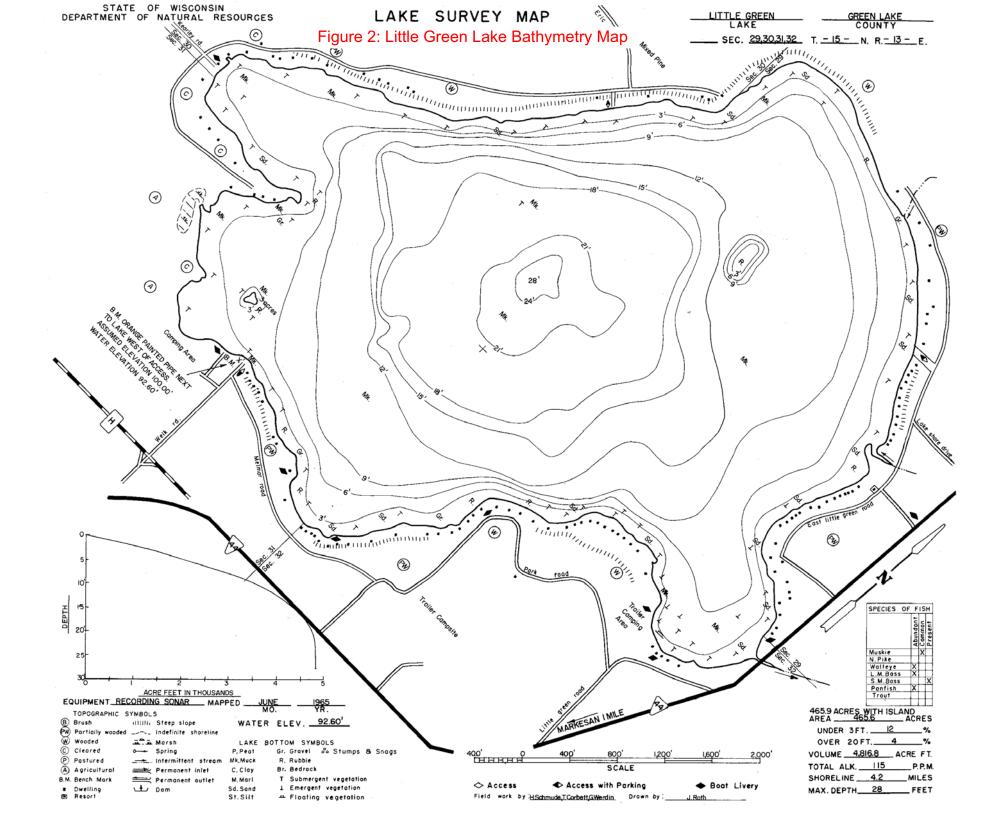
Wisconsin Department of Natural Resources, *Potamogeton crispus in Wisconsin as of October 16, 2009* (fact sheet from WDNR website), 2009.

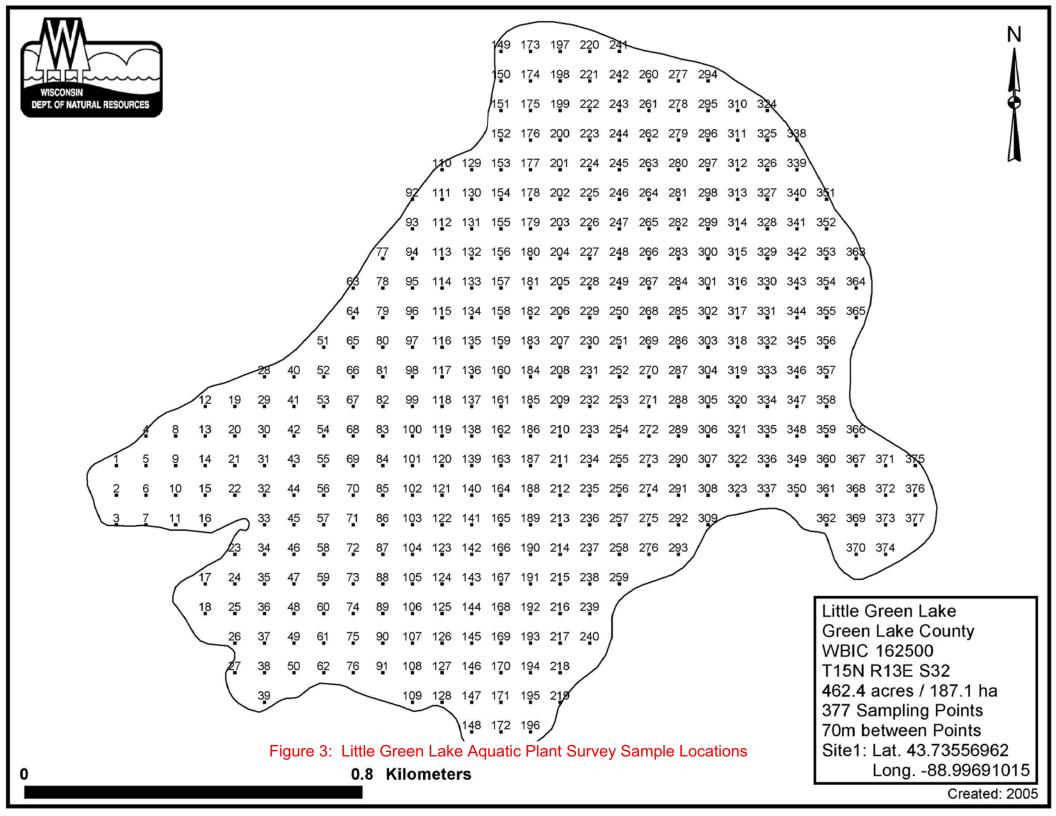
Wisconsin Department of Natural Resources, Aquatic Plant Management in Wisconsin DRAFT (not for distribution), UWEX, April 20 2006.

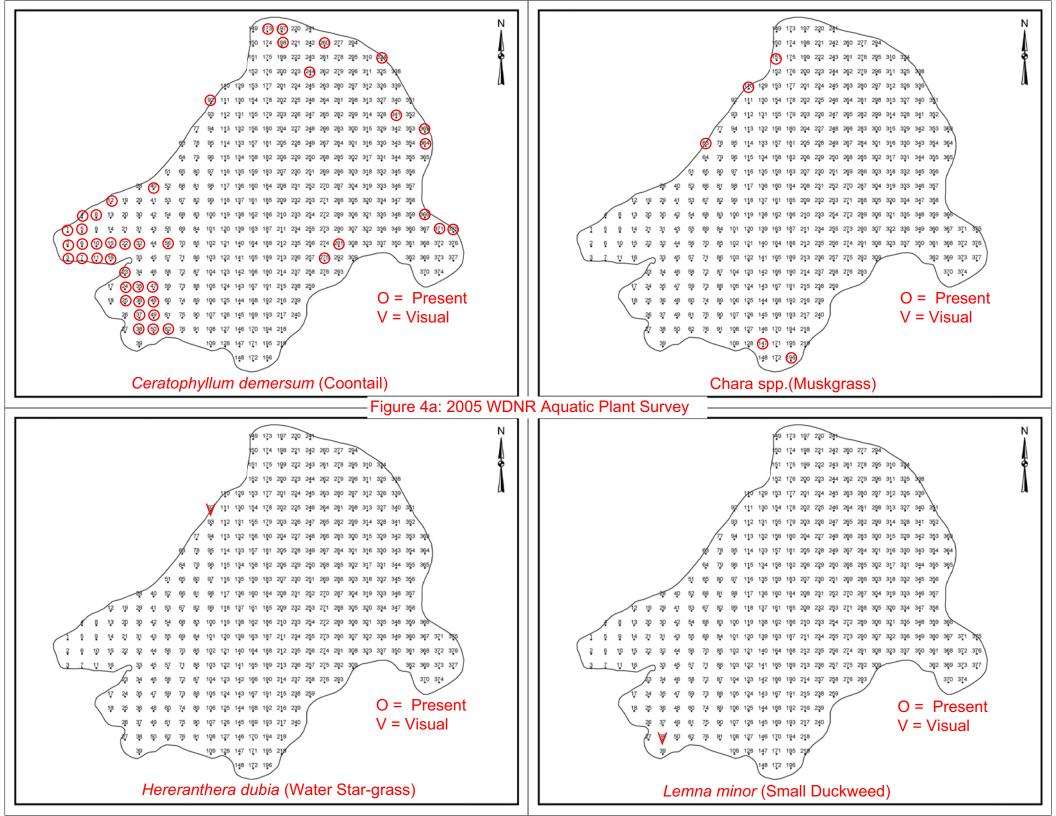
FIGURES

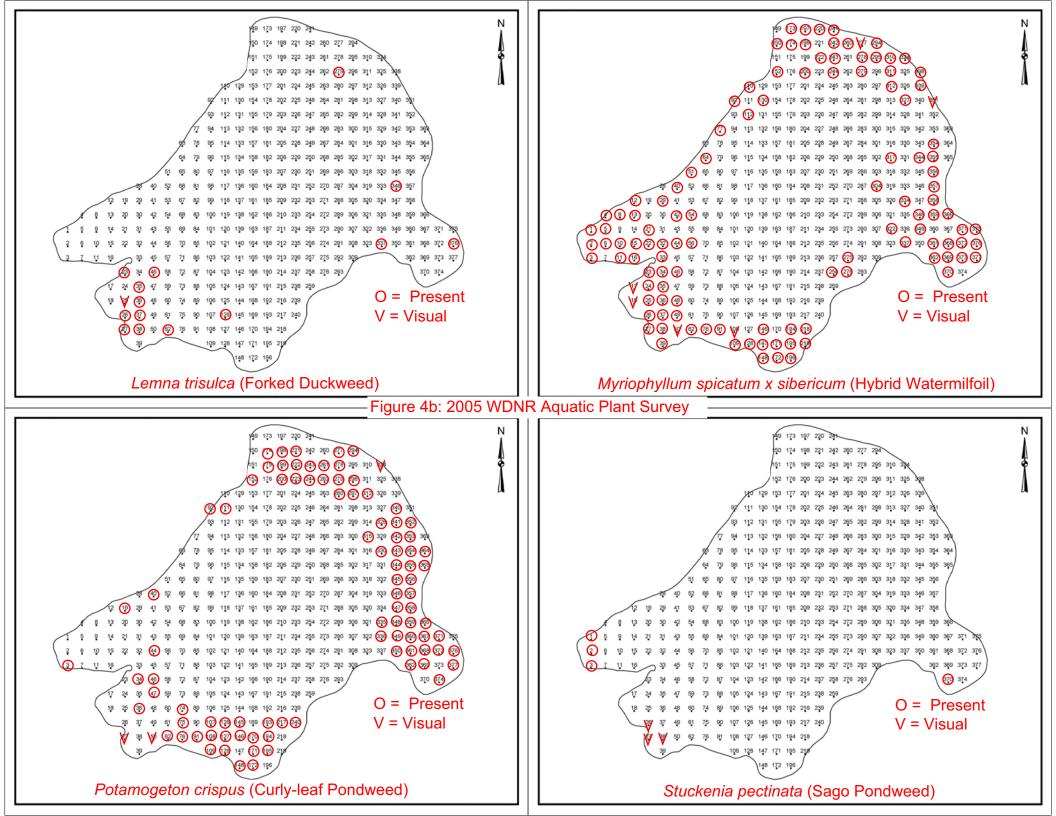
Figure 1: Little Green Lake Location

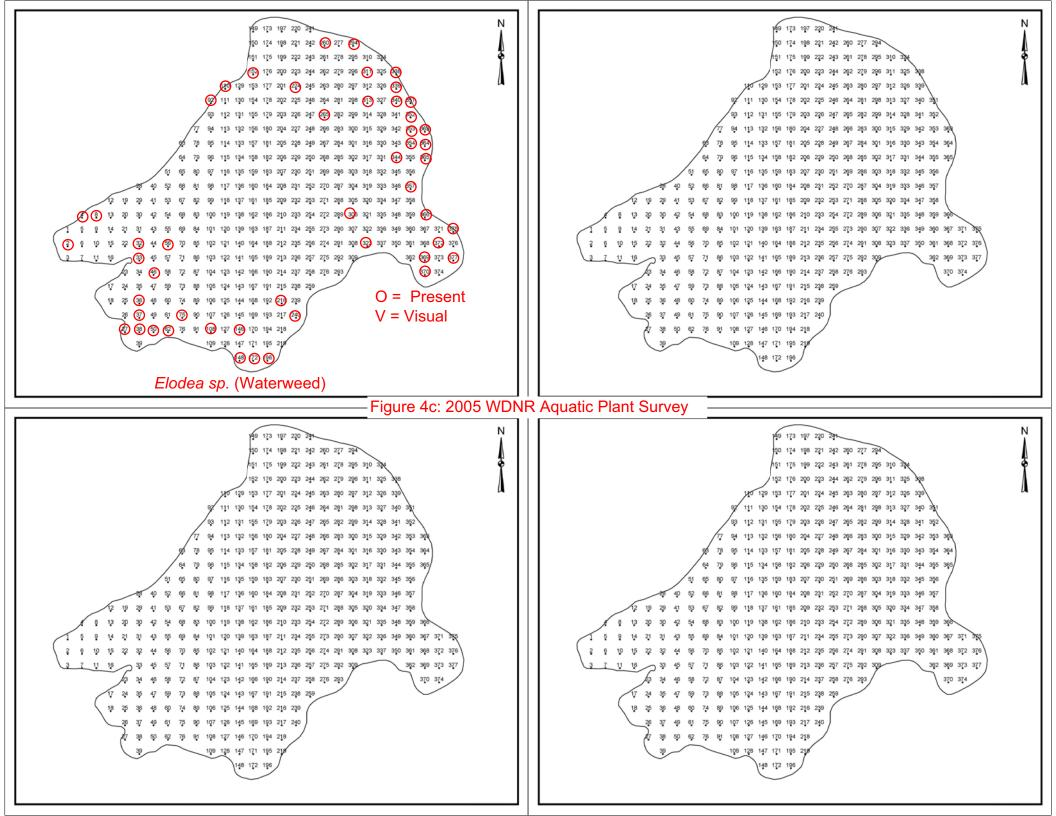


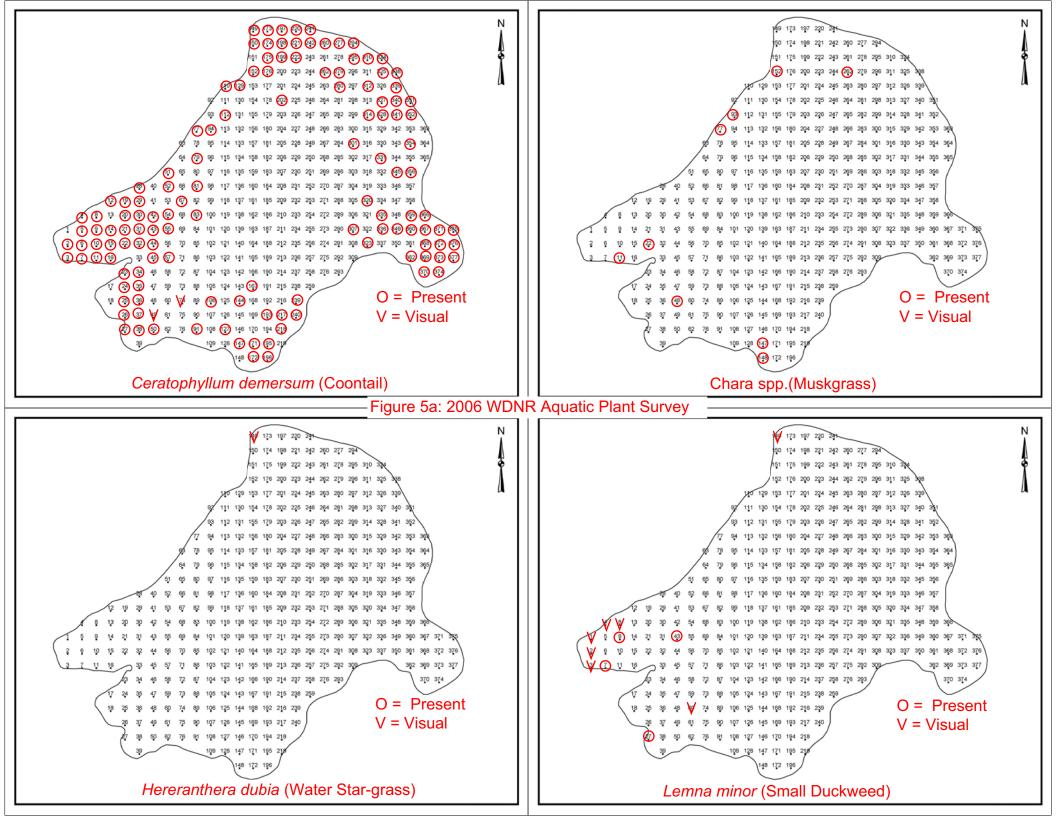


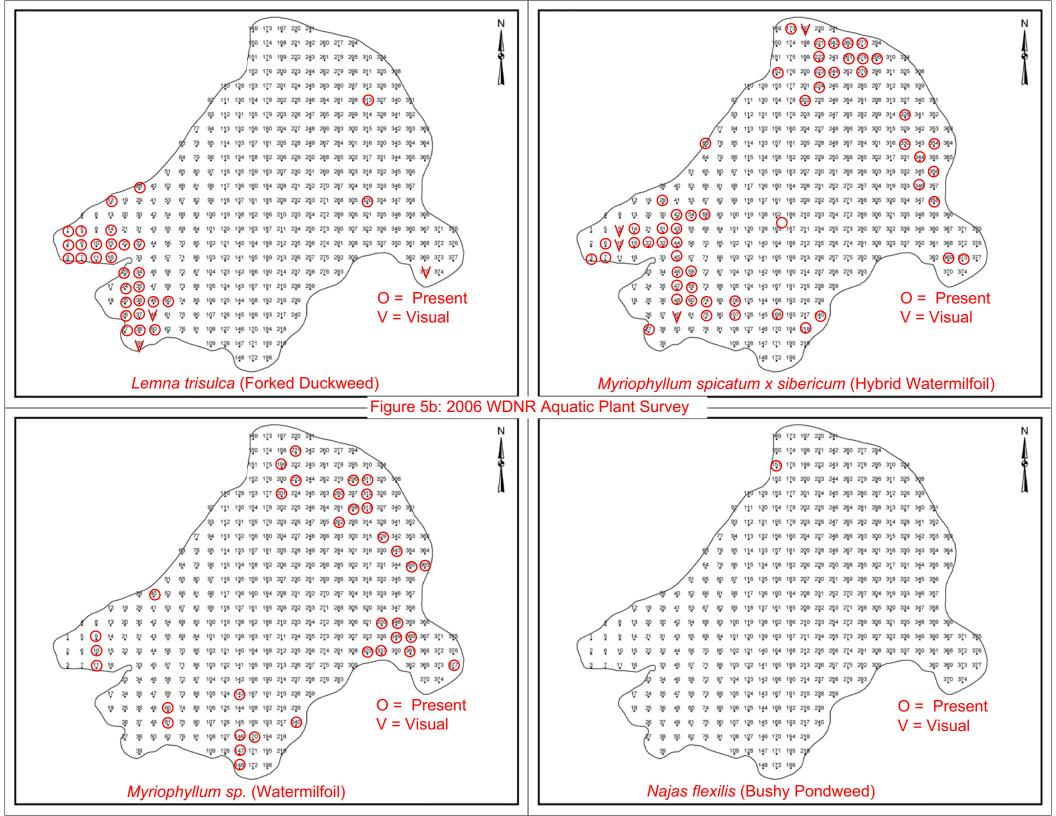


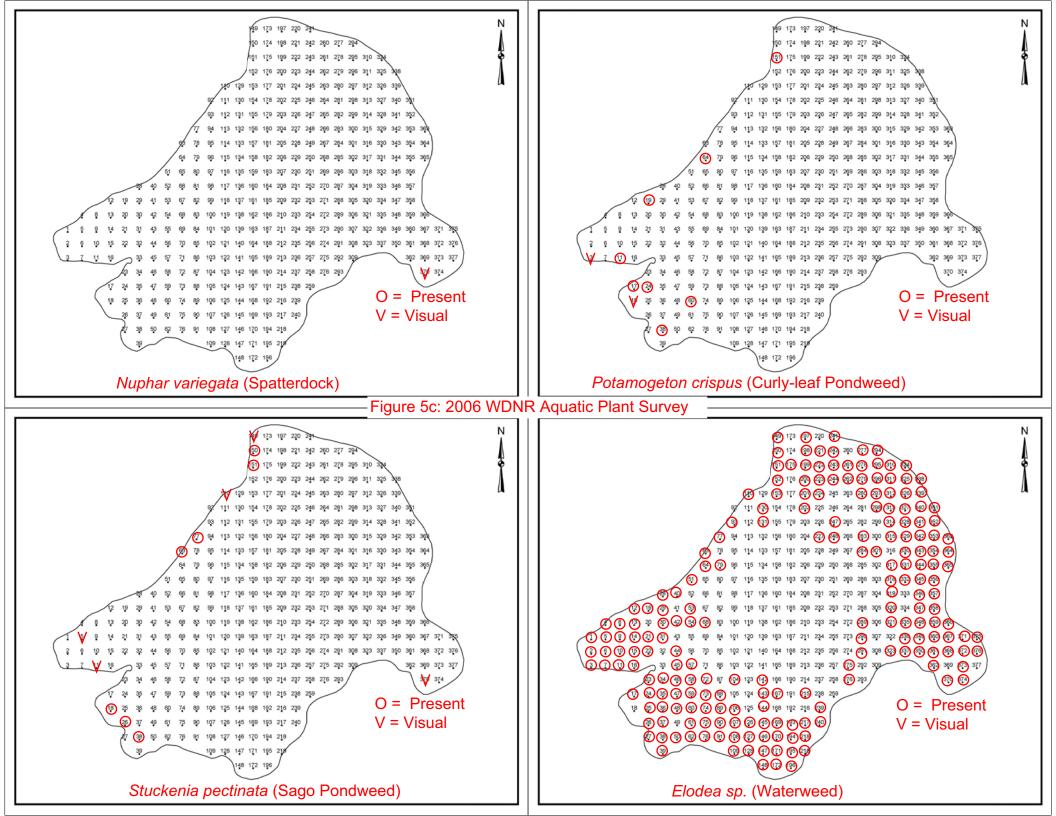


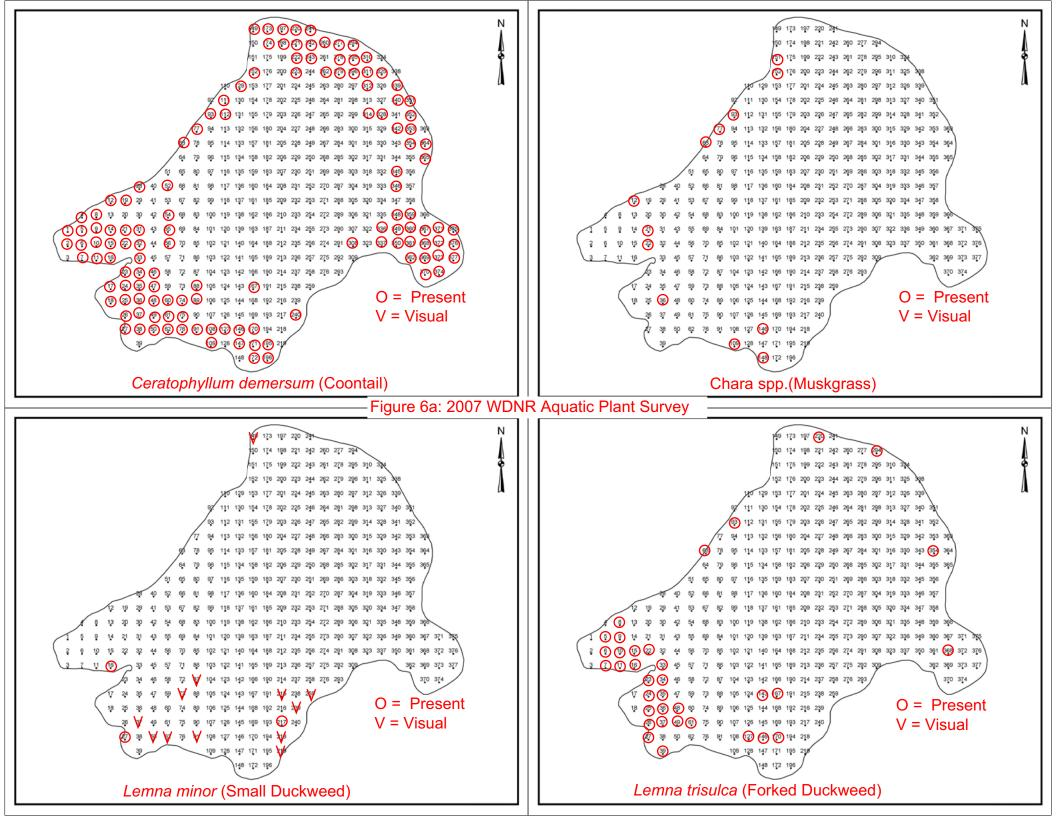


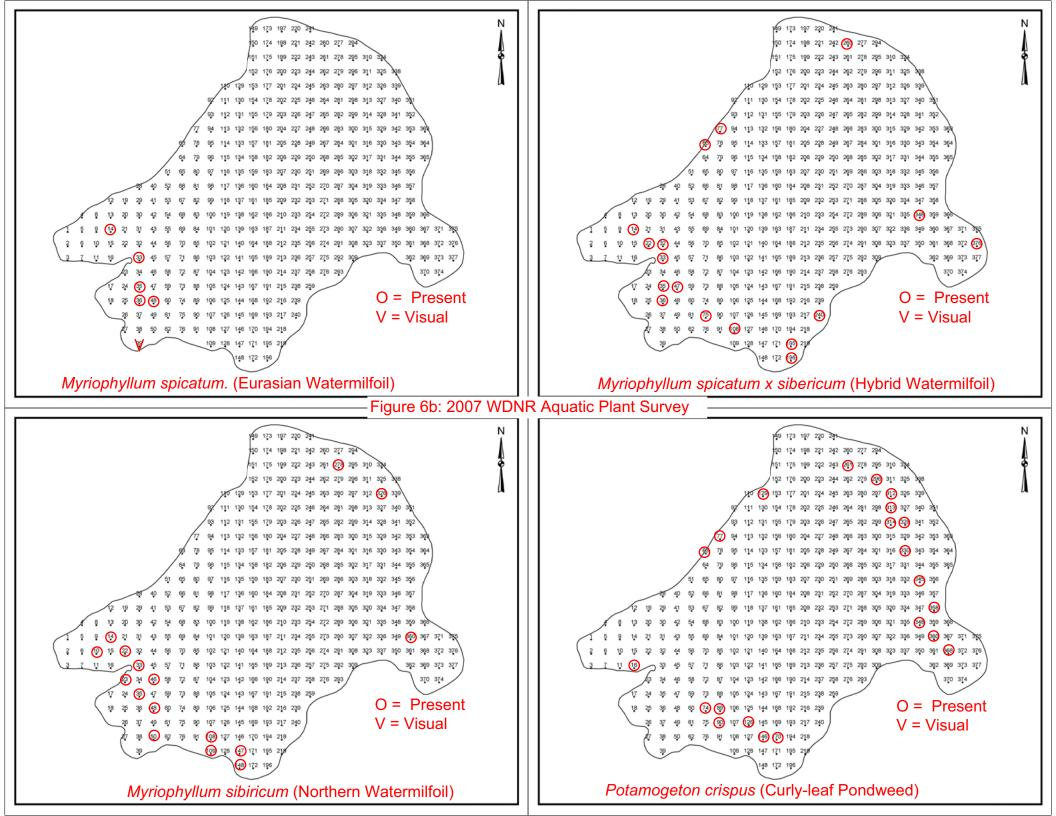


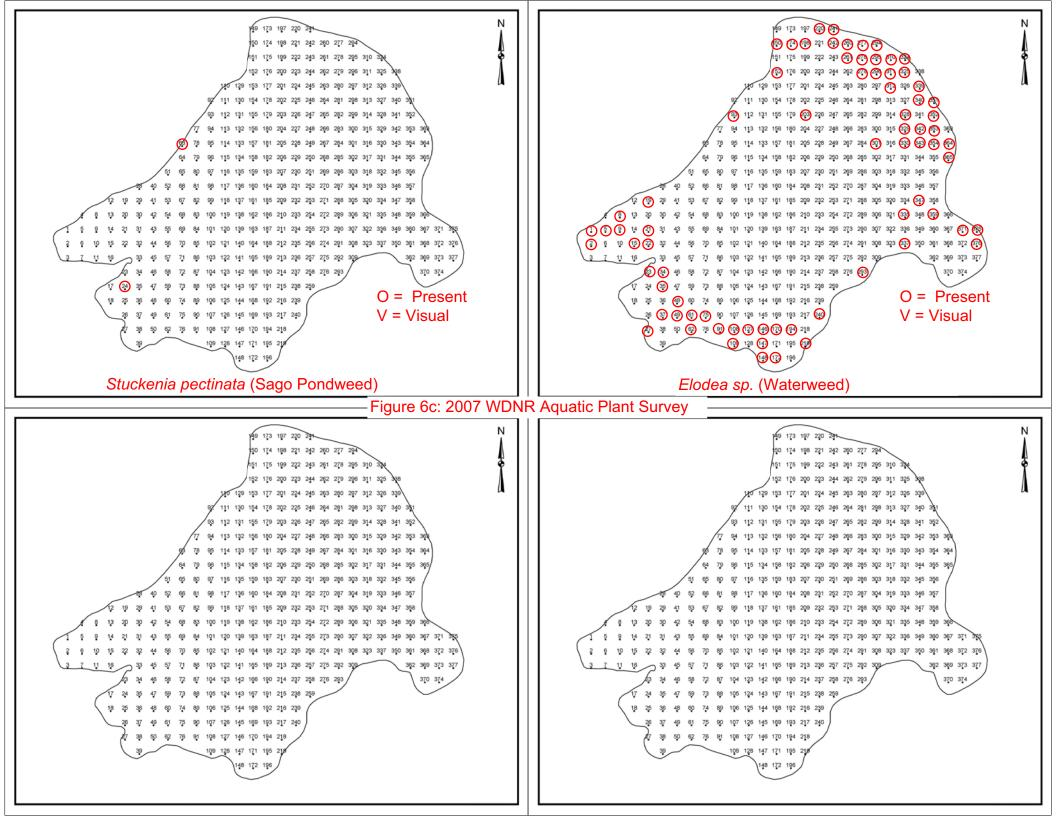


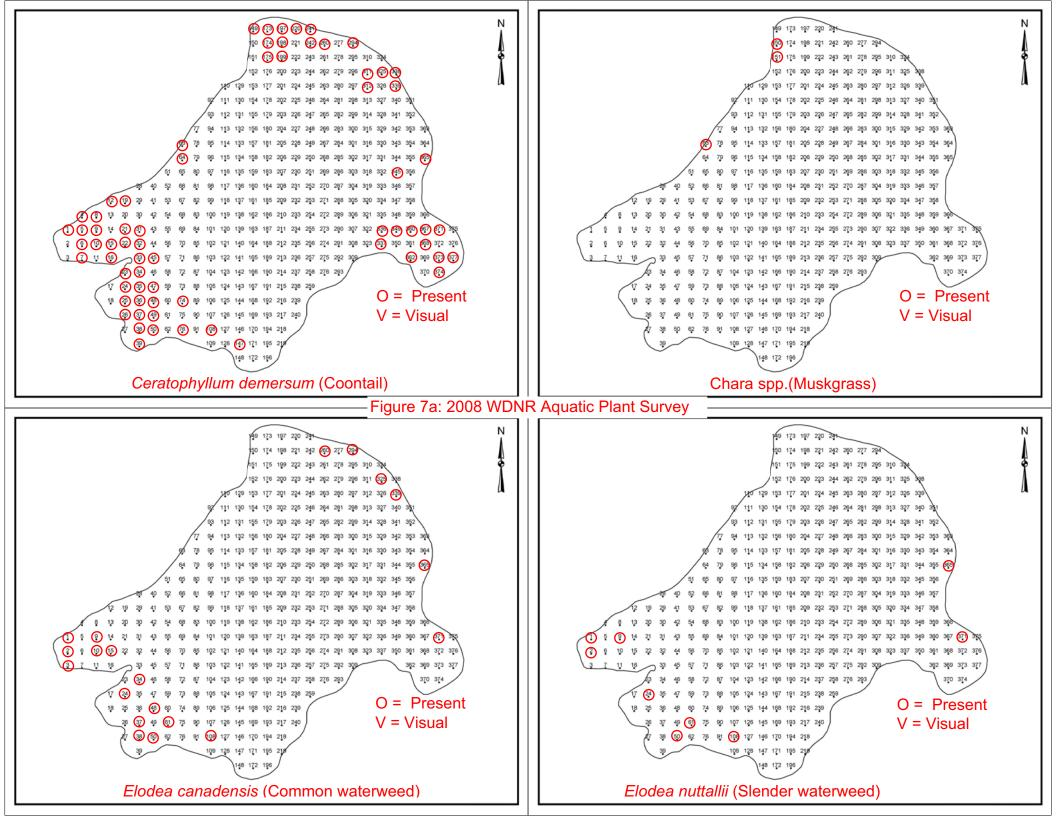


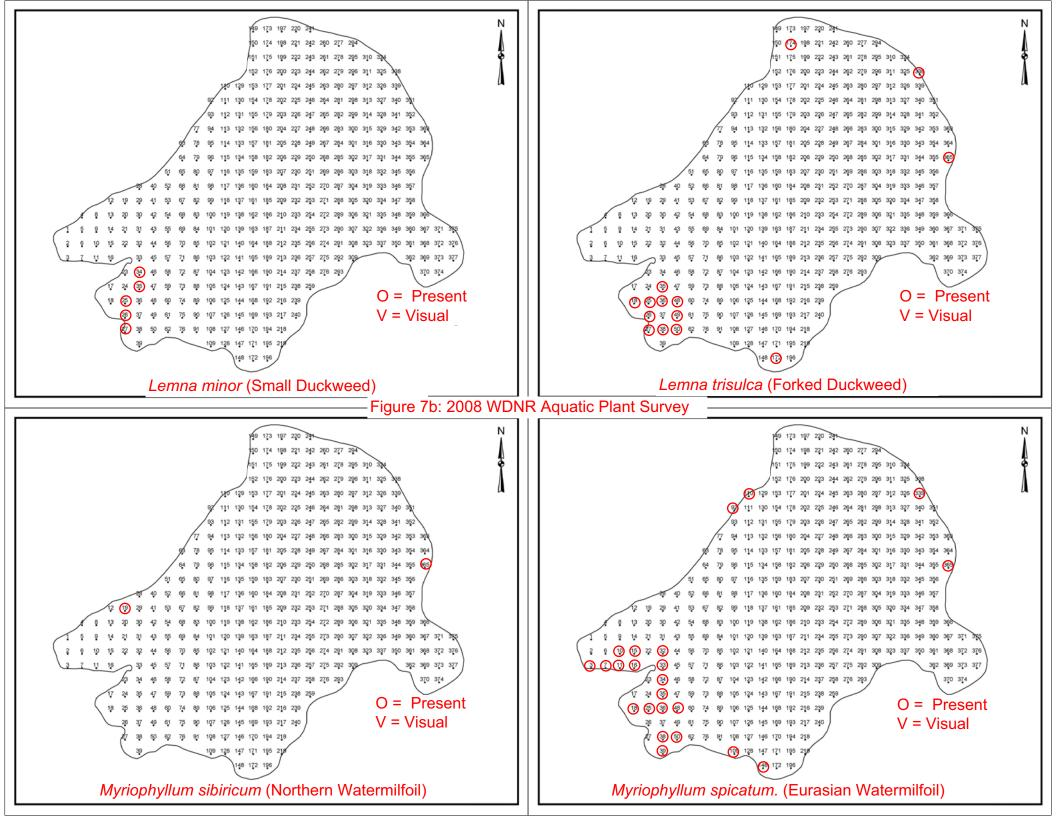


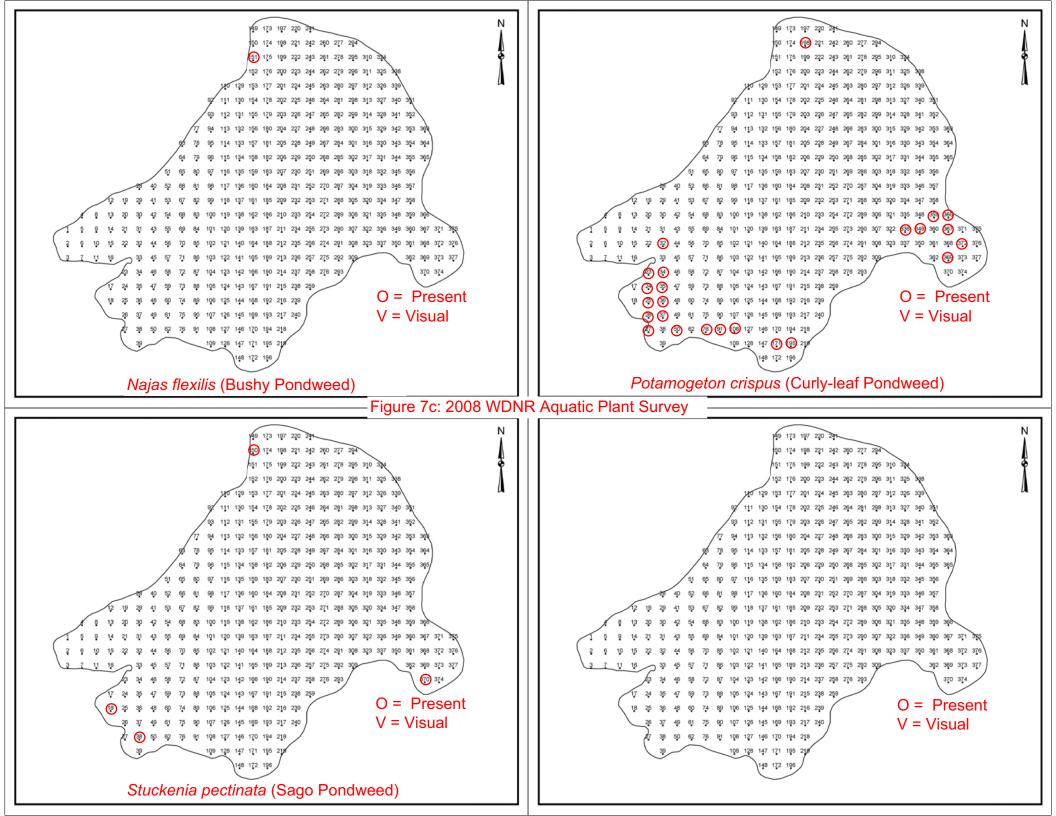


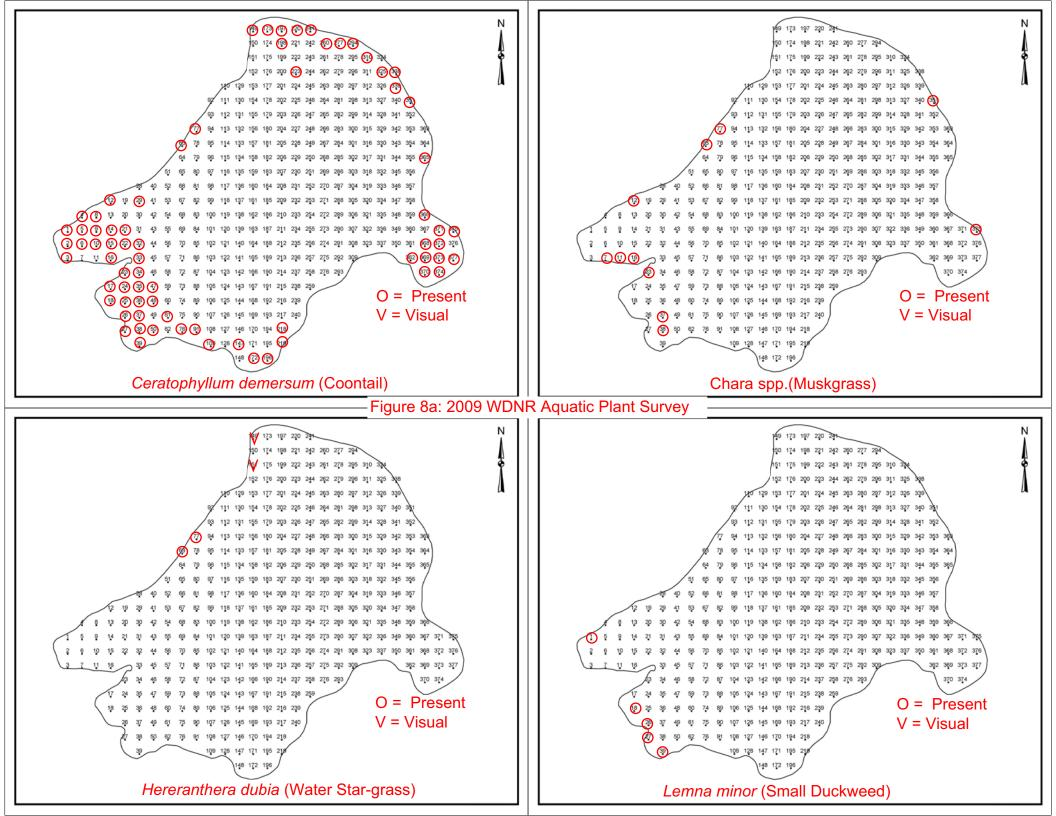


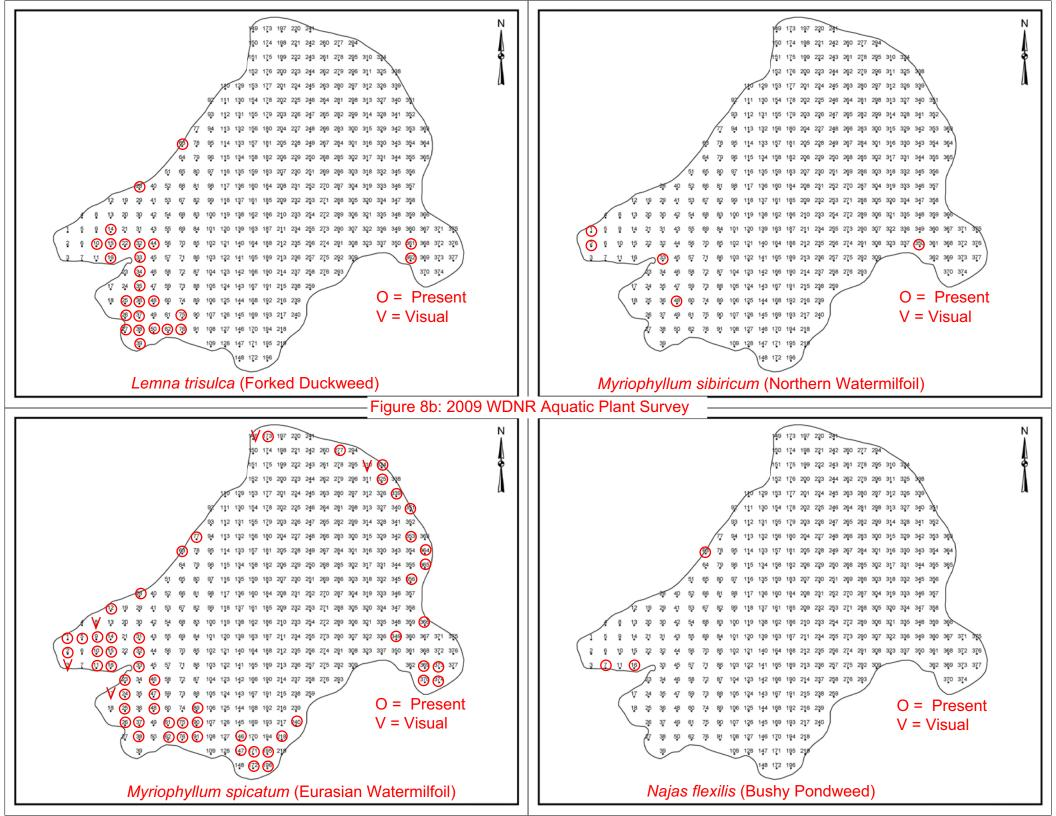


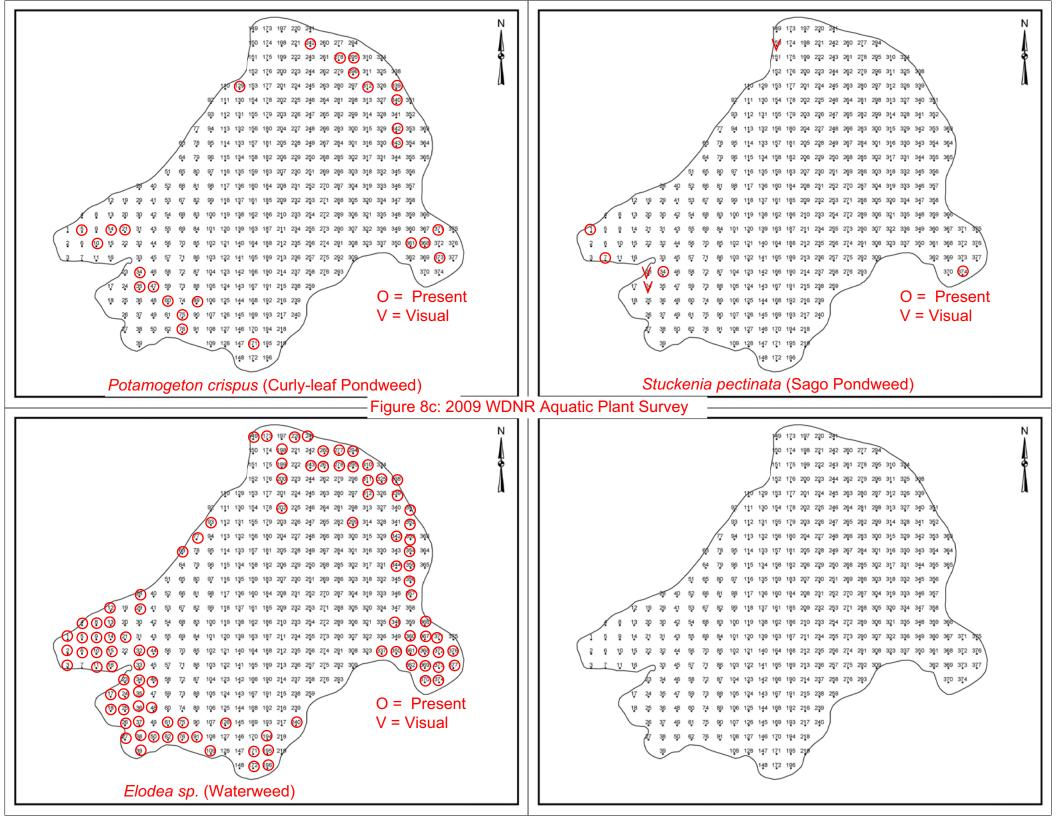


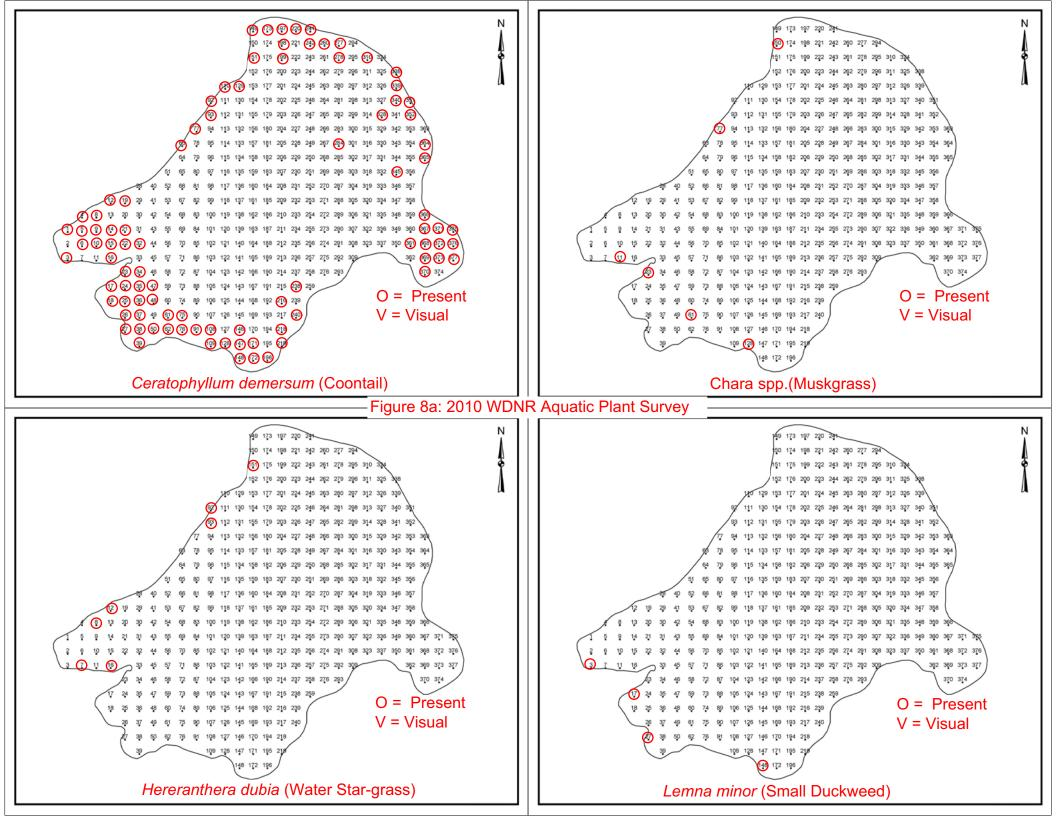


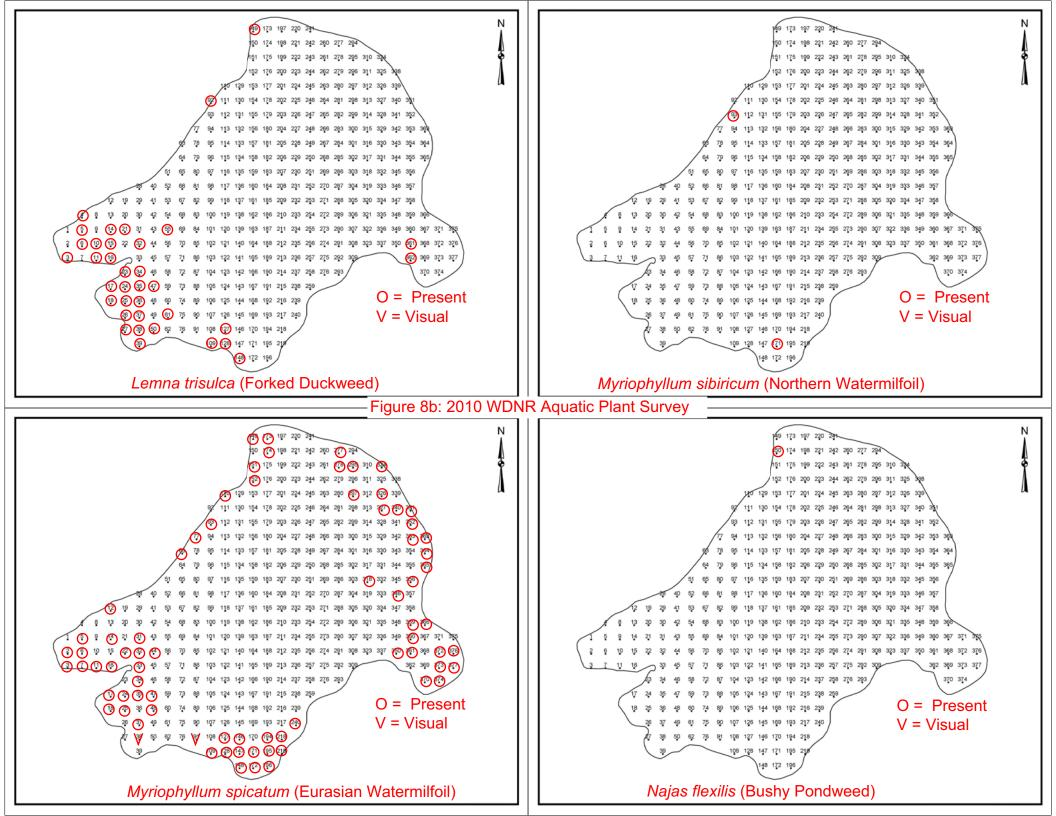


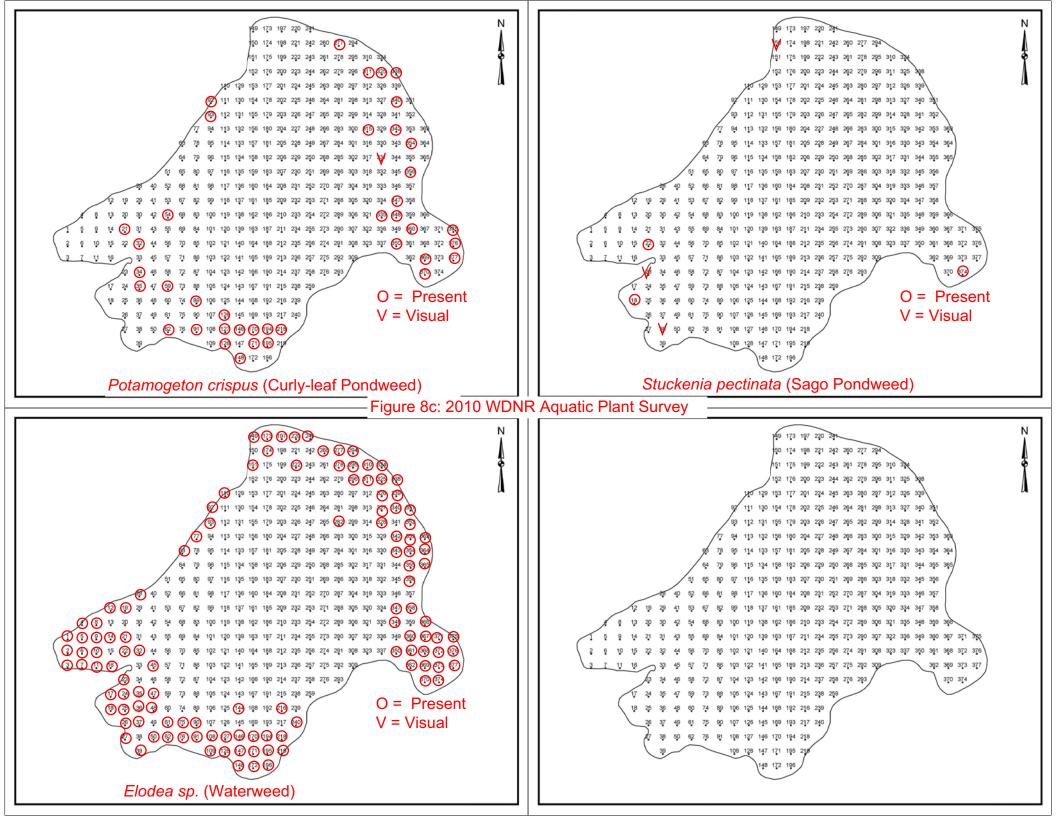


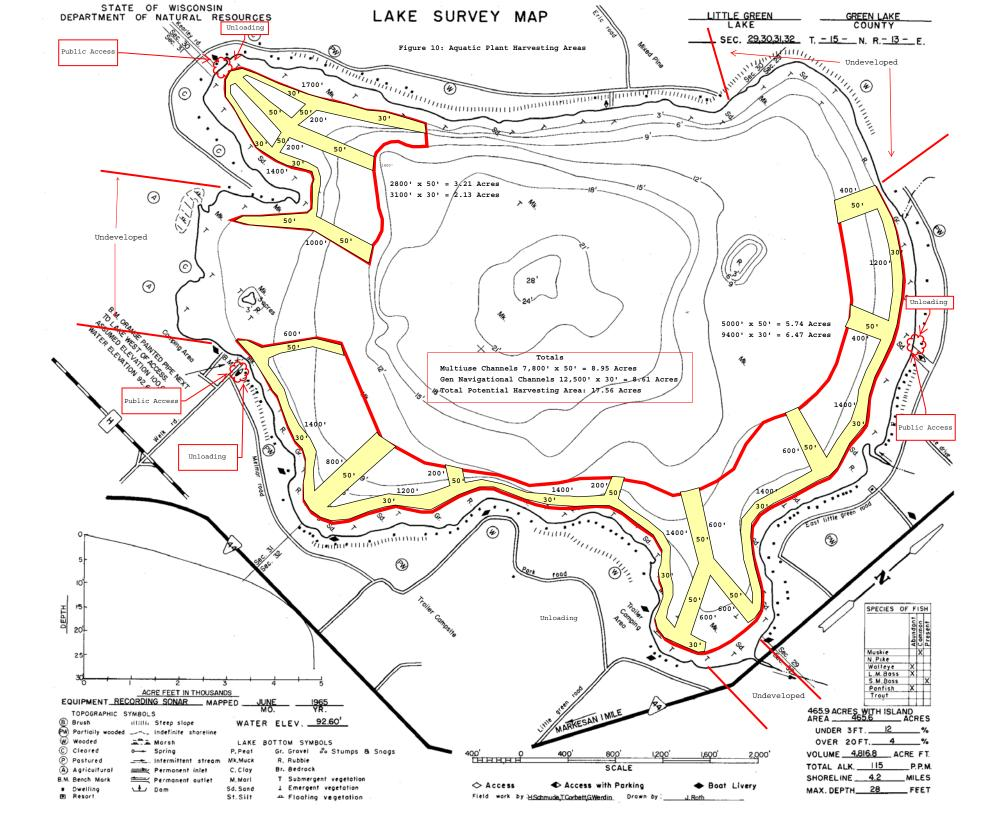












TABLES

Genus	Species	ID	Common Name	Category
Ceratophyllum	demersum	1	Coontail	Submersed
Chara	spp.	2	Muskgrasse	Submersed
Elodea	canadensis or spp.	3	Elodea	Submersed
Elodea	nuttallii	4	Slender waterweed	Submersed
Heteranthera	dubia	5	Water star-grass	Submersed
Lemna	minor	6	Small Duckweed	Free Floating
Lemna	trisulca	7	Forked Duckweed	Free Floating
Myriophyllum	spicatum	8	Eurasian watermilfoil	Submersed
Myriophyllum	sibericum	9	Northern watermilfoil	Submersed
Myriophyllum	spicatum X sibericum	10	Hybrid watermilfoil	Submersed
Najas	flexilis	11	Bushy Pondweed	Submersed
Nuphar	variegata	12	Spatterdock	Floating-Leaf
Potamogeton	crispus	13	Curlyleaf Pondweed	Submersed
Stuckenia	pectinata	14	Sago Pondweed	Submersed
filamentous algae		15	filamentous algae	Algae
Nyphaea	odorata	Visual - Boat Survey	White water lily	Floating-Leaf
Typha	sp.	Visual - Boat Survey	Cattail	Emergent
Sparganium	eurycarpum	Visual - Boat Survey	Common Bur-Reed	Emergent

 Table 1: Taxa Detected During 2005 - 2010 WDNR Aquatic Plant Survey's, Little Green Lake, Green Lake County, Wisconsin

Aquatic Plant Community Statistics	June 22, 2005	July 31 and August 2, 2006	July 5 and 6, 2007	July 2, 2008	June 30, 2009	June 30, 2010
Frequency of Occurrence (Percent Vegetated						
Intercept Points)	67.44	73.14	53.4	56.3	62.6	58
Simpson Diversity Index	0.75	0.79	0.79	0.79	0.81	0.82
Maximum Depth of Plants (Feet)	16	20	16	15	13	15.5
Taxonomic Richness (Number Taxa)	7	11	11	13	12	12
Mean Intercept Point Taxonomic Richness (Taxa/Intercept Point) shallower than max						
depth	1.28	1.98	1.29	1.27	1.64	1.73
Mean Intercept Point Native Taxonomic Richness (Taxa/Intercept Point) shallower than max depth	0.45	1.42	1.13	1.05	1.22	1.27
Mean Intercept Point Taxonomic Richness						
(Taxa/Intercept Point) vegetated points only		2.71	2.38	2.26	2.62	2.98
Mean Intercept Point Native Taxonomic Richness (Native Taxa/Intercept Point)						
vegetated points only		2.43	2.12	1.91	2.11	2.38

Table 2 : Aquatic Plant Community Statistics, Little Green Lake, Green Lake County, Wisconsin

Species ID	Genus	Species	Common Name	Number of Intercept Points Where Detected	Visual Sightings	Frequency of Occurrence (Shallower than max depth)	Frequency of Occurrence (Within vegetated areas)	Relative Frequency of Occurrence	Average Density
1	Ceratophyllum	demersum	Coontail	44	1	17.1%	25.3%	13.4%	
2	Chara	spp.	Muskgrasse	5		1.9%	2.8%	1.5%	
3	Elodea	canadensis or spp.	Elodea	50		19.4%	28.7%	15.2%	
4	Elodea	nuttallii	Slender waterweed						
5	Heteranthera	dubia	Water star-grass	0	1	0.0%	0.0%	0.0%	
6	Lemna	minor	Small Duckweed	0	1	0.0%	0.0%	0.0%	
7	Lemna	trisulca	Forked Duckweed	14	1	8.0%	5.4%	4.3%	
8	Myriophyllum	spicatum	Eurasian watermilfoil						
9	Myriophyllum	sibericum	Northern watermilfoil						
10	Myriophyllum	spicatum X sibericum	Hybrid watermilfoil	119	7	46.1%	68.4%	36.2%	
11	Najas	flexilis	Bushy Pondweed						
12	Nuphar	variegata	Spatterdock						
13	Potamogeton	crispus	Curlyleaf Pondweed	93	2	36.0%	53.4%	28.3%	
14	Stuckenia	pectinata	Sago Pondweed	3	3	1.6%	2.3%	1.2%	
15	filamentous algae								

Table 3: 2005 Aquatic Plant Taxa-Specific Statistics, Little Green Lake, Green Lake County, Wisconsin

Species ID	Genus	Species	Common Name	Number of Intercept Points Where Detected	Visual Sightings	Frequency of Occurrence (Shallower than max depth)	Frequency of Occurrence (Within vegetated areas)	Relative Frequency of Occurrence	Average Density
1	Ceratophyllum	demersum	Coontail	140	2	45.3%	62.0%	22.9%	2.0
2	Chara	spp.	Muskgrasse	9		2.9%	4.0%	1.5%	2.0
3	Elodea	canadensis or spp.	Elodea	205	1	66.3%	90.7%	33.5%	2.0
4	Elodea	nuttallii	Slender waterweed						
5	Heteranthera	dubia	Water star-grass		1				
6	Lemna	minor	Small Duckweed	4	7	1.3%	1.8%	0.7%	1.0
7	Lemna	trisulca	Forked Duckweed	32		10.4%	14.2%	5.2%	1.0
8	Myriophyllum	spicatum	Eurasian watermilfoil	55	4	17.8%	24.3%	9.0%	1.0
9	Myriophyllum	sibericum	Northern watermilfoil						
10	Myriophyllum	spicatum X sibericum	Hybrid watermilfoil						
11	Najas	flexilis	Bushy Pondweed	1		0.3%	0.4%	1.1%	1.0
12	Nuphar	variegata	Spatterdock		1				
13	Potamogeton	crispus	Curlyleaf Pondweed	8	2	2.6%	3.5%	1.3%	2.0
14	Stuckenia	pectinata	Sago Pondweed	7	5	2.3%	3.1%	1.1%	1.0
15	filamentous algae			112	2	36.3%	49.6%	18.3%	1.0

Table 4: 2006 Aquatic Plant Taxa-Specific Statistics, Little Green Lake, Green Lake County, Wisconsin

Species ID	Genus	Species	Common Name	Number of Intercept Points Where Detected	Visual Sightings	Frequency of Occurrence (Shallower than max depth)	Frequency of Occurrence (Within vegetated areas)	Relative Frequency of Occurrence	Average Density
1	Ceratophyllum	demersum	Coontail	129		46.7%	86.6%	36.3%	1.3
2	Chara	spp.	Muskgrasse	12		4.4%	8.1%	3.4%	1.4
3	Elodea	canadensis or spp.	Elodea	75		27.2%	50.3%	21.1%	1.1
4	Elodea	nuttallii	Slender waterweed						
5	Heteranthera	dubia	Water star-grass		1				
6	Lemna	minor	Small Duckweed	4	12	1.5%	2.7%	1.1%	1.0
7	Lemna	trisulca	Forked Duckweed	38		13.8%	25.5%	10.7%	1.0
8	Myriophyllum	spicatum	Eurasian watermilfoil	5	1	1.8%	3.4%	1.4%	1.2
9	Myriophyllum	sibericum	Northern watermilfoil	16		5.8%	10.7%	4.5%	1.1
10	Myriophyllum	spicatum X sibericum	Hybrid watermilfoil	17		6.2%	11.4%	4.8%	1.0
11	Najas	flexilis	Bushy Pondweed						
12	Nuphar	variegata	Spatterdock						
13	Potamogeton	crispus	Curlyleaf Pondweed	22		8.0%	14.8%	6.2%	1.0
14	Stuckenia	pectinata	Sago Pondweed	3		1.1%	2.0%	0.8%	1.0
15	filamentous algae			34		12.3%	22.8%	9.6%	1.0

Table 5: 2007 Aquatic Plant Taxa-Specific Statistics, Little Green Lake, Green Lake County, Wisconsin

Species ID	Genus	Species	Common Name	Number of Intercept Points Where Detected	Visual Sightings	Frequency of Occurrence (Shallower than max depth)	Frequency of Occurrence (Within vegetated areas)	Relative Frequency of Occurrence	Average Density
1	Ceratophyllum	demersum	Coontail	72		37.9%	67.3%	29.8%	0.0
2	Chara	spp.	Muskgrasse	3		1.6%	2.9%	1.2%	1.0
3	Elodea	canadensis or spp.	Elodea	13		6.8%	12.2%	5.4%	1.1
4	Elodea	nuttallii	Slender waterweed	9		4.7%	8.4%	3.7%	1.0
5	Heteranthera	dubia	Water star-grass						
6	Lemna	minor	Small Duckweed	5		2.6%	4.7%	2.1%	1.0
7	Lemna	trisulca	Forked Duckweed	15		7.9%	14.0%	6.2%	1.0
8	Myriophyllum	spicatum	Eurasian watermilfoil	16	10	8.4%	15.0%	6.6%	1.3
9	Myriophyllum	sibericum	Northern watermilfoil	3		1.7%	2.8%	1.2%	1.0
10	Myriophyllum	spicatum X sibericum	Hybrid watermilfoil						
11	Najas	flexilis	Bushy Pondweed	1		0.5%	0.9%	0.4%	1.0
12	Nuphar	variegata	Spatterdock						
13	Potamogeton	crispus	Curlyleaf Pondweed	27		14.2%	25.2%	11.2%	1.0
14	Stuckenia	pectinata	Sago Pondweed	4		2.1%	3.7%	1.7%	1.0
15	filamentous algae			73		38.4%	68.2%	30.2%	1.3

Table 6: 2008 Aquatic Plant Taxa-Specific Statistics, Little Green Lake, Green Lake County, Wisconsin

Species ID	Genus	Species	Common Name	Number of Intercept Points Where Detected	Visual Sightings	Frequency of Occurrence (Shallower than max depth)	Frequency of Occurrence (Within vegetated areas)	Relative Frequency of Occurrence	Average Density
1	Ceratophyllum	demersum	Coontail	71	1	35.0%	55.9%	21.3%	1.8
2	Chara	spp.	Muskgrasse	11		5.4%	8.7%	3.3%	1.6
3	Elodea	canadensis or spp.	Elodea	103	1	50.7%	81.1%	30.9%	1.8
4	Elodea	nuttallii	Slender waterweed						
5	Heteranthera	dubia	Water star-grass	2	2	1.0%	1.6%	0.6%	1.5
6	Lemna	minor	Small Duckweed	5		2.5%	3.9%	1.5%	1.0
7	Lemna	trisulca	Forked Duckweed	24		11.8%	18.9%	7.2%	1.1
8	Myriophyllum	spicatum	Eurasian watermilfoil	62	5	30.5%	48.8%	18.6%	1.3
9	Myriophyllum	sibericum	Northern watermilfoil	5		2.5%	3.9%	1.5%	1.0
10	Myriophyllum	spicatum X sibericum	Hybrid watermilfoil						
11	Najas	flexilis	Bushy Pondweed	3		1.5%	2.4%	0.9%	1.0
12	Nuphar	variegata	Spatterdock						
13	Potamogeton	crispus	Curlyleaf Pondweed	24	2	11.8%	18.9%	7.2%	1.0
14	Stuckenia	pectinata	Sago Pondweed	4	3	2.0%	3.2%	1.2%	1.0
15	filamentous algae			19	1	9.4%	15.0%	5.7%	1.4

Table 7: 2009 Aquatic Plant Taxa-Specific Statistics, Little Green Lake, Green Lake County, Wisconsin

Species ID	Genus	Species	Common Name	Number of Intercept Points Where Detected	Visual Sightings	Frequency of Occurrence (Shallower than max depth)	Frequency of Occurrence (Within vegetated areas)	Relative Frequency of Occurrence	Average Density
1	Ceratophyllum	demersum	Coontail	92		37.4%	64.3%	21.6%	1.59
2	Chara	spp.	Muskgrasse	6		2.4%	4.2%	1.4%	1.33
3	Elodea	canadensis or spp.	Elodea	118		48.0%	82.5%	27.7%	1.62
4	Elodea	nuttallii	Slender waterweed						
5	Heteranthera	dubia	Water star-grass	7		2.9%	4.9%	1.6%	1.14
6	Lemna	minor	Small Duckweed	4		2	3	1	1.25
7	Lemna	trisulca	Forked Duckweed	34		13.8%	23.8%	8.0%	1.15
8	Myriophyllum	spicatum	Eurasian watermilfoil	74	2	30.1%	51.8%	17.4%	1.34
9	Myriophyllum	sibericum	Northern watermilfoil	2		0.8%	1.4%	0.5%	1.00
10	Myriophyllum	spicatum X sibericum	Hybrid watermilfoil						
11	Najas	flexilis	Bushy Pondweed	1		0.4%	0.7%	0.2%	1.00
12	Nuphar	variegata	Spatterdock						
13	Potamogeton	crispus	Curlyleaf Pondweed	40	1	16.3%	28.0%	9.4%	1.13
14	Stuckenia	pectinata	Sago Pondweed	2	2	0.8%	1.4%	0.5%	1.00
15	filamentous algae			46		18.7%	32.2%	10.8%	1.07

Table 8: 2010 Aquatic Plant Taxa-Specific Statistics, Little Green Lake, Green Lake County, Wisconsin

Table 9: Floristic Quality Index, Little Green Lake, Green Lake County, Wisconsin

June	22	2005	

Species	Common Name	Coefficient of Conservatism C	Present	Coefficient of Conservatism C
Ceratophyllum demersum	Coontail	3	1	3
Chara	Muskgrasses	7	1	7
Elodea canadensis	Common waterweed	3	1	3
Elodea nuttallii	Slender waterweed	7	0	0
Lemna minor	Small duckweed	5	1	5
Lemna trisulca	Forked Duckweed	6	1	6
Myriophyllum sibericum	Northern water-milfoil	7	0	0
Najas flexilis	Bushy pondweed	6	0	0
Nuphar variegata	Spatterdock	6	0	0
Nymphaea odorata	White water lily	6	0	0
Sparganium eurycarpum	Common bur-reed	5	0	0
Stuckenia pectinata	Sago pondweed	3	1	3
Typha latifolia	Broad-leaved cattail	1	0	0
Zosterella dubia	Water star-grass	6	1	6

N 7 Mean C 4.71 Floristic Quality Index (FQI) 12.47

Species	Common Name	Coefficient of Conservatism C	Present	Coefficient of Conservatism C
Ceratophyllum demersum	Coontail	3	1	3
Chara	Muskgrasses	7	1	7
Elodea canadensis	Common waterweed	3	1	3
Elodea nuttallii	Slender waterweed	7	0	0
Lemna minor	Small duckweed	5	1	5
Lemna trisulca	Forked Duckweed	6	1	6
Myriophyllum sibericum	Northern water-milfoil	7	0	0
Najas flexilis	Bushy pondweed	6	1	6
Nuphar variegata	Spatterdock	6	1	6
Nymphaea odorata	White water lily	6	0	0
Sparganium eurycarpum	Common bur-reed	5	0	0
Stuckenia pectinata	Sago pondweed	3	1	3
Typha latifolia	Broad-leaved cattail	1	0	0
Zosterella dubia	Water star-grass	6	1	6

Mean C 5.00 Floristic Quality Index (FQI) 15.00

Species	Common Name	Coefficient of Conservatism C	Present	Coefficient of Conservatism C
Ceratophyllum demersum	Coontail	3	1	3
Chara	Muskgrasses	7	1	7
Elodea canadensis	Common waterweed	3	1	3
Elodea nuttallii	Slender waterweed	7	0	0
Lemna minor	Small duckweed	5	1	5
Lemna trisulca	Forked Duckweed	6	1	6
Myriophyllum sibericum	Northern water-milfoil	7	1	7
Najas flexilis	Bushy pondweed	6	0	0
Nuphar variegata	Spatterdock	6	1	6
Nymphaea odorata	White water lily	6	1	6
Sparganium eurycarpum	Common bur-reed	5	0	0
Stuckenia pectinata	Sago pondweed	3	1	3
Typha latifolia	Broad-leaved cattail	1	0	0
Zosterella dubia	Water star-grass	6	0	0

N 9 Mean C 5.11 Floristic Quality Index (FQI) 15.33

Species	Common Name	Coefficient of Conservatism C	Present	Coefficient of Conservatism C
Ceratophyllum demersum	Coontail	3	1	3
Chara	Muskgrasses	7	1	7
Elodea canadensis	Common waterweed	3	1	3
Elodea nuttallii	Slender waterweed	7	1	7
Lemna minor	Small duckweed	5	1	5
Lemna trisulca	Forked Duckweed	6	1	6
Myriophyllum sibericum	Northern water-milfoil	7	1	7
Najas flexilis	Bushy pondweed	6	1	6
Nuphar variegata	Spatterdock	6	1	6
Nymphaea odorata	White water lily	6	1	6
Sparganium eurycarpum	Common bur-reed	5	0	0
Stuckenia pectinata	Sago pondweed	3	1	3
Typha latifolia	Broad-leaved cattail	1	0	0
Zosterella dubia	Water star-grass	6	0	0

N 11 Mean C 5.36 Floristic Quality Index (FQI) 17.79

June 30, 2009				
Species	Common Name	Coefficient of Conservatism C	Present	Coefficient of Conservatism C
Ceratophyllum demersum	Coontail	3	1	3
Chara	Muskgrasses	7	1	7
Elodea canadensis	Common waterweed	3	1	3
Elodea nuttallii	Slender waterweed	7	0	0
Lemna minor	Small duckweed	5	1	5
Lemna trisulca	Forked Duckweed	6	1	6
Myriophyllum sibericum	Northern water-milfoil	7	1	7
Najas flexilis	Bushy pondweed	6	1	6
Nuphar variegata	Spatterdock	6	1	6
Nymphaea odorata	White water lily	6	1	6
Sparganium eurycarpum	Common bur-reed	5	1	5
Stuckenia pectinata	Sago pondweed	3	1	3
Typha latifolia	Broad-leaved cattail	1	1	1
Zosterella dubia	Water star-grass	6	1	6

N 13 Mean C 4.92 Floristic Quality Index (FQI) 17.75

Species	Common Name	Coefficient of Conservatism C	Present	Coefficient of Conservatism C
Ceratophyllum demersum	Coontail	3	1	3
Chara	Muskgrasses	7	1	7
Elodea canadensis	Common waterweed	3	1	3
Elodea nuttallii	Slender waterweed	7	0	0
Lemna minor	Small duckweed	5	1	5
Lemna trisulca	Forked Duckweed	6	1	6
Myriophyllum sibericum	Northern water-milfoil	7	1	7
Najas flexilis	Bushy pondweed	6	1	6
Nuphar variegata	Spatterdock	6	1	6
Nymphaea odorata	White water lily	6	1	6
Sparganium eurycarpum	Common bur-reed	5	1	5
Stuckenia pectinata	Sago pondweed	3	1	3
Typha latifolia	Broad-leaved cattail	1	1	1
Zosterella dubia	Water star-grass	6	1	6

N 13 Mean C 4.92 Floristic Quality Index (FQI, 17.75

Aquatic Plant Community Statistics	June 22, 2005	July 31 and August 2, 2006	July 5 and 6, 2007	July 2, 2008	June 30, 2009	June 30, 2010
Frequency of Occurrence (Percent Vegetated Intercept Points)	67.44	73.14	53.4	56.3	62.6	58
Simpson Diversity Index	0.75	0.79	0.79	0.79	0.81	0.82
Maximum Depth of Plants (Feet)	16	20	16	15	13	15.5
Taxonomic Richness (Number Taxa)	7	11	11	13	12	12
Milfoil spp. (Frequency of Occurance in areas shallower than max depth)	46.1%	17.8%	6.2%	8.4%	30.5%	30.1%
CLP (Frequency of Occurance in areas shallower than max depth)	36.0%	2.6%	8.0%	14.2%	11.8%	16.3%
Coontail (Frequency of Occurance in areas shallower than max depth)	17.1%	45.3%	46.7%	37.9%	35.0%	37.4%
Elodea (Frequency of Occurance in areas shallower than max depth)	19.4%	66.3%	27.2%	6.8%	50.7%	48.0%

Table 10: Milfoil spp., CLP, Coontail, and Elodea Community Statistics, Little Green Lake, Green Lake County, Wisconsin

APPENDIX A

2005-2010 WDNR AQUATIC PLANT SURVEY STATISTICS

	A	В	С	D	E	F	G	Н	I	J	K	L	М	Ν	0	Р
						F	1 CT	INCOL	/		/	/	/	<u> </u>	<u> </u>	
					/	caum Fussi geon cispus	Nate	nt sibericul nt sibericul phyllun dem Chara		ntrail	/ /		ted ductives	. /	60	
							of the	icul		ntio /	1	S 18		\$ / X	ing /	´ _
						1123	AN NO	cibell	, ço		1 Sio	weet	CKM	20		
				/	/		Ç ¹⁵ /	<u>, + ~ /</u>	15UTT		Nate	AUCK-	200 /	5395 /	<u>_</u> 2	
						catur spus	atu	i jen	8 / ES	25 hill	š / "å	× /.8	40 (3t0		Nº /	· /
				ior .	2 SP	Crist	spic	In Oc	(da	due	19	1.Cax	octifie	Wate		
				(All all all all all all all all all all	willin .	neto.	um /	miller /	MUSIC /	there	minor	risur	12 P	s. 1	/ /	
		07470	20	° /	ophilano	iohy iohy	ato'	r / a		n and	i /nº	" Ke	· / 10 ⁰			
1		STATS	Totalves	NY	Poto	countinos geoncispus Myrinny	Cele	Chia	Here	nter dubie	Len	Stud	Hed duckness his pectinate Elodes	SSP .	/ ఫో	_ SQA
2	Little Green Lake	INDIVIDUAL SPECIES STATS:					·									
3	Green Lake County	Frequency of occurrence within vegetated areas (%)		0.0	53.4		25.287		0		8.046		28.736		0	
4	WBIC: 162500	Frequency of occurrence at sites shallower than maximum depth of plants		0.0	36.0		17.054		0		5.4264	1.5504	19.38		0	-
5		Relative Frequency (%)		0.0	28.3	36.2	13.4	1.5	0.0	0.0	4.3	1.2	15.2		0.0	0.0
	Survey Date:	Relative Frequency (squared)	0.25	0.0	0.1	0.1	0.02	0.00	0.00	0.00	0.00	0.00	0.02		0.00	0.00
7	06.22.2005 KW TA	Number of sites where species found		0	93	119	44	5	0	0	14	4	50	0	0	0
8		# visuals			2	7	1		1	1	1	3				
9		present (visual or collected)			present		present	present	present	present	present	present	present			
10		Average Rake Fullness (EWM, CLP only)			1.0	1.4										
11																
12		SUMMARY STATS:														
13		Total number of points sampled	272													
14		Total number of sites with vegetation	174													
15 16		Total number of sites shallower than maximum depth of plants Frequency of occurrence at sites shallower than maximum depth of plants	258 67.44													
17		Simpson Diversity Index	07.44													
18		Maximum depth of plants (ft)	16.00													
19		Number of sites sampled using rake on Rope (R)	11													
20		Number of sites sampled using rake on Pole (P)	261													
21		Average number of species per site	1.28													
22		Average number of native species per site	0.45													
23		Species Richness	7													
24		Species Richness (including visuals)	9													
25																
26		MAX DEPTH VERIFIED	16.00													

					-													
	A	В	С	D	E	F	G	Н	I	J	ĸ	L	M	N	0	P	Q	R
1		STATS	TOTAL	Setation Nyrios	E mulum spice	Jun Eurasi Joseon cristi Janen	annales ni annales ni ous alose cerato	H H BONDHERE	NAME AND	in lines dups.	Water starts	ASS JUCKNEED	ed budweed hupped	portmeed valestas.ss	a perinaa	5390 Dordan	ale riticit	A A A A A A A A A A A A A A A A A A A
	Lake Name	Little Green		Í	Í			ÍÍ					Í	Í			Í	ĺ I
	County	Green Lake																
4	WBIC	162500																
5	Survey Date	07/31 & 08/02/2006																
6		INDIVIDUAL SPECIES STATS:																
7		Frequency of occurrence within vegetated areas (%) Frequency of occurrence at sites shallower than maximum depth of plants		24.34	3.54	49.56	61.95	3.98		1.77	14.16	0.44		3.10	17.26	90.71		
8				17.80	2.59	36.25	45.31	2.91		1.29	10.36	0.32		2.27	12.62	66.34		
9		Relative Frequency (%)		9.0	1.3		22.9	1.5		0.7	5.2	0.2		1.1	6.4	33.5		
10		Relative Frequency (squared)	0.21	0.01	0.00	0.03	0.05	0.00		0.00	0.00	0.00		0.00	0.00	0.11		
11		Number of sites where species found		55	8	112	140	9		4	32	1		7	39	205		
12		Average Rake Fullness		1	2	1	2	2		1	1	1		1	1	2		
13		#visual sightings		4	2	_	2		1	7	3		1	5		1		
14		present (visual or collected)		present	present	present	present	present	present	present	present	present	present	present	present	present		
15																		
16		SUMMARY STATS:																
17		Total number of points sampled	317															
18		Total number of sites with vegetation	226															
19		Total number of sites shallower than maximum depth of plants	309															
20		Frequency of occurrence at sites shallower than maximum depth of plants	73.14															
21		Simpson Diversity Index	0.79															
22		Maximum depth of plants (ft)	20.00															
23		Number of sites sampled using rake on Rope (R)	40															
24		Number of sites sampled using rake on Pole (P)	273															
25		Average number of all species per site (shallower than max depth)	1.98															
26		Average number of all species per site (veg. sites only)	2.71															
27		Average number of native species per site (shallower than max depth)	1.42															
28		Average number of native species per site (veg. sites only)	2.43															
29		Species Richness	11															
30		Species Richness (including visuals)	13															
31																		
32																		

				_												
	A	В	С	D	E	F	G M, HOT aun Euros ogeonoris	H		J	K	L	M	N	0	<u> </u>
							140.	and the	, wee						10 ¹⁰ 50 ¹⁰ 10 ¹⁰ 8 ¹ 8 ¹ 10 ¹⁰ 10 ¹⁰	
							m.	Wate	ono		/ /	/ /	/ /	/ /	1 is 1	<u> </u>
					/	orici		\$ 1	\$ ^{\$} /						Sale Ne	,s ^o /
						sibe	1123	13,10		Coon		6	weet	merti	OUGH	
						(⁺)		C _{DI}	/ /	In.		CHW6-	NICK /	HOLE	18 ⁹	
					catu		atur	JUS'		EU E		8 ¹⁰⁰ /10	20 /3	<u>r</u> / .	50° / 50	ž /
			Totalveg	ion	SPIC	spie	CIIS		den.	250	Sman	401	cibilio	india	atern	
				tati III	un.	Mun	reton.	5 ³⁹ /	illum	SKON /	ad.	CUIICO.	um 1	Sec.	Nº /	/
			, 1eg	ophy.		m. 10	09			Nº /	n" / 2	10 15	Still Start		[%] /	
1		STATS	x d'ai	NYTHO!	MIN	ota	ciame	Cel ²¹²	charo	entre	entre	Million	MOIL CLUCKE	1000	13	10 ^A
2 Lake		Little Green	\bigwedge	Norion Norion			<u> </u>		/ 0	Lanna Lanna	/ ~	<u> </u>	so buchesed	/ •	<u>/ ~</u>	15
3 County		Green Lake														1
4 WBIC		162500														1
5 Date		7/5/2007 - 7/6/2007														(
6		INDIVIDUAL SPECIES STATS:														(
				11 11	2.26	4477	22.82	06 50	0.05	2.60		10.74	2.01	E0 24		
7 8		Frequency of occurrence within vegetated areas (%) Frequency of occurrence at sites shallower than maximum depth of plants		<u>11.41</u> 6.16	3.36 1.81	14.77 7.97	12.32	86.58 46.74	8.05 4.35	2.68		10.74 5.80	2.01	50.34 27.17		
9		Relative Frequency (%)		4.8	1.4	6.2	9.6	36.3	4.55		10.7	4.5	0.8	21.1		
10		Relative Frequency (%)	0.21	0.00	0.00	0.2	0.01	0.13		0.00	0.01	0.00	0.00	0.04		
11		Number of sites where species found	0.21	17	0.00	22	34	129	12	0.00	38	16	3	75		
12		Average Rake Fullness	1.36	1.00	1.20	1.00	1.03	1.30		1.00	1.03	1.06	1.00	1.09		
13		#visual sightings	1.30	1.00	1.20	1.00	1.05	1.50	1.42	1.00	1.05	1.00	1.00	1.09		
14		present (visual or collected)		present	nresent	present	present	present	nresent		present	present	present	present		
15		present (visual or conected)		present	present	present	present	present	present	present	present	present	present	present		. <u></u>
		EXOTICS SPECIES STATS:														
16																
17		# at surface			0	0										I
18		# within 1 ft of surface			0	0										I
19		# > 1 ft from surface			6	22										I
20		# sparse			1	0										-
21		# dense			0	0										-
22		# unknown			5	22	l									(
23		SUMMARY STATS:														()
24																
25		Total number of points sampled	312													
26		Total number of sites with vegetation	149													
27		Total number of sites shallower than maximum depth of plants	276													
28		Frequency of occurrence at sites shallower than maximum depth of plants	53.99													(
29		Simpson Diversity Index	0.79													()
30		Maximum depth of plants (ft)	16.00													(
31		Number of sites sampled using rake on Rope (R)	29 253													(
32		Number of sites sampled using rake on Pole (P)														
33		Average number of all species per site (shallower than max depth)	1.29													
34		Average number of all species per site (veg. sites only)	2.38													
35		Average number of native species per site (shallower than max depth)	<u>1.13</u> 2.12													
36		Average number of native species per site (veg. sites only)														
37		Species Richness	<u>11</u>													
38		Species Richness (including visuals)	11				1			1		1				

Survey Date: July 2, 2008

																-			
	A	В	С	D	E	F	G	H	1	J	K	L	M	N	0	P	Q	R	S
				D Ballon		/	G G G G G G G G G G G G G G	" INCO	° /							n bottlen y	, joji		
							Nate	- Shor	SUR-CONTR	/	/ /	6	/ /	/	/	/	~ mill		/
							a 1	*~~/	SUR. Control	. /	Connon water	rne ci	hoursed for the second			Sucker	ate.		
					/	1123			conte		Wat	STW60	6	Need		Lett	6	Tight	· /
							(³)	/ /		/ /	amol	Water	KWee	NUCKS	/ /	NOTE	diver	1000	/
						atur .cr	JUS' /		5 ³¹ / 5		5° ' ¹ °;	§*	Julo. Le	»° /		n' /	on /	58 ⁵⁵ /	/
			/	ion	spie	Collo		derna	2550	ansis'	Ser.	Sman	4011	/	cibitio	austry	india		
				tat.	Mun	eton.	5319	IIIII	SKOL /	nade.	Hallin.	not.	CUIC ²	/ /	um	ilist	Dect	/ /	/
		07.70	1100		n /m	39 / M	^{ov} / sð		Nº / 2º		⁽¹⁾	ⁿ 2	nº /	5	§11 [11	³¹ / 5	®' /		
1		STATS	TOPO.	NYM	poto	silame	Color.	chare	61000	1000	enti	enti	1055	Mynor	Jailas	CHUCT	8	Â	_58°
2	Lake	Little Green	í .	í Í	\sim	Ň	(/ ~	í í	/ ~	onnon vate	~ ~	<u> í</u>	~ ~			, s.	, .	<u> </u>
	County	Green Lake																	-
	WBIC	162500																	1
5	Survey Date	07/02/08																	1
6		INDIVIDUAL SPECIES STATS:																	
7		Frequency of occurrence within vegetated areas (%)		14.95	25.23	68.22	67.29	2.80	12.15	8.41	4.67	14.02	0.93	2.80	0.93	3.74			
8		Frequency of occurrence at sites shallower than maximum depth of plants		8.42	14.21	38.42		1.58	6.84	4.74		7.89	0.53	1.58	0.53	2.11			
9		Relative Frequency (%)		6.6	11.2	30.2	29.8	1.2		3.7			0.4	1.2	0.4	1.7			
10		Relative Frequency (squared)	0.21	0.00	0.01	0.09		0.00	0.00	0.00	0.00		0.00	0.00	0.00	0.00			
11		Number of sites where species found		16	27	73	72	3	13	9	5		1	3	1	4			
12		Average Rake Fullness	1.26	1.31	1.00	1.25	1.29	1.00	1.08	1.00	1.00	1.00	1.00	1.00	1.00	1.00			
13		#visual sightings		10															—
14		present (visual or collected)		present	present	present	present	present	present	present	present	present	present	present	present	present			<u> </u>
15																			
16		EXOTICS SPECIES STATS:																	
17		# at surface		18	4														
18		# within 1 ft of surface		0	0														
19		# > 1 ft from surface		8	23														
20		# sparse		2	0														
21		# dense		16	5														
22 23		# unknown		8	22														+
23		SUMMARY STATS:																	+
			400																+
25 26		Total number of points sampled Total number of sites with vegetation	198 107																+
20		Total number of sites shallower than maximum depth of plants	107																+
28		Frequency of occurrence at sites shallower than maximum depth of plants	56.32																+
29		Simpson Diversity Index	0.79																+
30		Maximum depth of plants (ft)	15.00																+
31		Number of sites sampled using rake on Rope (R)	0																1
32		Number of sites sampled using rake on Pole (P)	191																
33		Average number of all species per site (shallower than max depth)	1.27																1
34		Average number of all species per site (veg. sites only)	2.26																
35		Average number of native species per site (shallower than max depth)	1.05		-	-		-		-		-		-	-		-		
36		Average number of native species per site (veg. sites only)	1.91																
37		Species Richness	13																
38		Species Richness (including visuals)	13																

							1							-		
A	В	С	D	E	F	G	H H H H H H H H H H H H H H H H H H H		J	K	L	М	N	0	P	Q
					/	1		× /		/						/
						Note.	and an			Nate starts	/	ad buckweed	/	Londreed Conduced	/	/.
						5° × /	*° /		il /		255 /			Wate		»° /
				/	125	· / JA	» /	/ oon	· /	1.05 1.05	6	Need		6	non	
						Cille,	/		/	100°	HUNOC	AUCHA	NOTI	dwee	/ ² ²	Need
					tun.	NS -		EUT /	. /.	Not 1	3 ^{11C1}	s° / 3	m /	20r / 0	3 ⁰⁹ / 3	ier" /
		Totalveo	1.5	spic	cits		a port		, ibia	Nate stars	401	. jojijiću	- Jany	No Portueed	Nº Nº	herveed
			ta ill	Jun S.	/ ton	3190	/ III	1 toto	100		NCO.	IN SIL	(5 ⁰	Cectif.	1.8°	
		led.	° /	myn /	o ^{ge} / .	o ^{us} /	my .	MUS /	the.	mine r	ier /	M ^{ILL} IS	at in the	ia V	300 /	
1	STATS	1 A A	NIIO	antan	amer	arato	, nata.	, tero	. mino	amio	, inop	NOT SOL	UCK6		13	
-		/~~	/ N''	<u> </u>	/ tillo	<u>/ ८°</u>	<u>/ 01</u>	$/$ $^{\times}$	/ >>	<u>/~</u>	1424	× 20.	15	/ &	/ &	- sq ⁴
2 Lake	Little Green Lake															I
3 County	Green Lake															I
4 WBIC	162500															ł
5 Survey Date																ł
6	INDIVIDUAL SPECIES STATS:															
7	Frequency of occurrence within vegetated areas (%)		48.82	18.90	14.96	55.91		1.57	3.94		3.94		3.15	81.10		
8	Frequency of occurrence at sites shallower than maximum depth of plants		30.54	11.82	9.36	34.98		0.99	2.46		2.46	1.48	1.97	50.74		
9	Relative Frequency (%)		18.6	7.2	5.7	21.3		0.6	1.5		1.5		1.2	30.9		
10	Relative Frequency (squared)	0.19		0.01	0.00	0.05		0.00			0.00	0.00	0.00	0.10		
11	Number of sites where species found		62	24	19	71		2	-		5		4	103		
12	Average Rake Fullness	1.94	1.27	1.04	1.42	1.82	1.55	1.50	1.00	1.08	1.00	1.00	1.00	1.76		
13	#visual sightings		5	2	1	1		2					3	1		
14	present (visual or collected)		present	present	present	present	present	present	present	present	present	present	present	present		
15																
16	EXOTICS SPECIES STATS:															I
17	# at surface		5	1												
18	# within 1 ft of surface		27	1												
19	# > 1 ft from surface		35	24												
20	# sparse		26	4												
21	# dense		14	0												
22	# unknown		27	22												
23																
24	SUMMARY STATS:															
25	Total number of points sampled	249														
26	Total number of sites with vegetation	127														
27	Total number of sites shallower than maximum depth of plants	203														
28	Frequency of occurrence at sites shallower than maximum depth of plants	62.56														
29	Simpson Diversity Index	0.81														
30	Maximum depth of plants (ft)	13.00														
31	Number of sites sampled using rake on Rope (R)	5														I
32	Number of sites sampled using rake on Pole (P)	235														
33	Average number of all species per site (shallower than max depth)	1.64							-							I
34	Average number of all species per site (veg. sites only)	2.62														
35	Average number of native species per site (shallower than max depth)	1.22														I
36	Average number of native species per site (veg. sites only)	2.11							-							
37	Species Richness	12														
38	Species Richness (including visuals)	12							-							
39																i
40	SPECIES RICHNESS INCLUDES FIL. ALGAE															i
				I			1	1	1	1						

				-								-		-		
A	В	С	D	Е	F	G G G G G G G G G G G G G G	Н		J	K	L	M	N	0	P	Q
					/	G G G G G G G G G G G G G G G G G G G	· / Jee	. /	/		/		/		/	/
				/		, ater	TIGHT .		/ .	/	buchneed buchneed hisucarony	/ .	/	and et and a section of the section		/.
						2 m	18 /		, ,) /		25 ⁵			NOTE		s ^e /
				/	135	No / No	° /	/ on	× /	1.0	5 / 3	1000 Nee	L'err	· / ১	rdm.	· /
			/		/4 ³¹	CUILY	/	$\sum_{i=1}^{n}$		100	Wee	LICK IN	John	d'Mee	~ ⁹⁰	/
					atuni	~~~~/		sur /		Nate	aucr /	,>°° / ,	<u>,</u>	on /	3 ^{29⁻}	/
			15	cpic	o (iis	²	Jerne		bia	mal	- /40 ¹⁴	e vijicu	- End	2310		
		TOTALVER	xallo.	(IIII) SI	10n	3100	/ In	NOTO-	200	15	NON.	A SIV	/ 8 ³	ectif.	- s [.]	/
		l eq		MIL /	ost /.	ous /	malle /	MS.	ther /	nin ⁰	insu!	Mun /10		10 ⁹ / 3	e ^o	/
	STATS	AN A	iniot	, tau	mer	· /310	210	10 AND	ma	nno	ilo?	il ist	1 Ste	10	0.	1
1		/ <>	/ Mus	<u> </u>	fillo.	Par wat have been been been been been been been be	\ Ctr	/ *°	all	<u>/ v`</u>	duchueed buchueed	N/ 4201	/ 5	/ \$ [`]	/ -\$*	/ ५९
2 Lake	Little Green															
3 County	Green Lake															
4 WBIC	162500															
5 Survey Date	06/30/10															
6	INDIVIDUAL SPECIES STATS:															
7	Frequency of occurrence within vegetated areas (%)		51.75	27.97	32.17	64.34	4.20	4.90	2.80	23.78	1.40	0.70	1.40	82.52		
8	Frequency of occurrence at sites shallower than maximum depth of plants		30.08	16.26	18.70		2.44	2.85	1.63	13.82	0.81	0.41	0.81			
9	Relative Frequency (%)		17.4	9.4	10.8	21.6	1.4	1.6	0.9	8.0	0.5	0.2	0.5	27.7		
10	Relative Frequency (squared)	0.18	0.03	0.01	0.01	0.05	0.00	0.00	0.00	0.01	0.00	0.00	0.00	0.08		
11	Number of sites where species found		74	40	46	92	6	7	4	34	2	1	2	118		
12	Average Rake Fullness	1.74	1.34	1.13	1.07	1.59	1.33	1.14	1.25	1.15	1.00	1.00	1.00	1.62		
13	#visual sightings		2	1									2			
14	present (visual or collected)		present	present	present	present	present	present	present	present	present	present	present	present		
15																
16	EXOTICS SPECIES STATS:															
			00	0							-					
17	# at surface		20	4							-					
18 19	# within 1 ft of surface # > 1 ft from surface		21 35	37							-					
				37							-					
20 21	# sparse		32 17	/							-					
	# dense		27	34							-					
22	# unknown		21	34							-					
23																
24	SUMMARY STATS:															
25	Total number of sites sampled	257														
26	Total number of sites with vegetation	143														
27	Total number of sites shallower than maximum depth of plants	246														
28	Frequency of occurrence at sites shallower than maximum depth of plants	58.13														
29	Simpson Diversity Index	0.82														
30	Maximum depth of plants (ft)	15.50														
31	Number of sites sampled using rake on Rope (R)	0				<u> </u>										
32	Number of sites sampled using rake on Pole (P)	252														
33	Average number of all species per site (shallower than max depth)	1.73														
34	Average number of all species per site (veg. sites only)	2.98														
35	Average number of native species per site (shallower than max depth)	1.27														
36	Average number of native species per site (veg. sites only)	2.38														
37	Species Richness	12														
38	Species Richness (including visuals)	12														
39																
40																

APPENDIX B

2005-2010 WDNR AQUATIC PLANT SURVEY ENTRY DATA

					ite. Julie 22,	-						
	А	G H	I J K	L M	N	0	Р	Q R	S T U	V W	X Y	Z
1	Entry	Sandingpo	int conditions of the steel of	pilons) copy die positions copy die positions copy die positions copy die positions copy die positions copy die positions pilons copy die positions copy die posi	Red Rich	Jun spicature	turaian utan	Q R nition become 2200 notice the second 200 notice the second 200 not	oun 12300 un contrait denesun coontait denesun contrait denesun contrait d	esservess analytickense natrisula Forked a francisco forked a francisc	Johneed Politik Johneed Politik Jahr Sage Politik Jahr Sage Politik	5 ¹
	Little Green Lake	1 43.7	356 -88.9969 3.5 M	/ 5°/ 6° P	No les		2	1	/ * / * / *	1	<u> </u>	
	Green Lake County	2 43.73	349 -88.9969 3 M	P			2 1	1		1 1		
4	WBIC: 162500	3 43.7		P		1	1	1		1		
5		4 43.73		P			1	1		1		
	Survey Date:	5 43.73		P			1	1				
7	06.22.2005 KW TA	6 43.73	349 -88.9961 4 M	P			1	1				
8		7 43.73		Р				1				
9	Entered:	8 43.73		Р			1	1		1		
10	10.06.2005 KW			P							ļ	
11		10 43.73		P			2	1			⊢	
12		11 43.73		P			1	1				
13		12 43.73		P			2	1			·	
14		13 43.73		P P			1				·	
15 16		14 43.73 15 43.73		P P			2	1				
17				P			2	1				
18		17 43.7		NONNAVIGABLE (PLAN	S)		V					
19			324 -88.9944	NONNAVIGABLE (PLAN			V					
20		19 43.73		P	,	1						
21		20 43.73		P								
22		21 43.73	355 -88.9934 8 M	P			1					
23		22 43.73		P			2	1				
24		23 43.73		P			3	1	1	<u> </u>		
25		24 43.7		P			2	1		<u> </u>		↓]
26 27				P			2	1	V		·	
		26 43.73	318 -88.9935 3 M			V	3			V 1	·	<u> </u>
28 29		21 43.73	311-88.99352.5M374-88.99258.5M	P P		V	2			V 1	·	+
30		20 43.7		P			1					+
31				P						+ + +		
32				P						+ +		+
33		32 43.73		P			2	1		1		
·			I I							· · · · ·		

							Survey Date.									
	A	G	Н		JK	L	М	N	0	Р	Q R	S	Т	UV	W X	K Y Z
	Entry		HPINS Point	reedelection	Linesdelect	Destions		S. S.	un spiceture t	unoisti mate	un socatin x soci	eum demesur demesur	or m.contain sosses	Juba Water saros		
1		501	1		<u>/ %/ ·</u>	\$°∕ 5		NN 183	Portea	MA		140	/ v ^{ev}	/ Ler / Stu	/ 00 /	
34					4 R	Р				2					1	
35		34	43.7336		6 M	P			1	1						
36		35			5.5 M	Ρ				2				1		
37		36			5 M	Ρ			1	3	1			1	1	
38		37			4 M	Ρ				2	1			1	1	
39		38			3 M	Ρ				2	1		V	1 V	1	
40		39					NONNAVIGABLE (PLANTS)			V						
41		40			13 M	Р			1	1	1					
42		41			13 M	Ρ										
43		42	43.7362		12 M	Р				1						
44		43			12 M	Р										
45		44			9 M	Р			1	1						
46		45			9 M	Р										
47		46			7.5 M	Р			1	2				1	1	
48		47	43.733		7 M	Ρ			1		1					
49		48			5.5 M	P				2	1					
50		49		-88.9918	4.5 M	P				2	1					
51		50		-88.9918	4.5 M	P			1	V	1	-			1	
52		51	43.738		12 M	P				1						
53		52			16 M	P						-				
54		53			15 M	P										
55		54	43.7361	-88.9908	12 M	P			1	1						
56		55			15 M	P										
57		56			15 M	Р				1	1				1	
58		57			12 M	P						-				
59				-88.9909		P				1						
60		59		-88.9909						1		-				
61				-88.9909												
62				-88.9909		Р										
63				-88.9909		Р			1	1	1			1	1	
64				-88.9899	3 M	P					1					
65		64	43.7387	-88.9899	12 M	Ρ				1						

											5	~				<u> </u>
	A	G	Н	I J	KL	M	N	0	Р	Q	R	S	TU	VW	XY	<u> </u>
1	Entry	~~~~~~~~~~~~~~~~~~~~~~~~~~~~~~~~~~~~~~	noing point	onesteetonicoon onesteetonicoon onesteetonicoon onesteetonicoon onesteetonicoon onesteetonicoon onesteetonicoon onesteetonicoon onesteetonicoon onesteetonicoon onesteetonicoon onesteetonicoon onesteetonicoon onesteetonicoon onesteetonicoon onesteetonicoon onesteetonicoon onesteetonicoon onesteetonicoon onesteetonicoon onesteetonicoon onesteetonicoon onesteetonicoon onesteetonicoon onesteetonicoon onesteetonicoon onesteetonicoon onesteetonicoon onesteetonicoon onesteetonicoon onesteetonicoon onesteetonicoon onesteetonicoon onesteetonicoon onesteetonicoon onesteetonicoon onesteetonicoon onesteetonicoon onesteetonicoon onesteetonicoon onesteetonicoon onesteetonicoon onesteetonicoon onesteetonicoon onesteetonicoon onesteetonicoon onesteetonicoon onesteetonicoon onesteetonicoon onesteetonicoon onesteetonicoon onesteetonicoon onesteetonicoon onesteetonicoon onesteetonicoon onesteetonicoon onesteetonicoon onesteetonicoon onesteetonicoon onesteetonicoon onesteetonicoon onesteetonicoon onesteetonicoon onesteetonicoon onesteetonicoon onesteetonicoon onesteetonicoon onesteetonicoon onesteetonicoon onesteetonicoon onesteetonicoon onesteetonicoon onesteetonicoon onesteetonicoon onesteetonicoon onesteetonicoon onesteetonicoon onesteetonicoon onesteetonicoon onesteetonicoon onesteetonicoon onesteetonicoon onesteetonicoon onesteetonicoon onesteetonicoon onesteetonicoon onesteetonicoon onesteetonicoon onesteetonicoon onesteetonicoon onesteetonicoon onesteetonicoon onesteetonicoon onesteetonicoon onesteetonicoon onesteetonicoon onesteetonicoon onesteetonicoon onesteetonicoon onesteetonicoon onesteetonicoon onesteetonicoon onesteetonicoon onesteetonicoon onesteetonicoon onesteetonicoon onesteetonicoon onesteetonicoon onesteetonicoon onesteetonicoon onesteetonicoon onesteetonicoon onesteetonicoon onesteetonicoon onesteetonicoon onesteetonicoon onesteetonicoon onesteetonicoon onesteetonicoon onesteetonicoon onesteetonicoon onesteetonicoon onesteetonicoon onesteetonicoon onesteetonicoon onesteetonicoon onesteetonicoon onesteetonicoo	of site locations	of site october of the state of	Rector Rector	un speature bank	P Eurosiannate Bernaria Micenny	nthe sector	nt stering	denersun denersun Helefa	ses duba ninor	et star goes and hursheed and h	odes sp. Natemet	de la
66	,	65	43.738	-88.9899 15	5 M P	7 6	N. IE		<u>∕</u> №"		/ 0	<u>/ </u>	~ / ~	/ 5 / 1		
67		66		-88.9899 17	M P											
68		67			1 M P											-
69		68		-88.9899 14	1 M P											
70		69		-88.99 16	6 M R											
71		70		-88.99 17	/MR											
72		71		-88.99 15	5 M P											
73		72	43.7336	-88.99 14	1 M P											
74		73	43.733	-88.99 12	2 M P											
75		74		-88.99 9.5	5 M P			1								
76		75		-88.99 9	M P			1							1	_
77		76		-88.99 6.5	5 M P			1	1							
78		77			S P				1							
79		78			ISP MR											
80 81		79 80			M R	DEEP										
82		81		-88.9891		DEEP										-
83		82		-88.9891		DEEP										
84		83		-88.9891		DEEP										+
85		84				DEEP										
86		85				DEEP										
87		86	43.7342	-88.9891		DEEP										
88		87	43.7336	-88.9891 15	5 M P											
89		88		-88.9891 13	BM P											
90		89	43.7323	-88.9891 11	IM P				1							
91				-88.9892 10	M P				1							_
92					BM P			1	1							
93				-88.9881 1.5	S P			1	1	1		V			1	_
94				-88.9881 6	S P											
95					5 M R											
96					M R											<u> </u>
97		96	43.7386	-88.9882		DEEP										

								Survey Date.	,										
	A	G	Н		JI	< L	N	1	N	0	Р	Q	R S	Т	U	VV	/ X	Y	Z
1	Entry	and	Ing point	needeedtoniude	Inesteel Contraction	s location sonic cop	ad site locations ad site locations ad site locations and the location of the location singled notified the location of the location of the location of the location of the location of the location of the location of the location of the location of the location of the location of the lo	e P or the IDE	Micon Mi	un spicatures	tursion visions .	united poor	R S	L ³ or sun conta sun conta	alune mar	st start starts and buckweet	pedinal SP.	o portuged	~
98	,	97	43.738	-88.9882		$\sqrt{2}$	DEEP										<u> </u>		
90				-88.9882			DEEP												
100			43.7368	-88.9882			DEEP												
101			43.7361	-88.9882			DEEP												
102							DEEP												
103				-88.9882			DEEP												
104							DEEP												
105				-88.9883			DEEP												
106				-88.9883	14 M	Р													
107				-88.9883	12 M	Р													
108				-88.9883	10 M	Р				1									
109			43.7311	-88.9883	8 M	Р				1	V						1		
110			43.7305	-88.9883	4 M	Р				1	1								
111					2.5 S	Р					1		1				1		
112			43.7412	-88.9873	9.5 S	Ρ				1									
113					16 M	Р					1	<mark>.</mark>							
114			43.7399	-88.9873	17 M	Ρ													
115					17 M	R													
116							DEEP												
117				-88.9873			DEEP												
118				-88.9873			DEEP					_							
119			43.7367	-88.9873			DEEP												
120				-88.9873			DEEP					_							
121			43.7355	-88.9873			DEEP					_							
122				-88.9874			DEEP					-							
123		122 4	43.7342	-88.9874			DEEP					_							
124				-88.9874		_	DEEP					-							
125				-88.9874								-							
126				-88.9874								-	<u> </u>	_	4				
127				-88.9874						1		_		_	1				
128				-88.9874		Р				1		<u></u>		_					
129		128 4	43.7304	-88.9874	3 S	Р				1	2	<u> </u>							

								Survey Date.	,									
	A	G	Н		J	Κ	L	М	Ν	0	Р	Q R	S	Т	UV	W	Х	Y Z
1	Entry		HPH-Spirit	needeectori	Inesde -	sie of	Stimes - COPY	a section of the part of the p	Miconet .	un sicaun s	unsish water	Q R	a huse	ot h,conteil h,sssssad	1.15 ²⁰ ,102 ¹⁰ ,576 ¹¹ ,576 ¹	tokenia petiti	1,000 - 1,000 - 1,000 - 1,000 - 1,000 - 1,000 - 1,000 - 1,000 - 1,000 - 1,000 - 1,000 - 1,000 - 1,000 - 1,000 - 1,000 - 1,000 - 1,000 - 1,000 - 1,000 - 1,000 - 1,000 - 1,000 - 1,000 - 1,000 - 1,000 - 1,000 - 1,000 - 1,000 - 1,000 - 1,000 - 1,000 - 1,000 - 1,000 - 1,000 - 1,000 - 1,000 - 1,000 - 1,000 - 1,000 - 1,000 - 1,000 - 1,000 - 1,000 - 1,000 - 1,000 - 1,000 - 1,000 - 1,000 - 1,000 - 1,000 - 1,000 - 1,000 - 1,000 - 1,000 - 1,000 - 1,000 - 1,000 - 1,000 - 1,000 - 1,000 - 1,000 - 1,000 - 1,000 - 1,000 - 1,000 - 1,000 - 1,000 - 1,000 - 1,000 - 1,000 - 1,000 - 1,000 - 1,000 - 1,000 - 1,000 - 1,000 - 1,000 - 1,000 - 1,000 - 1,000 - 1,000 - 1,000 - 1,000 - 1,000 - 1,000 - 1,000 - 1,000 - 1,000 - 1,000 - 1,000 - 1,000 - 1,000 - 1,000 - 1,000 - 1,000 - 1,000 - 1,000 - 1,000 - 1,000 - 1,000 - 1,000 - 1,000 - 1,000 - 1,000 - 1,000 - 1,000 - 1,000 - 1,000 - 1,000 - 1,000 - 1,000 - 1,000 - 1,000 - 1,000 - 1,000 - 1,000 - 1,000 - 1,000 - 1,000 - 1,000 - 1,000 - 1,000 - 1,000 - 1,000 - 1,000 - 1,000 - 1,000 - 1,000 - 1,000 - 1,000 - 1,000 - 1,000 - 1,000 - 1,000 - 1,000 - 1,000 - 1,000 - 1,000 - 1,000 - 1,000 - 1,000 - 1,000 - 1,000 - 1,000 - 1,000 - 1,000 - 1,000 - 1,000 - 1,000 - 1,000 - 1,000 - 1,000 - 1,000 - 1,000 - 1,000 - 1,000 - 1,000 - 1,000 - 1,000 - 1,000 - 1,000 - 1,000 - 1,000 - 1,000 - 1,000 - 1,000 - 1,000 - 1,000 - 1,000 - 1,000 - 1,000 - 1,000 - 1,000 - 1,000 - 1,000 - 1,000 - 1,000 - 1,000 - 1,000 - 1,000 - 1,000 - 1,000 - 1,000 - 1,000 - 1,000 - 1,000 - 1,000 - 1,000 - 1,000 - 1,000 - 1,000 - 1,000 - 1,000 - 1,000 - 1,000 - 1,000 - 1,000 - 1,000 - 1,000 - 1,000 - 1,000 - 1,000 - 1,000 - 1,000 - 1,000 - 1,000 - 1,000 - 1,000 - 1,000 - 1,000 - 1,000 - 1,000 - 1,000 - 1,000 - 1,000 - 1,000 - 1,000 - 1,000 - 1,000 - 1,000 - 1,000 - 1,000 - 1,000 - 1,000 - 1,000 - 1,000 - 1,000 - 1,000 - 1,000 - 1,000 - 1,000 - 1,000 - 1,000 - 1,000 - 1,000 - 1,000 - 1,000 - 1,000 - 1,000 - 1,000 - 1,000 - 1,000 - 1,000 - 1,000 - 1,000 - 1,000 - 1,000 - 1,000 - 1,000 - 1,000 - 1,000 - 1,000 - 1,000 - 1,000 - 1,000 - 1,000	ponomeed lenneed
_		120	/ V 42 7410		9		<u>/ 9</u> P		No les	/ Y ⁻ %-	N ¹		/ ₹`		/ \ / 3			
130 131		129 130		-88.9864 -88.9864	9 15	5 M	Р Р				1							
132		130	43.7411	-88.9864	15	IVI	Г	DEEP			I							
133		132	43.7399	-88.9864				DEEP										
134		133						DEEP										
135		134	43.7386					DEEP										
136		135	43.738	-88.9864				DEEP										
137		136						DEEP										
138		137	43.7367	-88.9865				DEEP										
139		138		-88.9865				DEEP										
140		139		-88.9865				DEEP										
141		140		-88.9865				DEEP										
142		141	43.7342	-88.9865				DEEP										
143		142	43.7336					DEEP										
144		143	43.733	-88.9865	14	M	Р											
145		144	43.7323	-88.9865	14		Р											
146		145	43.7317	-88.9865	13		Р			1								
147		146		-88.9866	9	М	Р			1	2					1		
148		147	43.7304		5	S	Р				3	1						
149		148		-88.9866	3	S	Р			1	2					1		
150		149		-88.9855				TEMPORARY OBSTACLE										
151		150	43.7437	-88.9855	3		Р				1							
152		151	43.743	-88.9855	2.5		Р					1						
153		152		-88.9855	7.5		P			1	1					1		
154		153			14		P											
155				-88.9855	16	М	P											
156				-88.9855				DEEP										
157				-88.9855				DEEP										
158				-88.9855				DEEP										
159				-88.9856				DEEP										
160		159		-88.9856				DEEP										
161		160	43.7374	-88.9856				DEEP										

							Survey Date.	• • • • • = =, =										
	A	G	Н		JK	L	М	Ν	0	Р	Q	R	S	Т	UV	W	Х	Y Z
1	Entry		Ping Point	need alectronic	Leed as a string	Deallone of the copy	of site for the second	Million Million	un solestin s	Eurosian Marse	runol per	ont 230	a huses	55555 85555 8111818	ubia Mater starts	ses diversed	Solution of the second	ponomeed lenneed
_		50		/ v ^{o.}	<u>/ </u>	2/9	°/ c ^{0.}	NN 160	R0. 60	MA	<u> </u>	<u> </u>	/ 4°	$\sum \sqrt{2}$	/ \0" / 5"	160		
162							DEEP											
163		162	43.7361	-88.9856			DEEP											
164		163	43.7355	-88.9856			DEEP											
165		164	43.7348	-88.9856			DEEP											
166 167		165 166		-88.9856 -88.9856			DEEP DEEP											
168		167	43.7329	-88.9857			DEEP											
169		168		-88.9857	16 M	Р												
170		169	43.7317	-88.9857	12 M	P												
171		170	43.7311	-88.9857	8 M	P			1									
172		171	43.7304	-88.9857	6.5 M	P			2	1								
173		172	43.7298	-88.9857	5 M	P			1	3						1		
174		173	43.7443	-88.9846	5 M	Р				2								
175		174	43.7437	-88.9846	5 M 7 M	Р			1	1								
176		175	43.743	-88.9846	9.5 M	Р			1									
177		176	43.7424	-88.9846	13 M	Ρ												
178		177	43.7418	-88.9846	15 M	Ρ												
179		178	43.7411	-88.9846	15 M	Ρ												
180		179	43.7405	-88.9847	15 M	Ρ												
181		180	43.7399	-88.9847	17 M	R												
182		181	43.7392	-88.9847			DEEP											
183		182	43.7386	-88.9847			DEEP											
184		183	43.738	-88.9847			DEEP											
185		184	43.7374	-88.9847			DEEP											
186		185	43.7367	-88.9847			DEEP											
187				-88.9847			DEEP											
188				-88.9847			DEEP											
189				-88.9848		-	DEEP											
190				-88.9848			DEEP											
191				-88.9848			DEEP											
192				-88.9848			DEEP											
193		192	43.7323	-88.9848	15 M	Ρ												

	-						-	Date. June 22, 2									
	A	G	Н	I	J	K L	М	N	0	Р	Q R	S	Т	UV	W	Х	Y Z
1	Entry	Sarphir	aport	eed aestronic	Leon de la constante	ste brailor	and site of the set of	PLACE P	un spicature bank post spicature	eurosian vater	Q R nition become 2200 notice the second 200 notice the second 200 not	oun Janessun Jahren Jah	or n.Control sesses	Anno sea sange	55 hureed a contraction tools	53 5 5	pondueed .
194	-	193 43	× 3.7317 ·	-88.9848	12 N	<u>√/~</u> Л Р			1	Z (V					$\int $	/	
195				-88.9848	8.5 N	л г Л Р			1	1							
196				-88.9848	8 1				1	1							
197				-88.9848	5 N				<u> </u>	1	1				1		
198				-88.9837	6.5 N					1	1						
199				-88.9837	8 N				1	1	1						
200				-88.9837	9.5 N				1								
201		200 43	3.7424 ·	-88.9838	11 N				1	1							
202				-88.9838	12 N	ΛP											
203				-88.9838	14 N					1							
204				-88.9838	15 N												
205				-88.9838	17 N	Л Р											
206				-88.9838			DEEP										
207				-88.9838			DEEP										
208				-88.9838			DEEP										
209 210				-88.9838 -88.9839			DEEP DEEP										
211				-88.9839			DEEP										
212			3.7355 ·	-88.9839			DEEP										
213				-88.9839			DEEP										
214				-88.9839			DEEP										
215				-88.9839			DEEP										
216				-88.9839	16 N	Л Р											
217				-88.9839	15 N										1		
				-88.9839	10 N				1								
218 219				-88.9839						1							
220		219 43	3.7304	-88.984	4 5	S P				1							
221		220 43	3.7443 ·	-88.9829	6 N	ΛP				1							
222				-88.9829					1								
223				-88.9829					1	1							
224				-88.9829					1								
225		224 43	3.7417 ·	-88.9829	12 N	ΛP									1		

							Sulvey Date.									
	A	G	Н		JK	L	M	N	0	Р	Q R	S T	UV	W	Х	Y Z
1	Entry	Ť	phis point Latitude		Lined electronic and a sector	ocation niccopy	of site or shore he not sister of the open of the site	Miconol	un spicature s bank	unsian water	Q R	eun denessun.contai denessun.contai heresun.contai	Juba Water Start S	55 huneed to read	2004 10 10 10 10 10 10 10 10 10 10 10 10 10	o pondueed
_		<u> </u>			10 R) / S		No les	/ Y ⁻ %-			/ * / \-	/ * / 3			
226 227	7	225 226	43.7411 43.7405	-88.9829 -88.9829	10 R 15 M	P										
228		220	43.7399		16 M	P										
229		228	43.7399			F	DEEP									
230		229	43.7386				DEEP									
231		230	43.738	-88.983			DEEP									
232		231	43.7373	-88.983			DEEP									
233		232	43.7367	-88.983			DEEP									
234		233	43.7361	-88.983			DEEP									
235	i	234	43.7354	-88.983			DEEP									
236	5	235	43.7348	-88.983			DEEP									
237	,	236	43.7342	-88.983			DEEP									
238	5	237	43.7336	-88.983	17 M	Ρ										
239		238	43.7329	-88.983	17 M	Ρ										
240		239	43.7323	-88.9831	14 M	Р										
241		240	43.7317	-88.9831	8 M	Ρ			1					1		
242		241	43.7443	-88.982	5 M	Ρ				1						
243		242	43.7436	-88.982	7 M	Ρ				1						
244		243	43.743	-88.982	9 M	Ρ			1	1						
245		244	43.7424	-88.982	9.5 M	Ρ			1		1					
246		245	43.7417	-88.982	6.5 R	Ρ										
247		246	43.7411	-88.982	8 R	Ρ										
248		247	43.7405	-88.982	14 M	Ρ										
249		248	43.7399	-88.9821	16 M	Ρ										
250		249				_	DEEP									
251				-88.9821		_	DEEP									
252		251		-88.9821		_	DEEP									
253				-88.9821		_	DEEP									
254				-88.9821		_	DEEP									
255				-88.9821		_	DEEP									
256				-88.9821			DEEP									
257		256	43.7348	-88.9821			DEEP									

							ale. June 22, 2							
	A	G	Н	I J	K L	М	N	0	Р	Q R	S -	ΓUV	W	X Y Z
		•		•	Not site ocaio		RODE CONTRACT	un spisstur	Eurosian voser	unseten Astern	NINARS CONTRACTOR	ontal ontal ena oblia Materstandou ena oblia Materstandou Lenna minor Smallou Lenna minor Smallou		
1	Entry	an	PHIL STITUOU	mojille	Str. Shine	and anne	wriophy	e bis otanou	e bie wriophy	celator cha	a jeterali	anna. anna tu	cker, lodeg	
<u> </u>		50		/ 🌾 / 〈	$\sqrt{\sqrt{\sqrt{2}}}$	ゔ / ℃	W, 160	<u> </u>	N ^N		<u>/ ~ / `</u>	~ / ~ / 5"	<u>/ Ÿ /</u>	
258					6 M R									
259		258	43.7335		6 M P				1					
260 261		259	43.7329		0 R P									
261		260	43.7436		5 M P				2	1			1	
262		261	43.743		8 M P			1						
263		262	43.7424		9 M P			1						
264		263	43.7417		0 M P									
265		264	43.7411		4 M P									
266		265	43.7405	-88.9812 1	5 M P								1	
267			43.7398		5 M R									
268		267	43.7392		6 M R	0550								
269		268	43.7386	-88.9812		DEEP								
270		269	43.738	-88.9812		DEEP								
271		270	43.7373	-88.9812		DEEP								
272		271	43.7367	-88.9812		DEEP								
273		272	43.7361	-88.9813		DEEP								
274		273	43.7354	-88.9813		DEEP								
275		274	43.7348		7 M P									
276		275	43.7342		6 M P				1	1				
277		276	43.7335		4 M P				1				+	
278		277	43.7436		4 M P			1	V				+	
279		278	43.743		5 M P			1	1					
280		279	43.7424		5 S P			1	1			1	+	
281		280	43.7417		1 S P			1						
282		281	43.7411		4 M P									
283	<u>.</u>			-88.9803 1	4 M P	2552								
284		283	43.7398	-88.9803		DEEP								
285 286				-88.9803		DEEP								
286				-88.9803		DEEP								
287				-88.9804		DEEP								
288				-88.9804		DEEP								
289		288	43.7367	-88.9804		DEEP								

								Survey Date.	,										
	A	G	Н		J	K L	Ν	Λ	N	0	Р	Q	R	S	Т	U V	W	X Y	Z
			Ping Point	ine dectoring	, copy of	site locations settonic copy of a the location of the set in the location of the set	selocations) selocations) selocations international and the of selocation of the office of selocation of the office of the office of selocation of the office of the office of the office of selocation of the office of the office of the office of selocation of the office office of the office offic	St. Politike IDP	L Miceon	un shotun	Eurasian water	Sun alega	untsilen	Jun	Coontail 5585 aubie anthera aubie	Water starts	stand to the stand of the stand		
1	Entry	25	IP. atitit	ongi			omn		WioPar	e otania	Ne Ninop	Cell	at chat	1 Jeter	enni	entre cti	or flog	\$°	
200		200	/ V 42 7264	-88.9804		<u>, ^ , ~ , ~ ,</u>	EEP		W. 182	∠ <u>₹</u> <u>8</u> °			/ U [.]			v / 5'	/ V	<u> </u>	
290 291		289 290		-88.9804	16 1	M P	EEP												
292		290	43.7348	-88.9804	15							1							
293		291	43.7342	-88.9804	14														
294		292			7	R P													
295		294	43.7436		4.5	V P				1	1	V					1		
296		295	43.743	-88.9794	7						1						· ·		
297		296		-88.9794	91	M P				1									
298		297	43.7417	-88.9794	10					1									
299		298			12														
300		299		-88.9794	13 I														
301		300		-88.9795	13 I														
302		301	43.7392	-88.9795	16 I														
303		302	43.7386		15 I														
304		303			15 I														
305		304	43.7373	-88.9795	16 I	M P					1	l							
306		305		-88.9795	15 I														
307		306	43.736	-88.9795	15 I												1		
308		307	43.7354		15 I														
309		308		-88.9795	12 \$	S P													
310		309	43.7342		3 I	R P													
311		310	43.743	-88.9785	6						2	2							
312		311	43.7423		8						1								
313		312	43.7417	-88.9786	9.5 I					1	1	l							
314		313	43.7411	-88.9786	10 I	M P													
315 316				-88.9786	11 I														
316				-88.9786						1									
317				-88.9786															
318				-88.9786							1								
319				-88.9786															
320 321		319	43.7373	-88.9786	15 I							_							
321		320	43.7367	-88.9786	14 I	M P													

	A	G	Н	I J	K L	N	1	N	0	Р	Q	R	S I	- U	V	W	X Y	Z
							,	IN		Г	Q Q	N	5	0	v			<u></u>
1	Entry	8101	no point Laitude	Bed alectronic copy	detronic copy c	selinentype (Menus selinentype (Menus selinentype (Menus selinentype (Menus selinentype)	e P ot ate the	N NICONNI	un sicature blank	tursiennes eonoisus :	nited por	nt sterier	an Leepin	enna ninor en autoa ninor	s sarahar	55 Hoted	Johneed Poloneed	50 ¹
322	,	321	43.736	-88.9786 14	M P	/ 6						<u> </u>	//	<u>v / v</u>	/ 5			
323				-88.9787 13	M P					1								
324				-88.9787 9.5						<u> </u>						1		-
325					S P				V	1	1					•		
326					M P				-		-					1		
327				-88.9777 8.5														
328		327 4		-88.9777 9.5						1						1		
329				-88.9777 10					1									
330			3.7398	-88.9777 11														
331				-88.9777 12					1									
332					M P													
333				-88.9777 13														
334				-88.9778 13														
335				-88.9778 13						1								
336				-88.9778 12					1									
337 338				-88.9778 11					1	1				1				
339				-88.9778 8 -88.9768 3	S P S P					1				- 1		1		
340				-88.9768 7.5	M P					1						1		+
341					M P				1	<u> </u>						1		<u> </u>
342				-88.9768 8.5					1		1							
343					M P				1		· ·							+
344				-88.9769 10					1									
345				-88.9769 12					1	1						1		
346				-88.9769 11					1									
347				-88.9769 11					1					1				
348		347 4	3.7367	-88.9769 11	M P				1									
349		348	43.736	-88.9769 11	M P				2	1								
350		349 4	3.7354	-88.9769 9.5	S P				1	1								
351		350 4	3.7348	-88.9769 8	M P				1									
352			3.7411		M P					V						1		
353		352 4	3.7404	-88.976 7	M P				1							1		

	A	G H I J K L	M N	0 P	Q R S T	UVW	X Y Z
			Callons Land Care and	O P Date of the second of the second	al Record 1,23 of 1,23		
		5800100 0010 00000 00000 000000000000000	cations in the pole of a case one Bi				
		5800000 00000 0000000000000000000000000			and a star		
		ation	colle and se		Aer econ		
		h ^{co} ie ⁿ		ritte	on offer	.	
		site dist	A STAT	A STATION AND A	ed pontweet	al dubie, Nater start gass dubie, Nater star	354188d 354188d a 58-1-10 a 59-1-10 a 59-10 a 59-1
		No Con	The BO	anwo	t port icum coont	at and a start of a st	weet man
		SCOX SICO	Children Chi	Itasia W	eat sibert int,	tel St HWet HU	<u>* / 8 / / </u>
		ront stro	. 18 × 2	mittur Currs	A PREVIDE	War Buc Ledo	
		AND	× ×	icatuli icpus i	caturi denti 2550	upia crian form	ato tern
		in con con		a spie an on si	spit unn start of	or of singer beca	Nº0
		5300 Lainde Level and Level Level Dept Contract 5300 CM	e ate	ant opto ant willing	only Mus onthe	mille trist miat	st.
1	Entry	not itus note strange	n ^{me}	pre tamose pre moples	alator hala atera	nno mno ucke ode	°/
1		<u>/ \$^ / \$^ / \$^ / \$^ / \$^ / \$^ / \$</u>	10 68 1	60, 163, MM.	<u></u>	<u>/v⁶/S^{tv}/t⁰</u>	/
354 355		353 43.7398 -88.976 7 M P					
355		354 43.7392 -88.976 7.5 M P		1 1		1	
356		355 43.7385 -88.976 9 M P		1 1			
357		356 43.7379 -88.976 10 M P		1 1			
358		357 43.7373 -88.976 8.5 M P		1 1		1	
359		358 43.7366 -88.976 9 M P					
360 361		359 43.736 -88.976 9 M P 360 43.7354 -88.9761 9 M P					
362		360 43.7334 -66.3761 9 Mi P 361 43.7348 -88.9761 7 S P		1 1			
363		361 43.7348 -88.9761 7 5 P 362 43.7341 -88.9761 5 M P					
364		363 43.7398 -88.9751 3.5 S P		1	1	1	
365		364 43.7392 -88.9751 6 M P		1 1	1	1	
366		365 43.7385 -88.9751 7 M P		1 1		1	
367		366 43.736 -88.9752 7 S P		1 2	1	1	
368		367 43.7354 -88.9752 7 M P		2			
369		368 43.7347 -88.9752 6 M P		1 1			
370		369 43.7341 -88.9752 5 M P		1 2		1	
371		370 43.7335 -88.9752 4 M P		2		1 1	
372		371 43.7354 -88.9743 6 M P		1 2	1		
373		372 43.7347 -88.9743 6 M P		1 2		1	
374		373 43.7341 -88.9743 5 M P		3			
375		374 43.7335 -88.9743 4 M P		1			
376		375 43.7354 -88.9734 5 S P		2	1	1	
377		376 43.7347 -88.9735 5 R P		1 1		1	
378		377 43.7341 -88.9735 4 S P		1 2		1	

_								<u> </u>													
	А		J	K	L	M N	0	Р	Q	R	S	Т	U V	W	Х	Y	Z	AA A	B A	C AD	AE AF
					/	t site locations	a site loaitons	SS SON	12 400 K	Si	/	18th	intoil oneed			15	3				Se la
				noing point Latitude It	sed alectronic c	ppt determined	nan-solmento	entrove poe		onylum spi	catum Euro	sar water	Hol A portuges Daylun demos	sun contai	uba wate	a trisulca	ss heed to heed hupper hupper hupper	Nones Nondrae	paterdock paterdock	539 porton 539 porton 100 58. 148 1008 58. 1	a trifford and a star a
1	Entry		2	TTY Still	(or us	/ Seg. / Sol	Carrie Co	n.	NYTIC	, pota	. ane	Ceto	Char 1	ste. / err	· / em	Najo	JUPI	GUUCY /	MIN	100° / 0°	
	Lake Name	Little Creen	1	42 72557	-88.99691	2.5 M	P				1				1	<u> </u>		<u> </u>		1	<u> </u>
		Little Green	1			2.5 11	P		_					V							
	County	Green Lake	2		-88.99692	3 M	P		4	V	2	2		V	1					2	
	WBIC	162500	3		-88.99693	2 M	•		1	V	1	2		V	1					2	
	Date of Survey	07/31 & 08/02/2006	4		-88.99603	3 M	P				1	2		V						2	
	field workers names	Jen Hauxwell	5		-88.99604	4 M	Р				1	2			1		V			2	
-	field workers names	Tim Asplund	6		-88.99605	3.5 M	Р		1			2			1					2	
	field workers names	Scott Van Egeren	7		-88.99606	2 M	Р		1		1	2		1	1					2	
9			8	43.73618	-88.99516	4.5 M	Р					3		V						1	
10			9	43.73555	-88.99517	5.5 M	Р		V		1	3		1					1	3	
11			10	43.73492	-88.99518	4.5 M	Р		V			3			1				1	1	
12			11	43.73429	-88.99519	2.5 M	Р			1	1	3	1		1		V		1	1	
13			12	43.73681	-88.99428	4.5 M	Р				1	3			1					2	
14			13	43.73618	-88.99429	8 M	Р				1									1	
15			14	43.73555		6 M	Р		1		2	3			1					1	
16			15		-88.99431	4.5 M	P		1		- 1	3			1					1	
17			16		-88.99432	2.5 M	P				. 1	2			2					2	
18			17		-88.99434	3.5 M	P		_	2	1	1			1					2	+
19			18		-88.99436	3 M	P			2	1	2			1			1		2	+
20			19		-88.99341	7.5 M	P			v 2	2	1			1					3	
			-				P			2	2									3	
21			20		-88.99342	13.5 M	P		_		4	1								-	
22			21		-88.99343	7.5 M	P				1	3	-							2	+
23			22		-88.99344	4.5 M	•		2		1	2	3		1					1	
24			23		-88.99347	3.5 M	P				1	2			2					2	
25			24		-88.99348	4.5 M	P			1		3			1					2	
26			25		-88.99349	4 M	P				1	2		_	1					2	
27			26			3.5 M	P					1		-	1			1		1	
28			27		-88.99351	1.5 M	P		1		1	1		1	2					2	
29			28		-88.99253	6.5 M	P				1	3		_	1					2	
30			29		-88.99254	10 M	P		1		1	1								2	
31			30		-88.99255	12.5 M	Р				1	1								1	
32			31		-88.99256	7 M	Р		1		1	2								2	
33			32		-88.99258	5 M	P		2			3			1						
34			33		-88.99259	2 R	P														
35			34	43.73364	-88.9926	5 M	Р		2			3			1					1	
36					-88.99261	4.5 M	P					2			1	Τ			1	3	
37			36	43.73238	-88.99262	4.5 M	Р				1	3			1				2	2	
38			37	43.73175	-88.99263	3.5 M	Р					3			1				1	2	
39					-88.99264	2 M	P			1	1	1			1			1		2	
40					-88.99265	2 M	P								V				V		
41					-88.99166	11 M	P				1								1	2	+ + +
42					-88.99167	16	P				- '									-	+ + +
43					-88.99168	11 M	P		1		1	1								1	+ + +
43			42		-88.9917		P		1		1	2		1						-	+ + +
44		I	43	43./3052	-00.9917	12.5 M	Г					2		1							

A	I J K	L M N	0	Р	Q	R	S T U	V W	X Y	Z AA	AB	AC AD	AE AF
				ABONE COMPANY AND							/	_/_/	
					×								
		reedeetone copy die octore		steres and see	/ %° /	~ /	/		/ / /	/ / /	· /	· / /	/ / /
		ane ane	`` _	inon's	~ / ¢	D. /							
		ca ^{til}		2 ³¹ / 2 ¹⁰	`/_se`			. / /			/		
		e lou	1.00				riffo			5//	· /	· / /	`~ / /
		L Sile	A St		8 /			Sweet 2		8 / ~			³⁰ / /
			٩,		/		aun tursen seen of	Jos ^{need} Jun Unistrasses Jos Niesen Conte	ubie Mass server ubie Mass server ubie mine snaluur tenne treuts	Streed Bickneed Bickn	<u>_</u> &_	2	
				MIT OF			sial eat			Nee Star >	wee/	1000 500 00 100 1000 500 00 100 1000 500 00 100 1000 50 1000 50 1000 50 1000 50 1000 50 1000 50 1000 100 1000 1000 1000 100 1000 1000 1000 100000000	mill
		artic corrie		Se' So'			ENE MY	GUM	NOTO NI	× 180 80	' / xº		
		ctio. Jech	/ /	X ^{XX} X ^Q			um't sit	mer ces		Me NY	/ s?" /	No. No	, or the
		1 2° 1 2°		Net St.			call isput	6	upie Sme	40 / and / a	@`/*	nat co. I	Jaie /
	3. Stroking Solid	Sec Nes	/ edi			A SY		un (240) (0)			/ opece	m ** ·	
	Sec. 20	(h) '80' (h)	Nº /	atte ate		WILL	det ous AN	Mur nthe	mil. trise	ret var	niar	mill sp.	/ / /
Entry	outility itild	CONTRACTION OF CONTRACT	No / N	gie / nne	ior	A. A	10 ³ nemi ator	ala velar	na ma	as'i ona' ok	⁶¹ / ¹⁰	R Ash A	1. 1.
₁ Entry	sall all	Voli Der Dou	/ 5 ³¹	COL.	MM	Pole	illatt Cert C	the there the	101, Mai	NUP Stur	NH.	160 / 50	/ \$ ^{\$} / \$
45	44 43.7348	9 -88.99171 8.5 M	Р		2		1 1					2	
46	45 43.7342	6 -88.99172 8 M	P		- 1		2 1					3	
47	46 43.7336		P		2		2 1					3	
48	40 43.7330	3 -88.99174 6.5 M	P		2		1	<u> </u>				2	
			г Р		2		2	1	1			2	
49			P P		2			1	V			۷	├── ┤──┤
50					V		V					2	⊢ – –
51	50 43.7311		P				3		2			2	<u> </u>
52	51 43.7380		Р				1					2	L
53	52 43.7374		Р				1						l – – – – – – – – – – – – – – – – – – –
54	53 43.7367		Р									1	
55	54 43.7361		Р		1		2 1					1	
56	55 43.7355	2 -88.99083 14 M	Р				1						
57	56 43.7348	9 -88.99084 13 M	Р										
58	57 43.7342		Р		2		1 2					1	
59	58 43.7336		Р		1		2					2	
60	59 43.73		Р		2		2					2	
61	60 43.7323		P			2	2 2	V	1		2	3	
62	61 43.7317		P				1				1	3	
63	62 43.731		P				1					1	
64	63 43.7392		P		1		1			1		2	
65	64 43.7386		P			2				· ·		1	
66	65 43.7380		г Р			2						1	<u> </u>
													<u> </u>
67	66 43.737		R										⊢ − − − −
68	67 43.7367		P				1						H
69	68 43.7361		P		2		1					1	⊢
70	69 43.7355		Р										⊢
71	70 43.7348		R										
72	71 43.7342		Р										
73	72 43.7336		Ρ				1					2	
74	73 43.7329	9 -88.99 10.5 M	Р				1 1					3	
75	74 43.7323		Р		1		1 V					3	
76	75 43.7317		Р		1		1					3	
77	76 43.731		Р				2					3	
78	77 43.7399		P				1 2	1		2		1	
79			P										
80			P				1					1	I
81			R									· ·	
82			P				1	<u> </u>					
83			P P										
84							1			<u>├</u>			<u>⊢ </u>
			R				1						⊢
85			R										⊢ – – I
86			R										⊢ – – – – – – – – – – – – – – – – – – –
87	86 43.7342	4 -88.98911 18	R										

A	I J K L M N O	P Q R	S T U V V	IXYZAA	A AB AC AD AE AF
		pendere pee Porte poe Porte poe			
	sampling	pennents protection of the post			
				/ / / /	/ / / / / /
	tion catto				
	10 ⁰	(N ⁻	ill ^{on}		
	ite the site	/ / 5 ^r / x ^e /	L'UNI NEEL		
		3 20	ster star	NOT STOL	
		The A	and the second s	a sai sed une	
		Mi No	AND	et s kine high	8 ¹⁰ 50 00 51 500 X
	office store	R ^e / R ^o	En Cutt	Not Not 20	
			with is and a se		* / 5× / 30 ⁻ / * ³ / 5 ¹
	a per abe		opuntusen version of the sum of t	51 ²⁰¹ 51	ed portuged portuged portuged portuged portuged portuged portuged portuged portuged portuged portuged portuged portuged portuged portuged portuged portuged portuged portuged portuged portuged portuged portuged portuged portuged portuged portuged portuged portuged portuged portuged portuged portuged portuged portuged portuged portuged portuged portuged portuged portuged portuged portuged portuged portuged portuged portuged portuged portuged portuged portuged portuged portuged portuged portuged portuged portuged portuged portuged portuged portuged portuged portuged portuged portuged portuged portuged portuged portuged portuged portuged portuged portuged portuged portuged portuged portuged portuged portuged portuged portuged portuged portuged portuged portuged portuged portuged portuged portuged portuged portuged portuged portuged portuged portuged portuged portuged portuged portuged portuged portuged portuged portuged portuged portuged portuged portuged portuged portuged portuged portuged portuged portuged portuged portuged portuged portuged portuged portuged portuged portuged portuged portuged portuged portuged portuged portuged portuged portuged portuged portuged portuged portuged portuged portuged portuged portuged portuged portuged portuged portuged portuged portuged portuged portuged portuged portuged portuged portuged portuged portuged portuged portuged portuged portuged portuged portuged portuged portuged portuged portuged portuged portuged portuged portuged portuged portuged portuged portuged portuged portuged portuged portuged portuged portuged portuged portuged portuged portuged portuged portuged portuged portuged portuged portuged portuged portuged portuged portuged portuged portuged portuged portuged portuged portuged portuged portuged portuged portuged portuged portuged portuged portuged portuged po
	oin see he con a	Hon I was	and alos min stor		e ⁰⁵ / 0 ⁶⁰ / 11/1 / * · · /
	A B B B B B B B B B B B B B B B B B B B	The wall	det ous on hur hur oth	o mili trist letti 12	nia t mill sp.
Entry	adil in a still at a s	opti opti	nos entrator ata para	ma ma asi asi	the 108 yes
I I Entry	samples out to the loss of the samples of the sampl	on. NM. Pote	War, Care Cho Har	en en var vin c	5 ¹¹ / M ¹ / H ⁰ / 58 ³ / 58 ⁴ / 58 ⁵
88	87 43.73361 -88.98912 18.5 M R				
	87 43.73361 -88.98912 18.5 M R				
89	88 43.73298 -88.98913 12.5 M P				1
90	89 43.73235 -88.98914 10 M P		2		3
91	90 43.73172 -88.98915 10 M P		2		3
92	91 43.73109 -88.98916 7 M P		1 2		3
93		RESTRIAL			
94	93 43.74053 -88.98813 3 S P		3		3
95	94 43.7399 -88.98814 13 S P				
95					
96					
97	96 43.73864 -88.98817 22 M R				
98	97 43.73801 -88.98818 20 M R				
99	98 43.73738 -88.98819 20 M R				
100	99 43.73675 -88.9882 18 M R				
101	100 43.73612 -88.98821 21.5 M R				
102	101 43.73549 -88.98822 23 M R				
103	102 43.73486 -88.98823 23 M R				
104	103 43.73423 -88.98824 20 M R				
105	104 43.7336 -88.98825 20 M R		1		1
			1		
106					
107	106 43.73234 -88.98827 12.5 M P	2	2		2
108	107 43.73171 -88.98828 10 M P	1	2		3
109	108 43.73108 -88.98829 8 M P		1		3
110	109 43.73045 -88.9883 4.5 S P		1		3
111	110 43.74179 -88.98724 2.5 S P		3	V	2
112	111 43.74116 -88.98725 10.5 S P				
113	112 43.74053 -88.98726 14.5 M P		1		
114	113 43.7399 -88.98728 7 M P				
115	114 43.73927 -88.98729 DEE	P I			
116			$\mathbf{H} \rightarrow \mathbf{H} \rightarrow $		
			\mathbf{H}		
117	116 43.73801 -88.98731 DEE				
118	117 43.73738 -88.98732 DEE				
119	118 43.73675 -88.98733 DEE				
120	119 43.73612 -88.98734 DEE	P P			
121	120 43.73549 -88.98735 DEE	EP E			
122	121 43.73486 -88.98736 DEE				
123	122 43.73422 -88.98737 20 M R				
124	122 43.73422 50.36757 20 M R				
125	124 43.73296 -88.98739 14 M P		\mathbf{H}		
126	125 43.73233 -88.9874 14 M P				
127	126 43.7317 -88.98741 11 M P		1		2
128	127 43.73107 -88.98742 7.5 M P		1 2		3
129	128 43.73044 -88.98743 3.5 S P		1		3
130	129 43.74178 -88.98637 7.5 M P		3		
h			• • • •	I I	

A	I J K	L M N C) P	Q R	S T	- U	V W	X Y	Z AA	AB AC AE	D AE AF
			sednesi the menud state	Rock							
		.18 locations	le bestion	And Pr Pope		mitoil sed			2		
		ANGE CONDECTION OF THE DOMESTIC CONDECTION OF TO	e beautions) e beautions) sectore interesting the pole (P) sectore interesting the pole (P) sectore interesting the pole (P) sectore interesting the pole (P)	orta	1. Spicetum Eures and oberrogeon cispus tianonos	see on Use States	IT. COONTO	NUDA WARE SAND	ses superior distances solved distances solved distances solved distances hundred succes	528-18-10-15-58-9-0-1 528-18-558-9-0-1 18-18-18-58-9-0-1 19-18-18-18-58-1 19-18-18-18-18-18-18-18-18-18-18-18-18-18-	Juee nitoil
		delectronic sed electron	timent type liste po		spicatum Fur	und mart	NOTOSSES	ubia Nat Small du	, Forked C BUSH POL	Spatter 5ass w	ate waterneet
1 Entry	Sanon Sort Internet	or stude the soft the softwart	set only not the set of the set o	wriophylur	ternogeton contentous	als hara.	NUSKS PRINTER	na minor trisulo	5 5 NUP 10 54000	18 per hylun est	13 ¹⁰ 11
			r / c	VII V		<u> </u>	<u>۴ / ۷</u>	/ \ / 14-	14.12.1	<u>N¹/V¹/G</u>	<u>× / </u>
131		-88.98639 13.5 M P -88.9864 16 M P			<mark></mark>						+
132 133	131 43.74052 132 43.73989		DEEP		<mark></mark> }}					1	
133	132 43.73989 133 43.73926		DEEP								<u> </u>
135	134 43.73863		DEEP		-						
136		-88.98644	DEEP								
137	136 43.73737		DEEP								
138	137 43.73674		DEEP								
139	138 43.73611		DEEP								
140	139 43.73548	-88.98648	DEEP								
141	140 43.73485	-88.98649 23 M R									
142	141 43.73422	-88.9865 21 M R									
143	142 43.73359									1	
144	143 43.73296									1 1	
145	144 43.73233					1				1	
146	145 43.7317				_					2	
147	146 43.73107	00.00000			1	2 4				2 3	
148	147 43.73044 148 43.72981					3 1				2 2 1 2	
149 150	148 43.72981 149 43.74429				2	3 V	V		V	1 2	
151	149 43.74429				2	3 V	v		v 1	3	
152	151 43.74303				1	3		1		1	
153	152 43.7424			2	<u> </u>	3 3				2	
154	153 43.74177				-	0 0				2	
155	154 43.74114										
156	155 43.74051										
157	156 43.73988		DEEP								
158	157 43.73925		DEEP								
159	158 43.73862		DEEP								
160	159 43.73799		DEEP								
161	160 43.73736		DEEP								
162	161 43.73673		DEEP								
163		-88.9856	DEEP		–↓						
164	163 43.73547		DEEP		<mark>_ </mark>						
165	164 43.73484		DEEP		<mark>_}</mark> /						
166	165 43.73421		DEEP								
167	166 43.73358 167 43.73295	-88.98564 18 M R			<mark>_}</mark>	1					_ _
168 169	167 43.73295 168 43.73232	-88.98565 16.5 M P -88.98566 15.5 M P			<mark></mark> }}	1				1	
170		-88.98566 15.5 M P -88.98568 11.5 M P		2	2					2	
170	170 43.73106				2					1 3	<u> </u>
172	171 43.73106				<mark>─</mark> ┤	3				3	<u> </u>
172	172 43.7298				<mark>─</mark> ┨──┤──	2				2	
110	172 43.7290	00.0007 I 0 WI F				4				-	

A	I J K	L M	N O	Р	Q R	S T U	V W	X Y	Z AA AB	AC AD	AE AF
					2001			/ / .			
			AS .		¢ / & /						
			ation	catto d							
					/ ⁶ 2 /	ittoit				/ / /	
		ite	ste (site	/ 5/	*e	15 Million	Nee /	\sim / /	8 / /		& / {
		1	10	1 2 1	<i>°</i> /	Stor S	5 ⁴⁷ / ⁴² 6	*/ /.ď		ANNE.	
		Ma	18	/ mu / D		A A A			eo ne ne	/ st / sru /	iton /
				Mi de l		10 ⁵¹⁰ 11 ⁸⁰			ing mound	100 / 10 V / 1	m / 1
		OTIL	^{101.}			En Call	(SUI)	War An	[]	~ / 6 ³⁰ / 1 ³⁰	
		lection 100		1. 1. 1. 1. 1. 1. 1. 1. 1. 1. 1. 1. 1. 1		sturn's us	mer se		M M SX	/ x ² / * ³ /	Lera /
	x	1 201 / 20°		ne ing		il ^{con} il ^{spu} 20	1 20° / 103° / 3	un shi	X - / B - / B - / B - / B	tinio SP. J	No. /
	oith	lee lue	/		IN S		M Sto Colo	inor julice	ilis die de	' / m / **`	
	a Ven	× /8° /	(H) ant	all all	will.	open rous of M	Nº nthe	mi tris	flex. No. mile	mil sp.	' / /
Entry	and in the second			Ric / Mile	io ^{pti}	no ner ator	ald seto a	nio mio iz	s' ana de la	loh. dea	1. 1.
₁ Entry	Saroing Saroing Saroing		/ 0° / 5°		NN. Por	(illati / Cer / C	he the tow	101, Mai	NUP Stur NN	100 ⁰⁰ 100 ⁰⁰ 50 ⁰⁰ 10 ⁰⁰ 100 ⁰⁰ 50 ⁰⁰ 100 ⁰⁰ 50 ⁰⁰ 100 ⁰⁰ 50 ⁰⁰ 100 ⁰⁰ 50 ⁰⁰ 100 ⁰⁰ 100 ⁰⁰ 50 ⁰⁰ 100 ⁰⁰⁰ 100 ⁰⁰ 100 ⁰⁰⁰ 100 ⁰⁰ 100 ⁰⁰⁰ 100 ⁰⁰⁰ 100 ⁰⁰ 100 ⁰⁰ 100 ⁰⁰ 100 ⁰⁰ 100 ⁰⁰ 100 ⁰⁰ 1	\$
174	173 43.74428	1.000 000000000000000000000000000000000	M P	petropen are per port	1	Lound Contract Contra	undenersun, conte	N Wassand	SS NUMPER SUCCESS NUMPER	1000 EDGS 250 POLONE	
175	174 43.74365	5 -88.9846 7	M P		-	3		<u> </u>		+	r
								<u> </u>			├───
176	175 43.74302					1 3		<u> </u>		3	⊢
177	176 43.74239					2				<u> </u>	I
178	177 43.74176										
179	178 43.74113	8 -88.98465 14.5	M P								
180	179 43.7405	5 -88.98466 14.5	M P								
181	180 43.73987	7 -88.98467 17	M P								l l
182	181 43.73924			DEEP							
183	182 43.73861			DEEP							(
184	183 43.73798			DEEP							
185		5 -88.98471		DEEP						+	
186	185 43.73672			DEEP							L
187	186 43.73609			DEEP							l – – – – – – – – – – – – – – – – – – –
188		6 -88.98474		DEEP							
189		8 -88.98475		DEEP							
190	189 43.7342	2 -88.98476		DEEP							
191	190 43.73357	7 -88.98477 18	M R								
192	191 43.73294	4 -88.98479 17.5	M R								i l
193	192 43.73231										
194	193 43.73168					1 1				2	(
195	194 43.73105					1				3	
196	195 43.73042					2		<u> </u>		3	
197	196 43.72979					1 2		<u> </u>		2	├ ─── ├ ───
198	197 43.74428				V	3				2	⊢
199		5 -88.98373 7.5				2 1		<u> </u>		3	⊢−−−−
200	199 43.74302					2			2	2 3	L
201	200 43.74239					2				3	
202	201 43.74176	6 -88.98377 11.5	M P			1			3	3 1	
203	202 43.74113	8 -88.98378 12.5	M P		1	2 2				1	
204	203 43.7405									1	
205	204 43.73987							1			
206	205 43.73924			DEEP		1		1 1		+ + +	
207	206 43.73861			DEEP						+ + +	r – † – – –
								<u> </u>		+ + +	
208	207 43.73798			DEEP DEEP		╉──┼──┼──		<u> </u>		+ $+$ $+$	<u>├───</u>
209	208 43.73734					╉──┼──┼──		<u>├</u> ──		+	├───
210	209 43.73671			DEEP		┫──┤──┤──				+	I
211	210 43.73608			DEEP						<u> </u>	I I I I I I I I I I I I I I I I I I I
212		5 -88.98387		DEEP							
213		2 -88.98388		DEEP							
214	213 43.73419	9 -88.98389		DEEP							
215		6 -88.98391 18	M R					1 1			
216	215 43.73293							1 1		1	
1 - 1			I*	L				1 1	1 1	_ I I	, 1

A	I J K L	M N O	Р	Q R	S T	UV	W	X Y	Z AA	AB	AC AD	AE AF
		ucaional an	calored 5ard	RIPOR RY		ilot o						
	216 43.7323 -88.9839	COPY DESERVICE COPY DESERVICA COPY DESERVICA COPY DESERVICA COPY DESERVICA COPY D	Scalors) Scalors) Intent We the nuck Scalor of Intent We the the the Pole Contracts	¹⁵ Ke	Receive Europe Com	Provide Class Produced	n. Coontail		ses Luned Bichweed Fored Fored Bichweed Fored Fored Bichweed Fored Fored	uneed Spate	10000 5000 0000000000000000000000000000	so miloit
1 Entry	5300 Lailude Ireed & Langue	Depth Doning 58t	the coments	NN ^{riophylum}	pt ilanentos als	atophyllum c. huske	are there are the second and the second area a	Lenne tisulce	stexilis, b variege	enia pecti NNIO	1000 5050 00 1101 1000 5050 00 1101 10000 50. 10000 50. 10000 50. 10000 50.	
217	216 43.7323 -88.9839	3 16 M P										
218	217 43.73167 -88.9839	4 11 M P			2						3	
219	218 43.73104 -88.9839	5 7 M P		1	2						3	
220	219 43.73041 -88.9839	6 4 S P										
221	220 43.74427 -88.9828				1 3							
222	221 43.74364 -88.9828	7 7.5 M P		1	2 3					1	3	
223	222 43.74301 -88.9828			1	1 1						3	
224	223 43.74238 -88.9828			1	2					2		
225	224 43.74175 -88.982			1	3					-	3	
226	225 43.74112 -88.9829											
227	226 43.74049 -88.9829											
228	220 43.74049 -08.9029										1	
220												
229	228 43.73923 -88.9829	4 17 R	0550									
230	229 43.7386 -88.9829	5 18.5	DEEP									
231	230 43.73797 -88.9829											
232	231 43.73734 -88.9829		DEEP									
233	232 43.73671 -88.9829		DEEP									
234	233 43.73608 -88.9829		DEEP									
235	234 43.73545 -88.98		DEEP									
236	235 43.73482 -88.9830	2	DEEP									
237	236 43.73419 -88.9830	3 18.5 M R										
238	237 43.73356 -88.9830	4 17 M P										
239	238 43.73293 -88.9830	5 16.5 M P										
240	239 43.7323 -88.9830	6 13 M P			2						1	
241	240 43.73167 -88.9830			1	1						3	
242	241 43.74426 -88.9819				3					2		
243	242 43.74363 -88.98			2	2 3						3	
244	243 43.743 -88.9820				2						3	
245	244 43.74237 -88.9820	2 9.5 M P		1	2						2	
246	245 43.74174 -88.9820											
247	246 43.74111 -88.9820											
248	247 43.74048 -88.9820	1 1.0 101									1	
249	248 43.73985 -88.9820				-						1	
250	249 43.73922 -88.9820				-							<u> </u>
	250 43.73859 -88.9820		DEEP		<mark>┫</mark> ──┤───	+ +						<u>├──</u> ┤──┤
251 252	250 43.73659 -68.9620		DEEP		<mark>- − −</mark>	+ +						<u>├──</u> ┤
252	251 43.73796 -88.9820		DEEP		<mark>┥</mark> ──┤───	+ +	+					<u>├──</u>
253					<mark></mark>	<u> </u>						<u>├──</u>
254	253 43.7367 -88.9821		DEEP		<mark></mark>	<u> </u>						<u>├──</u> ┤──┤
255	254 43.73607 -88.9821	4	DEEP		┫───┤────	╡	<u> </u>					<u>├──</u>
256	255 43.73544 -88.9821		DEEP		_							<u> </u>
257	256 43.73481 -88.9821		DEEP		_							
258	257 43.73418 -88.9821				_							
259	258 43.73355 -88.9821	7 17 M P										

A	I J K L	M N O	Р	Q	R	S	ΤU	V	W	X Y	Z AA	AB	AC AD	AE AF
		caioned	scalute) said	P-ROCK	S.		Joh							
	259 43.73292 -88.9821	COPY DESCONTONIC COPY DESCONTONICO DESCONT	Scalors) Scalors) Intent We the nuck Scalor of Intent We the the the Pole Contracts	ide.		umfussie	Cerater Milde	mersun	Coontail	bia. Maastahu bia. Maastahu a. mnd. small. a. anna mau a. mnd. mai	as formed buckweed	dweed spatte	10000	need strike
1 Entry	samma joint heedee	Depth Dorman sat	nee notions:	Marioph	nyium spi Potem	pogeton crispu hogeton crispu tilamento	Ceratophyllu Ceratophyllu	ara . Heter	asis di lantera di Lenn	BRE WARE STRATE	as to the set of the s	ata' pect	10000 5000 0000 00000000000000000000000	NA SCA SCA
260	259 43.73292 -88.9821	8 11 R P												
261	260 43.74362 -88.9811	3 5 M P		3		2	2					1		
262	261 43.74299 -88.9811			3		1							3	
263	262 43.74236 -88.9811					1	2	1					3	
264	263 43.74173 -88.9811							-					-	
265	264 43.7411 -88.9811											1		
266	265 43.74047 -88.9811	10.0 10												
267	266 43.73984 -88.9811													
268	267 43.73921 -88.981													
269			DEEP											
209														
270	269 43.73795 -88.9812		DEEP											
271	270 43.73732 -88.9812		DEEP											
272	271 43.73669 -88.9812		DEEP					_						
273	272 43.73606 -88.9812		DEEP											
274	273 43.73543 -88.9812		DEEP											
275	274 43.7348 -88.9812	8 17 M R												
276	275 43.73417 -88.9812												1	
277	276 43.73354 -88.981												1	
278	277 43.74362 -88.9802	6 4 M P		1		1	2						2	
279	278 43.74299 -88.9802			2		1							3	
280	279 43.74236 -88.9802			1		2	3						3	
281	280 43.74173 -88.9802						2					3		
282	281 43.7411 -88.980											-	-	
283	282 43.74046 -88.9803											1	1	
284	283 43.73983 -88.9803							+ +			+ +	'	2	
285	284 43.7392 -88.9803												2	+ +
286	285 43.73857 -88.9803												<u> </u>	+ + -
287	286 43.73637 -88.9803	5 17 M R						+						
288											+			
											<u> </u>			
289	288 43.73668 -88.9803					L					<u> </u>			
290	289 43.73605 -88.9803										↓ ↓ ↓ ↓ ↓		2	
291	290 43.73542 -88.980										<u> </u>		1	
292	291 43.73479 -88.9804												1	
293	292 43.73416 -88.9804													
294	293 43.73353 -88.9804													
295	294 43.74361 -88.9793					2	3						3	
296	295 43.74298 -88.979			3		2	3						3	
297	296 43.74235 -88.9794	1 8.5 M P				1						2		
298	297 43.74172 -88.9794	2 10 M P				V						1	2	
299	298 43.74109 -88.9794											1		
300	299 43.74046 -88.9794	4 12 M P												
301	300 43.73983 -88.9794													
302	301 43.7392 -88.9794						2					1	1	
002	301 43.1332 300.9194	ון ואודי כ	1				4				1	1	1	

A	I J K L	M N O	Р	QI	R S	Т	U V	W	X Y	Z AA	AB	AC AD	AE AF
		d ste bolions	stand water and	R ² ROCK R.		watern	itol souther	ntei		res and		x cow	e ^{ed}
1 Entry	5309 ¹⁰³ 00 ¹⁰¹ 10 ¹⁰⁰	Loop d ste wood on the conditions of the conditions of the conditions of the conditions of the condition of	ABONE CONTRACT OF	thursday	In spicatum Fi	isous curves	Hot	In COL	ute nation and the states	a Superior Contract of Contrac	oneer spate	1000 1000 1000 1000 1000 1000 1000 100	this start spo
303	302 43.73857 -88.9794	7 14 M P	, .			ÍÍ	- , ,	Í			· ·		
304	303 43.73794 -88.9794) 14.5 M P				+				+ +			+
305	303 43.73794 -88.9794 304 43.73731 -88.979				-	+ +				+ +			+
						+		-		+			+
306	305 43.73668 -88.9795					+				+			+
307	306 43.73605 -88.9795									<u> </u>			
308	307 43.73542 -88.9795					1				├ ──			<u> </u>
309	308 43.73479 -88.9795					+ +				<u> </u>			<u> </u>
310	309 43.73416 -88.9795												
311	310 43.74297 -88.9785					3						3	
312	311 43.74234 -88.9785	4 8 M P				1					2	3	
313	312 43.74171 -88.9785	5 8.5 M P			2	2 1					2	1	
314	313 43.74108 -88.9785	6 9.5 M P				1			1		2	3	
315	314 43.74045 -88.9785	7 10 M P				2 1						2	
316	315 43.73982 -88.9785	3 11 M P										1	
317	316 43.73919 -88.9785												
318	317 43.73856 -88.9786											1	
319	318 43.73793 -88.9786	2 13.5 M P			V							1	
320	319 43.7373 -88.9786				- ·							1	
321	320 43.73667 -88.9786					1			1			2	
322	321 43.73607 -68.9786					1			1			1	
322												1	
323	322 43.73541 -88.9786					4					4	0	
324	323 43.73478 -88.9786					1					1	-	
325	324 43.74296 -88.9776					-						1	
326	325 43.74233 -88.9776					2 1				<u> </u>		3	<u> </u>
327	326 43.7417 -88.9776					2				<u> </u>		3	
328	327 43.74107 -88.9776					1						3	
329	328 43.74044 -88.977			1								3	
330	329 43.73981 -88.9777				2	2					1	2	
331	330 43.73918 -88.9777			2								2	
332	331 43.73855 -88.9777	1 11 M P				2						2	
333	332 43.73792 -88.9777											2	
334	333 43.73729 -88.9777								1				
335	334 43.73666 -88.9777								1				
336	335 43.73603 -88.9777					1					1	2	
337	336 43.7354 -88.9777					1						2	
338	337 43.73477 -88.977					· · · ·					1		+ + -
339	338 43.74232 -88.976					2 2				+ +	- 1	1	+
340								+		+ +	-		+
						3		+		+		3	+
341	340 43.74106 -88.9768									<u> </u>		1	
342	341 43.74043 -88.9768	8 8.5 M P				2				<u> </u>		3	<u> </u>
343	342 43.7398 -88.9768	5 8 M P										3	
344	343 43.73917 -88.9768					2					1	-	
345	344 43.73854 -88.9768	7 10 M P		2	3	3						3	

A	I J K L	M N O	Р (Q R	S T	UV	W X	Y Z	AA	AB AC	AD	AE AF
		d ste prototo	51 ⁵¹ (25 ⁵⁵ (1) ⁵⁵ (1) ⁶⁶	SP [®] (R) ⁽		ernitol sources	rteil				Ineec	, ,
1 Entry	sanding point need a service	ECONDESE DOSIDIES	Job Connents	unicensium sein	Allen Further weither and a state of the sta	se ^{nning} nonest yreatoning aonning nast aonning nast aonning nast t	Contrait	A Sal-Sal-Sal- A Sal-Sal-Sal- A Sal-Sal-Sal- A Main Sal- Nais Main Nais Main	Aductives Bushyport	sweed to State took to State took to State took to State took to State took took took took	50000 100 100 100 100 100 100 100 100 10	, li ^{on}
			<u>~</u>	Mu 60	110 00		/ \v / \v	140. 4	· / S	<u> </u>	<u> / </u>	_5 ⁴ _5 ⁵
346 347	345 43.73791 -88.976 346 43.73728 -88.976	38 10.5 M P 39 10.5 M P		2	1 ' 1	1				1 2		
347	346 43.73728 -88.976			2	1					1 2		
349	348 43.73602 -88.976									2 3		
350	349 43.73539 -88.976				3	3				3 3		
351	350 43.73476 -88.976									3		
352	351 43.74106 -88.975					1				1		
353	352 43.74043 -88.975					1				2		
354	353 43.7398 -88.975									1		
355	354 43.73917 -88.975			1	2 '	1				3		
356	355 43.73854 -88.9	76 8.5 M P								1 3	,	
357	356 43.73791 -88.976			1	2	2				3		
358	357 43.73728 -88.976	02 8.5 M P								3	1	
359	358 43.73664 -88.976			3	2					1		
360	359 43.73601 -88.976	04 8.5 M P				1				2		
361	360 43.73538 -88.976				2	2				1 3		
362	361 43.73475 -88.976									1 3		
363	362 43.73412 -88.976					3				3		
364	363 43.73979 -88.975				3 ^					2		
365	364 43.73916 -88.975					2				2		
366	365 43.73853 -88.975					3				1 1		
367	366 43.73601 -88.975					3				2		
368	367 43.73538 -88.975					1				3		
369	368 43.73475 -88.975			-					_	1		
370	369 43.73412 -88.97			2		2						
371	370 43.73349 -88.975					3	V	V	V	2		
372	371 43.73537 -88.974					3				1		
373 374	372 43.73474 -88.974 373 43.73411 -88.974			2		2 3				2		
375	373 43.73411 -88.974			2		3				3		
375	374 43.73348 -88.974					3				3		
376	375 43.73536 -68.973 376 43.73473 -88.973					3				3		<u> </u>
378	377 43.73473 -88.973				2				-	1 3		
310	311 43.1341 -88.913	+/ 4 IVI F			2	•				1 3		

	1	1																									
	A		J	K	L	MN		Р	Q	R	S	Т	U	V	W	X	Y	Z	AA	AB	AC	AD	AE	AF	AG	AH	AI
				indit good and	-88.99691	of site or a long to the set of t	Dol sie oc	and the proving the state of th	3	22 ²	Fulless 1000 unto	picaun t	storion estorictoric seturn.com seturn.com seturn.com seturn.com	Hotowast	arnitol arnitol asee UN Dense UN	R. M. C. M.	Baon Sur Barnes	ed person allow	own Ophylun d	Benesun Nuskors	Coontail SSES	arisuca Nyro	rohed di	schweed	5.51 10.52 10.52 10.52 10.52 10.52 10.52 10.52 10.52 10.52 10.52 10.52 10.52 10.52 10.52 10.52 10.52 10.52 10.52 10.52 10.52 10.52 10.52 10.52 10.52 10.52 10.52 10.52 10.52 10.52 10.52 10.52 10.52 10.52 10.52 10.52 10.52 10.52 10.52 10.52 10.52 10.52 10.52 10.52 10.52 10.52 10.52 10.52 10.52 10.52 10.52 10.52 10.52 10.52 10.52 10.52 10.52 10.52 10.52 10.52 10.52 10.52 10.52 10.52 10.52 10.52 10.52 10.52 10.52 10.52 10.52 10.52 10.52 10.52 10.52 10.52 10.52 10.52 10.52 10.52 10.52 10.52 10.52 10.52 10.52 10.52 10.52 10.52 10.52 10.52 10.52 10.52 10.52 10.52 10.52 10.52 10.52 10.52 10.52 10.52 10.52 10.52 10.52 10.52 10.52 10.52 10.52 10.52 10.52 10.52 10.52 10.52 10.52 10.52 10.52 10.52 10.52 10.52 10.52 10.52 10.52 10.52 10.52 10.52 10.52 10.52 10.52 10.52 10.52 10.52 10.52 10.52 10.52 10.52 10.52 10.52 10.52 10.52 10.52 10.52 10.52 10.52 10.52 10.52 10.52 10.52 10.52 10.52 10.52 10.52 10.52 10.52 10.52 10.52 10.52 10.52 10.52 10.52 10.52 10.52 10.52 10.52 10.52 10.52 10.52 10.52 10.52 10.52 10.52 10.52 10.52 10.52 10.52 10.52 10.52 10.52 10.52 10.52 10.52 10.52 10.52 10.52 10.52 10.52 10.52 10.52 10.52 10.52 10.52 10.52 10.52 10.52 10.52 10.52 10.52 10.52 10.52 10.52 10.52 10.52 10.52 10.52 10.52 10.52 10.52 10.52 10.52 10.52 10.52 10.52 10.52 10.52 10.52 10.52 10.52 10.52 10.52 10.52 10.52 10.52 10.52 10.52 10.52 10.52 10.52 10.52 10.52 10.52 10.52 10.52 10.52 10.52 10.52 10.52 10.52 10.52 10.52 10.52 10.52 10.52 10.52 10.52 10.52 10.52 10.52 10.52 10.52 10.52 10.52 10.52 10.52 10.52 10.52 10.52 10.52 10.52 10.52 10.52 10.52 10.52 10.52 10.52 10.52 10.52 10.52 10.52 10.52 10.52 10.52 10.52 10.52 10.52 10.52 10.52 10.52 10.52 10.52 10.52 10.52 10.52 10.52 10.52 10.52 10.52 10.52 10.52 10.52 10.52 10.52 10.52 10.52 10.52 10.52 10.52 10.52 10.52 10.52 10.52 10.52 10.52 10.52 10.52 10.52 10.52 10.52 10.52 10.52 10.52 10.52 10.52 10.52 10.52 10.52 10.52 10.52 10.52 10.52 10.52 10.52 10.52 10.52 10.52 10.52 10.52 10.52 10.52 10.52 10.52 10.52 10.52 10.52 10.52 10.52 10.52 10.52 10.52 10.52 10.52 10.52 10.52 10.52 1	ernitol portuee	/
1	Entry		12	me atthe	, ongi	600	on" / c	ant only	/,ð		ior Nino	1 AP	MR	Potali	6		cilame.	Cerat	chale	l enni	/ emi	NYT	, CINCI	1000	13	_sÅ	-5 ⁵
2		Little Green		43.73557	-88.99691	3 M	/ P		$\overbrace{1}$	ا *	Ň		í ľí	í ì í		ſ` ∣	1	1	/ ~ /	· • /	· • (<u> </u>	<u> </u>	1	/ % /		
3		Green Lake	2	43.73494	-88.996921	3 M	P		1								1							1			
	WBIC	162500	- 3	43.73431		0		SHALLOW																		-	
5		7/5/2007 - 7/6/2007	4	43.73619	-88.996031			SHALLOW																		-	
6		Meghan Porzky	5	43.73556		5 M	Р	011/122011	2								1	1			1			1		-	
7		Shaunna Chase	6	43.73493			P		1								1	1			1					-+	
8		Matthew Ross	7	43.7343			P		1								1	1			1					-+	
9			8	43.73618		6 M	P.		3								•	3			1			1			
10			9	43.73555			P		2								1	1			1			1			
1			10	43.73492			P		2								1	2			1	1				-	
12			11	43.73429			P		2					1	B	U	1	1								-	
1:			12	43.73681			P		2							<u> </u>	1	2	1							-	
14			13	43.73618			P		_									-									
1			14	43.73555			P		2	1	2	В	U				1	2				1					
16			15	43.73492			P		2				-				1	2			1			1			
1			16	43.73429			P		1								1	1		1	1						
18			17	43.73303			P		2								1	2			2						
19			18	43.7324			P		2									2			1						
20			19	43.7368			P		1								1	1						1			
2			20	43.73617			Р																				
22			21	43.73554			Р		2								1	2	1					1			
23			22	43.73491			Р		3	1							1	2	2		1	1		1			
24			23	43.73365			Р		1									1			1	1		1			
2			24	43.73302			Р		1								1	1			1		1				
26			25	43.73239			Р		2								1	2			1					-	
2			26	43.73176			Р		1								1	1			1						
28			27	43.73113			Р		2								2	1		1	1			1			
29			28	43.73742	-88.992533		Р		1								1	1									
30			29	43.73679	-88.992543		Р																				
3			30	43.73616			Р																				
32	2		31	43.73553	-88.992565	9 M	Р		1									1									
33			32	43.7349	-88.992575		Р		2	1								2									
34	-		33	43.73427	-88.992586	3 R	Р		2	1	1	В	U				1	1			1	2					
3	i		34	43.73364	-88.992596	5.5 M	Р		2									2			1			1			
36			35	43.73301	-88.992607		Р		2	1	1	В	U					2			1	1		2			
37	,		36	43.73238	-88.992617	5 M	Р		2	1	1	В	U					2	2		1						
38			37	43.73175		4 M	Р		1								1	1	١	/	1			1			
39)		38	43.73112			Р		1									1									
4(-88.992649		Р		1		V	В	S							1	1						
4			40		-88.991664		Р																				
42			41		-88.991674		R														-						
43			42		-88.991685		Р																				
44			43		-88.991695		Р																				
4			44		-88.991706		Р																				
46			45		-88.991717		Р														-						
47			46		-88.991727		Р		1									1				1					
48	3		47	43.733	-88.991738	5 7 M	Р		2	1							1	2				T	T	T	ſ		

Image: state																										
90 90 90 1 9 1 9 1 9 1 1 1 1 1 1 1 1 1 1 1 1 1 1 1 1 1 1 1 1 1 1 1 1 1 1 1 1 1 1 1 1 1 1 1 1 1 1 1 1 1 1 1 1 1 1 1 1 1 1 1 1 1 1 1 1 1 1 1 1 1 1 1 1 1 1 1 1 1 1 1 1 1 1 1 1 1 1 1 1 1 1 1 1 1 1 1 1 1 1 1 1 1 1 1 1 1 1 1 1 1 1 1 1 1 1 1 1 1 1		A	l J	K		L	М	N	0	Р	Q	R	S	Т	U	V	W	Х	Y	Z AA	AB	AC A	AD A	AE AF	AG A	H AI
90 90 90 1 9 1 9 1 9 1 1 1 1 1 1 1 1 1 1 1 1 1 1 1 1 1 1 1 1 1 1 1 1 1 1 1 1 1 1 1 1 1 1 1 1 1 1 1 1 1 1 1 1 1 1 1 1 1 1 1 1 1 1 1 1 1 1 1 1 1 1 1 1 1 1 1 1 1 1 1 1 1 1 1 1 1 1 1 1 1 1 1 1 1 1 1 1 1 1 1 1 1 1 1 1 1 1 1 1 1 1 1 1 1 1 1 1 1 1						/	810	ations	ite locatif	10) (10) (10) (10) (10) (10) (10) (10) (S.					Joid Wat	st-mitoil								Jei -	nitol
90 90 90 1 9 1 9 1 9 1 1 1 1 1 1 1 1 1 1 1 1 1 1 1 1 1 1 1 1 1 1 1 1 1 1 1 1 1 1 1 1 1 1 1 1 1 1 1 1 1 1 1 1 1 1 1 1 1 1 1 1 1 1 1 1 1 1 1 1 1 1 1 1 1 1 1 1 1 1 1 1 1 1 1 1 1 1 1 1 1 1 1 1 1 1 1 1 1 1 1 1 1 1 1 1 1 1 1 1 1 1 1 1 1 1 1 1 1 1					200	bettonic copy	d ste	niccopyot	-	HIND THE TOP OF TOP			IIIness	picatum 7	sibericum.	asian water	ace Denseluni	MONT CUN	Below Surfr	nselunknown	ndemersu	1. Coontail	M duckmee	ed duckweed	Northern Mc Po	, dnee
90 90 90 1 9 1 9 1 9 1 1 1 1 1 1 1 1 1 1 1 1 1 1 1 1 1 1 1 1 1 1 1 1 1 1 1 1 1 1 1 1 1 1 1 1 1 1 1 1 1 1 1 1 1 1 1 1 1 1 1 1 1 1 1 1 1 1 1 1 1 1 1 1 1 1 1 1 1 1 1 1 1 1 1 1 1 1 1 1 1 1 1 1 1 1 1 1 1 1 1 1 1 1 1 1 1 1 1 1 1 1 1 1 1 1 1 1 1 1	1 E I	ntry		amping po	ude Inee	Longitude Inte	Def	th (th) Domin	ant seu	pet not	10 ⁰	201 PM	hophyllum	phyllum St.	SP. AUNE	P. Spars Potan	ogeton ⁰ POT	CR: AUNIE	R: Spars filament	Ceratophylli	lara, Muske	na minor i anna tr	Nyriophy	Stuckenie per		4 4 8
90 90 90 1 9 1 9 1 9 1 1 1 1 1 1 1 1 1 1 1 1 1 1 1 1 1 1 1 1 1 1 1 1 1 1 1 1 1 1 1 1 1 1 1 1 1 1 1 1 1 1 1 1 1 1 1 1 1 1 1 1 1 1 1 1 1 1 1 1 1 1 1 1 1 1 1 1 1 1 1 1 1 1 1 1 1 1 1 1 1 1 1 1 1 1 1 1 1 1 1 1 1 1 1 1 1 1 1 1 1 1 1 1 1 1 1 1 1 1	49		48	3 43.73	237 -8	88.991748	5.5	М	Р		1		1	В	U					1		1	1	1		
62 63 64 64 64 64 64 64 64 64 64 64 64 64 64 64 64 64 64 64 64 64 64 64 64 64 64 64 64 64 64 64 64 64 64 64 64 64 64 64 64 64 64 64 64 64 64 64 64 64 64 64 64 64 64 64 64 64 64 64 64 64 64 64 64 64 64 64 64 64 64 64 64 64 64 64 64 64 64 64 64 64 64 64 64 64 64 64 64 64 64 64 64 64 64 64 64 64 64 64 64 64 64 64 64 64 64 64 64 64 64 64 <td< td=""><td></td><td></td><td></td><td></td><td></td><td></td><td>5</td><td>IVI</td><td>Р</td><td></td><td>1</td><td></td><td></td><td></td><td></td><td></td><td></td><td></td><td></td><td>1</td><td></td><td>1</td><td></td><td>1</td><td></td><td></td></td<>							5	IVI	Р		1									1		1		1		
53 53 53 54 53 56 1 1 1 1 1 1 1 1 1 1 1 1 1 1 1 1 1 1 1 1 1 1 1 1 1 1 1 1 1 1 1 1 1 1 1 1 1 1 1 1 1 1 1 1 1 1 1 1 1 1 1 1 1 1 1 1 1 1 1 1 1 1 1 1 1 1 1 1 1 1 1 1 1 1 1 1 1 1 1 1 1 1 1 1 1 1 1 1 1 1 1 1 1 1 1 1 1 1 1 1 1 1 1 1 1 1 1 1 1 1 1 1 1 </td <td>51</td> <td></td> <td></td> <td></td> <td></td> <td></td> <td>4.5</td> <td>М</td> <td>-</td> <td></td> <td>1</td> <td></td> <td></td> <td></td> <td></td> <td></td> <td></td> <td></td> <td></td> <td>1</td> <td>V</td> <td></td> <td>1</td> <td></td> <td></td> <td></td>	51						4.5	М	-		1									1	V		1			
64 58 437367 68.99068 11.0 0 0 0 0 0 0 0 0 0 0 0 0 0 0 0 0 0 0 0 0 0 0 0 0 0 0 0 0 0 0 0 0 0 0 0 0 0 0 0 0 0 0 0 0 0 0 0 0 0 0 0 0 0 0 0 0 0 0 0 0 0 0 0 0 0 0 0 0 0 0 0 0 0 0 0 0 0 0 0 0 0 0 0 0 0 0 0 0 0 0 0 0 0 0 0 0 0 0 0 0 0 0 0 0 0 0 0 0 0 0 0 0 0	52																									
55	53				741 -8	8.990795					1									1	_					
66 65 43.7480 84.90028 1.5 N P 1 1 1 1 1 1 1 1 1 1 1 1 1 1 1 1 1 1 1 1 1 1 1 1 1 1 1 1 1 1 1 1 1 1 1 1 1 1 1 1 1 1 1 1 1 1 1 1 1 1 1 1 1 1 1 1 1 1 1 1 1 1 1 1 1 1 1 1 1 1 1 1 1 1 1 1 1 1 1 1 1 1 1 1 1 1 1 1 1 1 1 1 1 1 1 1 1 1 1 1 1 1 1 1 1 1 1 1 1 1 1	54																									
57 58 43.7449 48.99087 1.5.M P 1 1 1 1 1 1 1 1 1 1 1 1 1 1 1 1 1 1 1 1 1 1 1 1 1 1 1 1 1 1 1 1 1 1 1 1 1 1 1 1 1 1 1 1 1 1 1 1 1 1 1 1 1 1 1 1 1 1 1 1 1 1 1 1 1 1 1 1 1 1 1 1 1 1 1 1 1 1 1 1 1 1 1 1 1 1 1 1 1 1 1 1 1 1 1 1 1 1 1 1 1 1 1 1 1 1 1 1 1 1 1 1																					_	<u> </u>			<u> </u>	
58	56						15	M													_				<u> </u>	
99											1									1	_					
60 43.733 -88.90069 10/M P 1 1 1 1 1 1 62 61 43.71374 -88.90097 7/M P 2 0 0 1 1 1 1 63 63 43.7352 -88.90897 5/R P 2 1 0 1 2 2 1 1 1 64 63 43.7352 -88.90897 1/R P 2 1 0 1 2 2 1 1 1 1 1 1 1 1 1 1 1 1 1 1 1 1 1 1 1 1 1 1 1 1 1 1 1 1 1 1 1 1 1 1 1 1 1 1 1 1 1 1 1 1 1 1 1 1 1 1 1 1 1 1 1 1 1 1 1 1 <td< td=""><td></td><td></td><td></td><td></td><td></td><td></td><td></td><td></td><td></td><td></td><td></td><td></td><td></td><td></td><td></td><td></td><td></td><td></td><td></td><td></td><td></td><td></td><td></td><td></td><td></td><td></td></td<>																										
61 60 43.7327 -89.00079 8.M P 1 1 1 1 1 1 1 1 1 1 1 1 1 1 1 1 1 1 1 1 1 1 1 1 1 1 1 1 1 1 1 1 1 1 1 1 1 1 1 1 1 1 1 1 1 1 1 1 1 1 1 1 1 1 1 1 1 1 1 1 1 1 1 1 1 1 1 1 1 1 1 1 1 1 1 1 1 1 1 1 1 1 1 1 1 1 1 1 1 1 1 1 1 1 1 1 1 1 1 1 1 1 1 1 1 1 1 1 1 1 1 1																					-					
62 63 64 43.73174 -88.9909 7,M P 1 2 1 1 V 1 V 1 V 1 V 1 V 1 V 1 V 1 V 1 V 1 V 1 V 1 V 1 V 1 V 1 V 1 V 1 V 1 V 1 V 1 V 1 V 1 V 1 V 1 V 1 1 V 1 1 V 1 1 V 1 1 V 1 1 V 1 1 V 1 1 V 1 1 V 1 1 1 1 1 1 1 1 1 1 1 1 1 1 1 1 1 1 1 1 1 1 1 1 1 1 1 1 1 1 1 1 1 1 1 1									-		4									4	_					
63 0 63 7371 88.9999 5.5 N P 1 1 V 1 2 1 1 2 2 1 1 2 2 1 1 1 2 2 1 1 1 2 2 1 1 1 1 1 1 1 1 1 1 1 1 1 1 1 1 1 1 1 1 1 1 1 1 1 1 1 1 1 1 1 1 1 1 1 1 1 1 1 1 1 1 1 1 1 1 1 1 1 1 1 1 1 1 1 1 1 1 1 1 1 1 1 1 1 1 1 1 1 1 1 1 1 1 1 1 1 1 1 1 1 1 1 1 1 1 1																								4		_
64 1 65 1 1 1 1 1 1 1 1 1 1 1 1 1 1 1 1 1 1 1 1 1 1 1 1 1 1 1 1 1 1 1 1 1 1 1 1 1 1 1 1 1 1 1 1 1 1 1 1 1 1 1 1 1 1 1 1 1 1 1 1 1 1 1 1 1 1 1 1 1 1 1 1 1 1 1 1 1 1 1 1 1 1 1 1 1 1 1 1 1 1 1 1 1 1 1 1 1 1 1 1 1 1 1 1 1 1 1 1 1 1 1 1 1 1 1 1											2								1		V	1		1		
66 06 43.7366 48.389904 11.5 R P 0 0 0 0 0 0 0 0 0 0 0 0 0 0 0 0 0 0 0 0 0 0 0 0 0 0 0 0 0 0 0 0 0 0 0 0 0 0 0 0 0 0 0 0 0 0 0 0 0 0 0 0 0 0 0 0 0 0 0 0 0 0 0 0 0 0 0 0 0 0 0 0 0 0 0 0 0 0 0 0 0 0 0 0 0 0 0 0 0 0 0 0 0 0 0 0 0 0 0 0 0 0 0 0 0 0 0 0 0 0 0 0 <td></td> <td></td> <td></td> <td></td> <td></td> <td></td> <td>5.5</td> <td>R</td> <td></td> <td></td> <td>1</td> <td>4</td> <td></td> <td></td> <td></td> <td>4</td> <td>D</td> <td></td> <td>1</td> <td></td> <td></td> <td></td> <td></td> <td>1</td> <td></td> <td>_</td>							5.5	R			1	4				4	D		1					1		_
66 66 43.7300 89.8995 16 N R N N N N N N N N N N N N N N N N N N N N N N N N N N N N N N N N N N N N N N N N N N N N N N N N N N N N N N N N N N N N N N N N N N N N N N N N N N N N N N N N N N N N N N N N N N N N N N N N N N N N N N N N N N N N N N N											2	1				1	В	U	1	2	2	1		1		
67 66 43.7374 48.39925 17 M R A A A A A A A A A A A A A A A A A A A A A A A A A A A A A A A A A A A A A A A A A A A A A A A A A A A A A A A A A A A A A A A A A A A A A A A A A A A A A A A A A A A A A A A A A A A A A A A A A A A A A A A A A A A A A A A A																										
68 67 43.7367 88.98936 15 M P																										
69 68 43.7364 48.98947 13.M P Image: Constraint of the constraint of th																										
70 60 43.7351 48.989957 16.5 M R R R R R R R R R R R R R R R R R R R R R R R R R R R R R R R R R R R R R R R R R R R R R R R R R R R R R R R R R R R R R R R R R R R R R R R R R R R R R R R R R R R R R R R R R R R R R R R R R R R R R R R R R R R R R R R R R <td></td>																										
71 70 43.73488 88.989968 16 M R R R R R R R R R R R R R R R R R R R R R R R R R R R R R R R R R R R R R R R R R R R R R R R R R R R R R R R R R R R R R R R R R R R R R R R R R R R R R R R R R R R R R R R R R R R R R R R R R R R R R R R R R R R R R R R R R	70						16.5	M																		
72 71 43.73425 -98.98978 15 M P P P P P P P P P P P P P P P P P P P P P P P P P P P P P P P P P P P P P P P P P P P P P P P P P P P P P P P P P P P P P P P P P P P P P P P P P P P P P P P P P P P P P P P P P P P P P P P P P P P P P P P P P P P P P P P P P <td></td>																										
$\begin{array}{c c c c c c c c c c c c c c c c c c c $																										
74 73 43.7329 -88.99 11.5 M P Image: Constraint of the state of																										
75 17 43.7328 -88.9901 9.5 M P 1 1 1B U 1 U 1 U 1 U 1 U 1 U 1 U 1 U 1 U 1 U 1 U 1 U 1 U 1 U 1 U 1 U 1 U 1 U 1 U 1 U 1 U 1 U 1 U 1 U 1 U U 1 U U 1 U U 1 U U 1 U U 1 U U 1 U U 1 U U 1 U U 1 U U 1 U U 1 U U 1 U U 1 U U 1 U U 1 U U 1 U U U U U U U U U U U U U	74																				V					
76 77 83.73173 88.980.901 9 M P 2 1 M 1 M C 2 M C 2 M M M M P 2 M P 2 M P 2 M P P P P P P P P P P P P P P P P P P P P P P P P P P P P P P P P P P P P P P P P P P P P P P P P P P P P P P P P P P P P P P P P P P P P P P P P P P P P P P P P P P P P P P P P P	75								P		1					1	В	U		1	1					
77 6 6 P 9 2 6 2 6 2 6 6 6 6 6 6 6 6 6 6 6 6 6 6 6 6 6 6 6 6 6 6 6 6 6 7 7 7 7 7 7 7 7 7 7 7 7 7 7 7 7 7 7 7 7 7 7 7 7 8 8 9 7 7 7 7 7 7 7 7 7 7 7 7 7 7 7 7 7 7 7 7 7 7 7 7 7 7 7 7 7 7 7 7 7 7 7 7 7 7 7 7 7 7 7 7 7 7 7 7 7 7 7 7 7 7 7 7 7												1												2		
78 77 43.73991 -88.98044 3 P 1 1 1 1 1 1 1 1 1 1 1 1 1 1 1 1 1 1 1 1 1 1 1 1 1 1 1 1 1 1 1 1 1 1 1 1 1 1 1 1 1 1 1 1 1 1 1 1 1 1 1 1 1 1 1 1 1 1 1 1 1 1 1 1 1 1 1 1 1 1 1 1 1 1 1 1 1 1 1 1 1 1 1 1 1 1 1 1 1 1 1 1 1 1 1 1 1 1 1 1 1 1 1 1 1 1 1 1 1 1 1 1									-																	
79 78 43.7392 -88.98905 14 M P A A A A A A A A A A A A A A A A A A A A A A A A A A A A A A A A A A A A A A A A A A A A A A A A A A A A A A A A A A A A A A A A A A A A A A A A A A A A A A A A A A A A A A A A A A A A A A A A A A A A A A A A A A A A A A A												1				1	В	U	1		1					
80 179 43.73865 -88.989035 17 M R DEEP Image: Constraint of the second seco																			1							
81 90 43.73802 -88.989046 18 DEEP 9 9 9 9 9 9 9 9 9 9 9 9 9 9 9 9 9 9 9 9 9 9 9 9 9 9 9 9 9 9 9 9 9 9 9 9 9 9 9 9 9 9 9 9 9 9 9 9 9 9 9 9 9 9 9 9 9 9 9 9 9 9 9 9 9 9 9 9 9 9 9 9 9 9 9 9 9 9 9 9 9 9 9 9 9 9 9 9 9 9 9 9 9 9 9 9 9 9 9 9 9 9 9 9 9 9 9 9 9 9 9 9 <td></td> <td></td> <td></td> <td></td> <td></td> <td></td> <td></td> <td></td> <td>R</td> <td></td> <td></td> <td></td> <td></td> <td></td> <td></td> <td></td> <td></td> <td></td> <td>1</td> <td></td> <td></td> <td></td> <td></td> <td></td> <td></td> <td></td>									R										1							
82 9 81 43.73739 -88.98906 16.5 M R DEEP 6 6 6 6 6 6 6 6 6 6 6 6 6 6 6 6 6 6 6 6 6 6 6 6 6 6 6 6 6 6 6 6 6 6 6 6 6 6 6 6 6 6 6 6 6 6 6 6 6 6 6 6 6 6 6 6 6 6 6 6 6 6 6 6 6 6 6 6 6 6 6 6 6 6 6 6 6 6 6 6 6 6 6 6 6 6 6 6 6 6 6 6 6 6 6 6 6 6 6 6 6 6 6 6 6 6 6 6 6 6										DEEP									1							
83 18 18 18 18 18 18 18 18 18 18 18 18 18 18 18 18 18 18 18 18 18 18 18 18 18 18 18 18 18 18 18 18 18 18 18 18 18 18 18 18 18 18 18 18 18 18 18 18 18 18 18 18 18 18 18 18 18 18 18 18 18 18 18 18 18 18 18 18 18 18 18 18 18 18 18 18 18 18 18 18 18 18 18 18 18 18 18 18 18 18 18 18 18 18 18 18 18 18 18 18 18 18 18 18 18 18 18 18 18 18 18 <td< td=""><td></td><td></td><td></td><td></td><td></td><td></td><td></td><td></td><td>R</td><td></td><td></td><td></td><td></td><td></td><td></td><td></td><td></td><td></td><td></td><td></td><td></td><td></td><td></td><td></td><td></td><td></td></td<>									R																	
84 94 93 43.73613 -88.989078 17 9 DEEP 9 9 9 9 9 9 9 0 DEEP 9 9 9 9 9 9 9 9 9 9 9 9 9 9 9 9 9 9 9 9 9 9 9 9 9 9 9 9 9 9 9 9 9 9 9 9 9 9 9 9 9 9 9 9 9 9 9 9 9 9 9 9 9 9 9 9 9 9 9 9 9 9 9 9 9 9 9 9 9 9 9 9 9 9 9 9 9 9 9 9 9 9 9 9 9 9 9 9 9 9 9 9 9 9 9 9 9 9 9 9	83									DEEP																
86 43.73487 -88.98099 20 DEEP	84		83	43.73			17																			
87 86 43.73424 -88.989109 19 DEEP 0 0 0 0 0 0 0 0 0 0 0 0 0 0 0 0 0 0 0 0 0 0 0 0 0 0 0 0 0 0 0 0 0 0 0 0 0 0 0 0 0 0 0 0 0 0 0 0 0 0 0 0 0 0 0 0 0 0 0 0 0 0 0 0 0 0 0 0 0 0 0 0 0 0 0 0 0 0 0 0 0 0 0 0 0 0 0 0 0 0 0 0 0 0 0 0 0 0 0 0 0 0 0 0 0 0 0 0 0 0 0 0 <td></td>																										
88 90 88 43.73361 -88.98912 15.5 M R 90 1 90 1 90 1 90 1 90 1 90 1 90 1 90 1 90 1 90 1 90 1 90 1 90 1 90 1 90 1 90 1 90 1 90 1 90 1 90 1 90 1 90 1 90 1 90 1 90 1 90 1 90 1 90 1 90 1 90 1 90 1 90 1 90 1 90 1 90 1 90 1 90 1 90 1 90 1 90 1 90 1 90 1 90 1 90 1 90 1 90 1 90 1 90 1 90 1 90 1 90 1 90 1 90 1 90	86		85	5 43.73	487 -8	8.989099	20																			
89 90 88 43.7329 -88.989131 12 M P 1 1 M M M M M M M M M M M M M M M M M M M M M M M M M M M M M M M M M M M M M M M M M M M M M M M M M M M M M M M M M M M M M M M M M M M M M M M M M M M M M M M M M M M M M M M M M M M M M M M M M M M M M M M M M M M M	87									DEEP																
90 90 89 43.73235 -88.989141 11 M P 1 1 B U 1 C 1 C C C C C C C C C C C C C C C C C C C C C C C C C C C C C C C C C C C C C C C C C C C C C C C C C C C C C C C C C C C C C C C C C C C C C C C C C C C C C C C C C C C C C C C C C C C C C C C C C C C C C <thc< th=""> <thc< th=""></thc<></thc<>	88																				V					
91 90 43.73172 -88.989152 9.5 M P 1 0 1 B U 0 0 0 0 0 0 0 0 0 0 0 0 0 0 0 0 0 0 0 0 0 0 0 0 0 0 0 0 0 0 0 0 0 0 0 0 0 0 0 0 0 0 0 0 0 0 0 0 0 0 0 0 0 0 0 0 0 0 0 0 0 0 0 0 0 0 0 0 0 0 0 0 0 0 0 0 0 0 0 0 0 0 0 0 0 0 0 0 0 0 0 0 0 0 0 0 0 0 0 0 0 0 0 0 0 0 0 0<	89										•															
92 91 43.73109 -88.989162 7.5 M P 1 I I V I I I I 93 92 43.74116 -88.988124 2 S P I I I I I I I I I I I I I I I I I I I I I I I I I I I I I I I I I I I I I I I I I I I I I I I I I I I I I I I I I I I I I I I I I I I I I I I I I I I I I I I I I I I I I I I I I I I I I I I <td< td=""><td>90</td><td></td><td></td><td></td><td></td><td></td><td></td><td></td><td></td><td></td><td></td><td></td><td></td><td></td><td></td><td></td><td></td><td></td><td></td><td>1</td><td></td><td></td><td></td><td></td><td></td><td></td></td<>	90																			1						
93 92 43.74116 -88.988124 2 P 93 93 93 93 93 93 93 93 93 93 93 93 93 93 93 93 93 93 93 93 93 93 93 93 93 93 93 93 93 93 93 93 93 93 93 93 93 93 93 93 93 93 93 93 93 93 93 93 93 93 93 93 93 93 93 93 93 93 93 93 93 93 93 93 93 93 93 93 93 93 93 93 93 93 93 93 93 93 93 93 93 93 93 93 93 93 93 93 93 93 93 93 93 93 93 93 93 93 93 93 93 93 93 93 93 93 <td>91</td> <td></td> <td>1</td> <td>В</td> <td>U</td> <td></td> <td></td> <td></td> <td></td> <td></td> <td></td> <td></td> <td></td>	91															1	В	U								
94 93 43.74053 -88.988134 5 M P 3 3 3 1 1 1	92										1									1	V			1		
94 93 43.74053 -88.988134 5 M P 3 1 3 1 1 4 95 94 43.7399 -88.988145 15 M P 0 0 0 0 0 0 0 0 0 0 0 0 0 0 0 0 0 0 0 0 0 0 0 0 0 0 0 0 0 0 0 0 0 0 0 0 0 0 0 0 0 0 0 0 0 0 0 0 0 0 0 0 0 0 0 0 0 0 0 0 0 0 0 0 0 0 0 0 0 0 0 0 0 0 0 0 0 0 0 0 0 0 0 0 0 0 0 0 0 0 0 0 0 0 0 0 0 0	93																									
95 94 43.7399 -88.988145 15 M P	94								-		3									1	3	1		1		
	95		94	43.7	399 -8	88.988145	15	М	Ρ																	

A	l J	K	L	М	Ν	0	Р	Q	R	S	Т	U	V	W	Х	Y Z AA	AB AC AD	AE AF AG AH AI
					ocations	alocati	15 25 10 2 800 (B	Si				/	id wat	ernitol				25-BIO
			1,168,08815	NOT SHE	roniccopyot	311	ne ^b ne			5	atun Y	storeum.	asian water	tace DenselUni	MONT CUTY	10000000000000000000000000000000000000	. Jenne sun Coontrait . Jenne sun Coontrait. Jenne sun S	2000 2010 2010 2010 2010 2010 2010 2010
1 Entry	2	anoing point	Ineedee Longitude I	eed of	aptr (th) Domin	ant sedim	ale notifies		Na Pak	stuliness nophilum	phyllum spil	SP. ANNear	P. Sparse Potar	nogeton cri	SR: ANNER	R. Starsell, sose hunt	10 husers terns terns to	a i un su conta posti i una
96	95	43.7392	27 -88.98815	5 1	7	Í	DEEP	Í	í - i	í í				í - T	Í			
97	96	43.7386	64 -88.98816	6			DEEP											
98	97	43.7380					DEEP											
99	98		-88.98818	7			DEEP											
100	99		75 -88.98819	8			DEEP											
101	100		2 -88.98820	8			DEEP											
102	101	43.7354					DEEP											
103	102			3			DEEP											
104	103						DEEP											
105	104				6 M	Р												
106	105	43.7329	-88.98826		4 M	Р												
107	106				2 M	Р												
108	107	43.7317			0 M	Р												
109	108				8 M	Р		1	1							1		1
110	109				3 M	Р		1								1 1 1		1
111	110				5 S	Р												
112	111				5 M	Р		1								1		
113	112					Р		1								1		
114	113						DEEP											
115	114				0		DEEP											
116	115						DEEP											
117	116			7			DEEP											
118	117						DEEP											
119	118						DEEP											
120	119						DEEP											
121	120						DEEP											
122	121	43.7348					DEEP											
123	122			1 1			DEEP	-										+ $+$ $+$ $+$ $+$
124	123	43.733				L	DEEP	-										+ $+$ $+$ $+$ $+$
125	124					P		-										+ $+$ $+$ $+$ $+$
126	125				3 M	Р		<u> </u>						-				+ $+$ $+$ $+$ $+$
127	126				1 M	Р		1					1	В	U	1		
128	127				5 M	P		1								1	1	
129	128				3 R	P		<u> </u>						_				+ $+$ $+$ $+$ $+$
130	129				8 M	P		1					1	В	U	1		+ $+$ $+$ $+$ $+$
131	130					P												+ $+$ $+$ $+$ $+$
132	131					Р		-										
133	132					-	DEEP	-										
134	133				9		DEEP											+ $+$ $+$ $+$ $+$ $+$
135	134					-	DEEP	-										
136	135				-		DEEP											
137	136				-		DEEP											
138	137				-		DEEP											+ $+$ $+$ $+$ $+$ $+$
139	138					-	DEEP	-										
140	139				-		DEEP											+ $+$ $+$ $+$ $+$ $+$
141	140				-		DEEP											+ $+$ $+$ $+$ $+$ $+$
142	141	43.7342	-88.98650	2	1		DEEP									I I I I I I I I I I I I I I I I I I I		

A	l J	K		L	M N	0	Р	Q	R	S	Т	U	V	W	Х	Y	Z	AA AB	AC	AD	AE	AF	AG	AH	AI
					t site locations)	siebcai	510 1550 1500 100 100 100 100 100 100 10	6 ⁵	. /				Hybrid water	ernitoil		obw	, roe,		, tô	 ``			- WE	Jernitoil	20
		sanaina program	unt meet	Jelectronic copy	deserver of the second	antsedim	Job Domments DEEP		Rate	Fulless nonvin	picatum +	sibericum setum Eur	Hydrau and Suff And S	ace Denselunt	R. ANDER	Real Portunity	erselunt enselunt	om online mass	n. Cool	ana duciona da la constanta da	Forked B	udeneed used with the second period	51Herry 5390 1,848, 1,184 1,848, 1,184	Pond	
1 Entry		call all	· /	(ones	Ost On	63	. Conti	/~	3° N	NN NN	11th	MAR	Poto.	100	20	Filant		Cha. len	· / en	. NH	Stur	Elou	/ ష		ુર્જુ
143	14	2 43.73	3359 -	-88.986513	16.5	(Ť		ſ	Ê				í í			<u> </u>	1	, - , v	ŕ			Ť	<u> </u>	-	
144	14	3 43.73	3296 -	-88.986523	14 M	Р		1											1					-	
145	14			-88.986534	14 M	P																		-	
146	14	5 43 7		-88.986545		P																		-	
147	14		3107	-88.986555	9 M	P		2					1	В	U		1	1	1			2			
148	14		3044	-88.986566		P		2						D	0		2	1		1		1			
149	14			-88.986576		P		4									2	1		1		1	+	-+	
					3 S	P		1								1	~	1 V							
150	14			-88.985463	2 S	P		2								1	2	-							
151	15			-88.985473	2 S			1										1				1			
152	15			-88.985484	2 S	Ρ		1								1		1							
153	15			-88.985495	7 M	Ρ		1									1					1			
154	15			-88.985505	13 M	Р																			
155	15			-88.985516	15.5 M	Р																			
156	15	43.74	4051 -	-88.985527	16 M	R																			
157	15	6 43.73	3988 -	-88.985537	17		DEEP																		
158	15	43.73	3925 -	-88.985548			DEEP																		
159	15	8 43.73		-88.985558			DEEP																		
160	15			-88.985569			DEEP																	-	-
161	16			-88.98558			DEEP																		
162	16			-88.98559			DEEP																		
163	16			-88.985601			DEEP																-		
164	16		3547	-88.985612			DEEP																		
165	16			-88.985622			DEEP																		
165				-88.985633			DEEP																		
167	16				47			_																	
	16			-88.985644	17 45.5 M	Р	DEEP	4									4		1						
168	16			-88.985654				1									1		1						
169	16			-88.985665	15 M	Р																			
170	16			-88.985676		Р		-																	
171	17			-88.985686	9 M	Р		1					1	В	U		1		1	-		1			
172	17			-88.985697	7.5 M	Р		1									1			L					
173	17			-88.985707	5 M	Р		2									2					1			
174	17			-88.984593	5.5 M	Ρ		2									2								
175	17			-88.984604	7 M	Р		3									3					1			
176	17			-88.984615	10 M	Р																			
177	17	6 43.74	4239 -	-88.984625	12 M	Ρ																_ T	T	T	7
178	17	7 43.74	4176 -	-88.984636	14 M	Р																			
179	17	8 43.74		-88.984647	15 M	Р																			
180	17			-88.984657	15 M	Р													1						
181				-88.984668		1	DEEP																		
182	18			-88.984679			DEEP	1																	
183	18			-88.984689		1	DEEP	1												<u> </u>		\rightarrow	+		
184	18			-88.9847			DEEP	1															+	+	
185	18			-88.984711		1	DEEP	+																	
186				-88.984721	<u> </u>	-	DEEP																		
	18							+																	
187	18			-88.984732		+	DEEP													├ ──					
188	18			-88.984743			DEEP	+												<u> </u>					
189	18	8 43.73	3483 -	-88.984753			DEEP																		

			1					-							1									<u> </u>		
A	I J	K	L	М	N	0	Р	Q	R	S	Т	U	V	W	Х	Y	Z	AA	AB	AC	AD	AE	AF	AG	AH	AI
					//	/	tel h. We when the part of the open the proving the part of the open the proving the part of the open the proving the part of the open the part of the pa		/	/			/													
			eeeeeeeeeeeeeeeeeeeeeeeeeeeeeeeeeeeeee	/	1	/	Let Contract Scale Particle OF		/				/ .	iltoil							/ /	/ /	/ /	' /	. /	· /
					ions	dito		£. \				sibercum setum.tur se.turneau se.turneau se.turneau		s ^r .										other was	Itoli	
			/		e ^{atre}	1000	Sant lope	/					id wa	ittoil				/ /		/ /	/ /		/ /	/ /	1 mill	
				, cite		ite	St Ale					/ /	N ^{OI} e	,m /		A A A A A A A A A A A A A A A A A A A	s /				× /			Wate	^{y.} / je	<u>></u> /
				0	2040		much od'					, cum	NOL			, ono.			/	Conto		18	Need	Ler /	nome	/
			COP	` _	, cov		MARIN NO.					iberto	dia 1	ace N	now.	ed y	ACE	now		, ⁶		IN ⁶⁰ /X	SCHERT / S	.3 ⁴¹¹ / 10	8	
			ronic	/ zi	2		Re Jego				4	3 (H)	IN SUI	el ^{Uni}	CUTH	-W SU	el ^{Un}		215UI		1 940	~_~°	um.	/ 5 ³⁰ /		
			dect	<u>_</u> %			chi chat			s Fullness noomium	.caturi.	sibericum. Setum. Euro S.P. Auneau MRC	Bello	Oense/	COUST	Real Porder	oens"	soon soonuun Crat	terne	asses container	mall	405/	Johne Barrier Barrier	other water of the sale of the	SUNC/	/
		dift		,ev		edin.	diffie		/	FUIL	59 ¹⁰ / 59	Near	2158	· non	Nen	11 AL261		° / wh	~~~~~~~~~~~~~~~~~~~~~~~~~~~~~~~~~~~~~~		5/1109	`/m ^s	"ecti	No		
		anning point	i lige		m /	st ^{it} /	ed he ents		23	e mylluli	my Mun.	P. AU.	0.5 ⁸	geto.	R. AU	2.5°	tous	ophy.	MUL	a min.	atifs"	anyllic	onia F	~~~~/		/
1 Entry		mphilitius	maine		in oun		pt anne		3	nop who	R. A.	NR.	o' atan			ane	S. 610	ho, har	a / ani	no am	no with	JP (IJC)	e jode	×/2		15
	4	42 7242		<u>/~</u>	<u>/ 0°</u>	15	Z & DEEP	<u> /~</u>	<u> </u>	NN NN	N	NN I	<u> </u>	<u> </u>	<u> </u>	FILE	/ 0-	<u> </u>	<u>/ v</u>	$\angle \vee$	NV.	/5	<u>/~</u>	<u>/ % /</u>	<u>_ ~~ </u>	/ ぷ
190 191	189 190		2 -88.984764 7 -88.984775	18			DEEP																			
192	190					R	DEEF									-										
193	191			15		P																			\rightarrow	
194	193					P																			-+	
195	194			9		P		1															1		-+	
196	195					Р		2	1								2									
197	196			5	S	Р		1	1								1									
198	197	43.74428	3 -88.983724	6.5	М	Р		2									2									-
199	198		5 -88.983735	8		Р		1									1						1			
200	199					Р																				
201	200			11		Р																				
202	201	43.74176				P																				
203	202					P P		1															4			
204 205	203						DEED	1															1			
205	204			17			DEEP DEEP																			
207	200						DEEP																			
208	207						DEEP																			
209	208						DEEP																			
210	209						DEEP																			
211	210	43.73608	3 -88.983863				DEEP																			
212	211	43.73545					DEEP																			
213	212						DEEP																			
214	213						DEEP																			
215	214						DEEP																	+		
216	215					R													V							
217 218	216					P P		1											4							
218	217	43.73167 43.73104				P													V						-+	
219	210			1.5		P		1									1		V				1		\rightarrow	
221	220					P		2									2		•	1			1		\rightarrow	
222	221					P		1									1								-+	
223	222					P		1									1									
224	223				М	Р		1									1									
225	224			11	М	Р																				
226	225					Р																				
227	226					Р	2552																		$ \rightarrow $	
228	227						DEEP																			
229	228						DEEP																		—	
230	229						DEEP DEEP																		-+	
231 232	230 231						DEEP																	-+		
232	231						DEEP																	-+	\rightarrow	
233	232						DEEP																		-+	
235	234						DEEP																		-+	
236	235						DEEP																			
<u> </u>	200							1																		

						-														-					
A	I J	К	L	M N	0	P	Q	R	S	Т	U	V	W	Х	Y	Z	AA	AB	AC	AD	AE	AF	AG	AH	AI
			C OFF	of stepcological of ste	site locali	DEEP	5				iberteum	Hybrid water	ernitoil	mown	lead Portown	ACE	nown		Coontail		Meed a	Johneed Marked	othernwe	openneed penneed spa	0.
1 Entry		sanana point	eed alectronic ine	Dept 101	ant setting	an hole for the former of the	_~~	Stal Pake	Fulless Noonun	picatum +	P. AUNER	Below St. Below St. Beselver	DenselUI. DenselUI. Denselui. Denselui. POTC	SPUS CUNY	Les porter	Jensel Un Jensel	s Chare	enersum Nuskors	ninor.	a trisulca	Forked Burger	piricum. enia peciti Elode	A B CS	Sterning of the solution of th	R ²
237	230	6 43.73419	-88.983026	20		DEEP																			
238	237			16 M	R																				
238 239	238				R																				
240	239			12.5 M	Р												,	V							
241	240			8 M	Р		1	1								1						1			
242	241			5 M	Р		3									3						1			
243	242				Р		3									3						1			
244	243			9 M	Р		1									1									
245	244			10 M	Р																				
246	245				Р																				
247	246			9 R	Р																				
248	247				R																				
249	248			15 M	R																				
250	249					DEEP																			
251	250					DEEP																			
252	251			19		DEEP																			
253	252					DEEP																			
254	253					DEEP																			
255	254					DEEP																			
256	255					DEEP																			
257	256			18	_	DEEP																			
258	257			16 M	R																				
259	258				R																				
260	259			12 R	R													V							
261	260				Р		2									2						1			
262	261				Р		2	1				1	В	U								2			
263	262				P		1									1									
264	263				P P																				
265	264			14 M	•												⊢								
266	265			15 M	P P												⊢								
267 268	266			15 M			-																		
269	267			16 M 16 M	R R		-																		
203					R																			\rightarrow	
270 271	269				ĸ	DEEP	-																		
271	270					DEEP	-																		
273	272					DEEP	-																		
273	272					DEEP																			
275	273		-88.981266		R												+ +							+	
275	275		-88.981277		R																			+	
276	276		-88.981288		P																			+	
278	270		-88.981298		P	1	2								1	2	+ +					1		+	
279	278		-88.980258		P	1	1									<u> </u>	+ +			1		1		+	
280	279		-88.980269		P	1	1									1	+ +			1		1		+	
281	280				P	1	+ ·									1	+ +					1		+	
282	28		-88.980301		P		1																	-+	
283	282		-88.980301		P		1																	-+	
200	204	- +0.74040	-00.300311		11	1	1																		

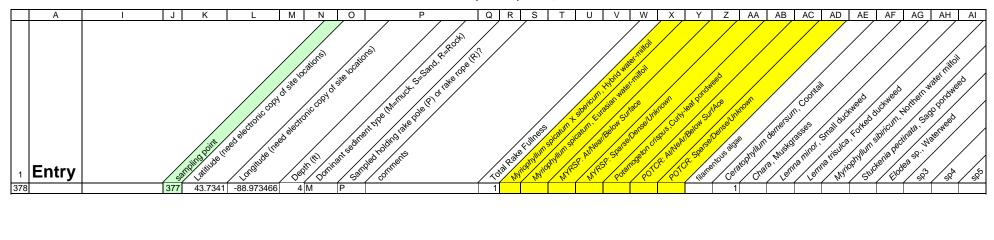
Survey Date: July 5 and 6, 2007

A I J K L M N O P Q R S T U V W X Y I J K L M N O P Q R S T U V W X Y I J K L M N O P Q R S T U V W X Y I I J K L M N O P Q R S T U V W X Y I I I I I I I I I I I I I I I I I I I I I I I I I I I I I I I I I I I I I I I I I I I I I I I I I I I I I I I I I I I I I I <th>Z AA AB AC AD AE AF AG AH AI</th>	Z AA AB AC AD AE AF AG AH AI
ante average aver	
Street State And State	
1 Entry Spining point Construint	Jet Andrew Andre
1 Entry 283 43.73983 -88.980322 14 P	50000000000000000000000000000000000000
tion - at and - at a - a - a - a - a - a - a - a - a	all supplied of sufficiency and
	200 830 111 10 49 10 5 1 5 1 11 10 1 10 1 10 1 10 10 10 10 10 10 1
	1005 1000 1 200 1 100 100 100 100 100 100 10
1 Lift y 28/ 5 0 0 25 0 0 0 0 0 0 0 0 0 0 0 0 0 0 0 0 0 0 0 0 0 0 0 0 0 0 0 0 0 0 0 0 0 0 0 0 0 0 0 0 0 0 0 0 0 0 0 0 0 0 0 0 0 0 0 0 0 0 0 0 0 0 0 0 0 0 0 0 0 0 0 0 0 0 0 0 0 0 0 0 0 0 0 0 0 0 0 0 0 0 0 0 0 0 0 0 0 0 0 0 0 0 0 0 0 0 0 0 0 0 0 0 0 0 0 0 0 0 0 0 0 0 0 0 0 0 0 0 0	rt or che for our for the start of the second
285 284 43.7392 -88.980333 14.5 M P	
286 285 43.73857 -88.980344 15.5 M R	
287 286 43.73794 -88.980354 16 M R	
288 287 43.73731 -88.980365 16 M R 289 288 43.73668 -88.980376 15.5 M R Image: Control of the second secon	
239 268 43.73608 36.90376 13.5 M R 290 289 43.73605 -88.980386 15.5 M R Image: Comparison of the second se	
291 290 43.73542 -88.980397 15 M P	
292 291 43.73479 -88.980408 15 M P	
293 292 43.73416 -88.980418 13.5 M P	
294 293 43.73353 -88.980429 7.5 S P 1 I I I I I I I I I I I I I I I I I I I I I I I I I I I I I I I I I I I I I I I I I I I I I I I I I I I I I I I I I I I I I I I I I I I I I I I I I I I I I I I I I I I I I I I I I I I I I I I I I I	
296 295 43.74301 36.973305 4 M P 1 1 1 1 1 1 1 1 1 1 1 1 1 1 1 1 1 1 1 1 1 1 1 1 1 1 1 1 1 1 1 1 1 1 1 1 1 1 1 1 1 1 1 1 1 1 1 1 1 1 1 1 1 1 1 1 1 1 1 1 1 1 1 1 1 1 1 1 1 1 1 1 1 1 1 1 1 1 1 1 1 1 1 1 1 1 1 1 1 1 1 1 1 1 1 1 <th1< th=""> 1 <th1< th=""> <th1< th=""></th1<></th1<></th1<>	
297 296 43.74235 -88.97941 8.5 M P 1 1 1 B U	
298 297 43.74172 -88.979421 10 M P	
299 298 43.74109 -88.979432 11 M P	
300 299 43.74046 -88.979442 12 M P	
302 301 43.7392 -88.979464 13.5 M P 1 I I I	
303 302 43.73857 -88.979474 13 M P	
304 303 43.73794 -88.979485 15 M P	
305 304 43.73731 -88.979496 15 M P 306 305 43.7368 -88.979507 15 M P <td></td>	
306 305 43.73668 -88.979507 15 M P	
307 300 43.73603 36.979377 15 M P 308 307 43.73542 -88.979528 14 M P Image: Comparison of the second secon	
309 308 43.73479 -88.979539 12 M P 1	1
310 309 43.73416 -88.979549 3 M P	
312 311 43.74234 -88.978541 8 M P 1 I I I I I I I I I I I I I I I I I I I I I I I I I I I I I I I I I I I I I I I I I I I I I I I I I I I I I I I I I I I I I I I I I I I I I I I I I I I I I I I I I I I I I I I I I I I I I I I I I I I	
313 312 43.74171 -88.978552 9 M P 1 1 B U 314 313 43.74108 -88.978562 10 M P 1 1 B U	
315 314 43.74045 -88.978573 10.5 M P 1 1 1 1 1 1 1 1 1 1 1 1 1 1 1 1 1 1 1 1 1 1 1 1 1 1 1 1 1 1 1 1 1 1 1 1 1 1 1 1 1 1 1 1 1 1 1 1 1 1 1 1 1 1 1 1 1 1 1 1 1 1 1 1 1 1 1 1 1 1 1 1 1 1 1 1 1 1 1 1 1 1 1 1 1 1 1 1 1 1 1 1 1 1 1 <th1< th=""> <th1< th=""> 1 <th1< th=""></th1<></th1<></th1<>	
316 315 43.73982 -88.978584 11.5 M P	
317 316 43.73919 -88.978595 12.5 M P	
318 317 43.73856 -88.978605 13 M P	
319 318 43.73793 -88.978616 13 M P 320 319 43.7373 -88.978627 13.5 M P Image: Comparison of the second sec	
320 319 43.7373 -86.978627 13.5 M P 321 320 43.73667 -88.978637 14 M P <	
322 321 43.73604 -88.978648 13 M P	
323 322 43.73541 -88.978659 12.5 M P	
324 323 43.73478 -88.97867 10 M P	
326 325 43.74233 -88.977672 6.5 M P 2 2 2 2 2 2 2 2 2 2 2 2 2 2 2 2 2 2 2 2 2 2 2 2 2 2 2 2 2 2 2 2 2 2 2 2 2 2 2 2 2 2 2 2 2 2 2 2 2 2 2 2 2 2 2 2 2 2 2 2 2 2 2 2 2 2 2 2 2 2 2 2 2 2 2 2 2 2 2 2 2 2 2 2 2 2 2 2 2 2 2 2 2 2 2 2 <th2< th=""> <th2< th=""> 2 <th2< th=""></th2<></th2<></th2<>	
328 327 43.7417 -86.977693 9 M P 1 1 1 1 1 1 1 1 1 1 1 1 1 1 1 1 1 1 1 1 1 1 1 1 1 1 1 1 1 1 1 1 1 1 1 1 1 1 1 1 1 1 1 1 1 1 1 1 1 1 1 1 1 1 1 1 1 1 1 1 1 1 1 1 1 1 1 1 1 1 1 1 1 1 1 1 1 1 1 1 1 1 1 1 1 1 1 1 1 1 1 1 1 1 1 1 <th1< th=""> 1 <th1< th=""> <th1< th=""></th1<></th1<></th1<>	
329 328 43.74044 -88.977704 9.5 M P 1 1 1 1 1 1 1 1 1 1 1 1 1 1 1 1 1 1	1 1
330 329 43.73981 -88.977715 10 M P 1 1 1 1 1 1 1 1 1 1 1 1 1 1 1 1 1 1	

Survey Date: July 5 and 6, 2007

A	I J	K	L	М	N	0	Р	Q	R	S	Т	U	V	W	Х	Y Z AA	AB AC AD	AE AF AG AH	AI
		/	eedeedeedeedeedeedeedeedeedeedeedeedeed	No site in the sector	scalons) oniceopyol	jie hooit	ned product 5500 Particle Part	8			unt	storion, curristication, curri	Hond Water	sernitoit tece	MONT	Real Provest Real Provide Unicom Real Provido Unicom Real Provido Unicom Real Provido	80000000000000000000000000000000000000	eved buckweed nor was not	
1 Entry	/.	anning point	need et longitude (n	eel Co	th th Somi	ant sedime	ale hours	10	Eal Pake	s Fullness noomium	phyllum spir	cot Mean	P. Sparsel	nogeton cri	SR. ANNON	A Starson Contraction and Contraction Contractic	de husiques friend strike	APHILIN SID. Petities Notes	Solo Solo
331	330	43.73918	3 -88.977725	5 10.5	M	P		$\overbrace{1}$		<u> </u>		í Ťí	1	В	Íu`				/ 5.
332	331	43.73855	5 -88.977736	5 11.5	M	P								0	0				
333	332					P													
334	333	43.73732				P		1											
335	334					P		1										1	
336	335			3 12	M	P		·											<u> </u>
337	336					P		1								1			
338	337				M	P		1								1		1	<u> </u>
339	338				S	P		<u> </u>											
340	339				M	P		2								2		1	
341	340			1 A	M	P		1								1		1	<u> </u>
342	341	43.74043			M	P													<u> </u>
343	342	43.7398			M	P		1								1		1	
344	343				M	P		1										1	
345	344					P		<u> </u>											
346	345					P		1					1	В	U	1			
347	346					P		1								1			
348	347	43.73665				P		1											
349	348					P		2	1				1	В	U	2		1	
350	349				M	P		1						-	-	1			
351	350				M	P		1								1			
352	351				S	P		1								1 1		1	
353	352				M	P		2								1		2	
354	353	43.7398			M	P		1								1			
355	354				M	P		1								1	1	1	
356	355				М	P													
357	356					P		1											
358	357					Р													
359	358				S	Р		1					1	В	U	1		1	
360	359				М	Р		1								1			
361	360				М	Р		1					1	В	U	1	1		
362	361	43.73475			М	Р		1								1			
363	362				М	Р		1								1			
364	363					Р													
365	364				М	Р		1								1		1	
366	365	43.73853			М	Р		1								1		1	
367	366	6 43.73601	-88.975172	2			TEMPORARY OBSTACLE												
368	367				М	Р		1								1			
369	368		5 -88.975193		М	Р		1					1	В	U	1	1		
370	369		2 -88.975204		М	Р		1								1			
371	370				М	Р		1								1		1	
372	371	43.73537	-88.974313	6.5	М	Р		1								1		1	
373	372	2 43.73474	4 -88.974324		М	Р		1								1			
374	373	3 43.73411	-88.974335	5 5	М	Р		2								2			
375	374	43.73348	-88.974346	3.5	М	Р		1								1			
376	375					Р		1								1		1	
377	376	43.73473	-88.973455	5 4	R	Р		1	1							1		1	

Survey Date: July 5 and 6, 2007



	A	1	JKLMNO P	Q	R	S	Т	U V	W	X	Y	Z	AA /	AB AC	DA C	AE	AF AG	AH AI AJ AK AL
			50 MH19 00M 1000 000 000 000 000 000 000 000 00					ruhot									///	
_	Entry		Safeting Cost Case of the Cost of Cost	/~	Jal Rate	Fullness ophylum spir	P. Aufveat	serveen een suites poen suites poen of the server poen of the server poent of the se	POTO POTO	Les pouter	end alge	ophyllum de Chara	NUSKURSS	Elodea nut	Sommon was	Smartisulca	seed budweed	30 ¹¹¹ - 32 ⁴⁵ - 51 ² - 51 ² - 51 ² - 51 ²
	Name County	Little Green Green Lake	1 43.7355696 -88.99691015 4 M P 2 43.7349394 -88.99692067 4 M P	2	4	2 A	D			1	1			1				
	WBIC	162500	3 43.7343093 -88.99693119 2.5 M P		V	A	D			1			1					
	Date	07/02/08	4 43.7361922 -88.99603051 4 S P	1						1	1							
	Field Crew	Michelle Nault	5 43.735562 -88.99604104 5.5 M P	1						1	1							
7 8		Jesse Schwingle	6 43.7349318 -88.99605157 5 M P 7 43.7343016 -88.99606209 3 S P	1		I A	D			1	1							
9			8 43.7361845 -88.99516138 6.5 M P	1	_		5			1	1							
10			9 43.7355544 -88.99517192 7 M P	2							2			1				
11			10 43.7349242 -88.99518246 5.5 M P	2	1		D			1	2		1		1	1		
12 13			11 43.734294 -88.995193 3.5 S P 12 43.7368071 -88.99428171 6.5 M P	2	V	A	D			2	2							+ $+$ $+$ $+$ $+$ $+$
14			13 43.7361769 -88.99429226 9 M P	-						· ·	~							
15			14 43.7355467 -88.99430281 8 M P															
16			15 43.7349165 -88.99431335 6 M P	2	_	I B	U			1	2		1					
17 18			16 43.7342864 -88.9943239 3.5 M P 17 43.733026 -88.99434499 5 M P	1	V	A	D			2	1							
19			18 43.7323958 -88.99435554 4.5 M P		V	А	D			- '	1				1	1		1
20			19 43.7367994 -88.99341258 9 M P	1							1					-	1	
21			20 43.7361692 -88.99342314 14.5 M P															
22 23			21 43.7355391 -88.99343369 9 M P 22 43.7349089 -88.99344425 6 M P	1			D			1	1							
23			23 43.7336485 -88.99346536 5 M P		V 2	A	U	1 B	U	'	1							
25			24 43.7330183 -88.99347592 5.5 M P	3	6			1 B	U	1	3			1				
26			25 43.7323882 -88.99348647 5.5 M P	2		I A	D	1 A	D	1	2				1 1			
27 28			26 43.731758 -88.99349703 4.5 M P 27 43.7311278 -88.99350758 2.5 M P	1				1 B 1 B	D	1	1				1 1	-		
29			28 43.7374219 -88.99253288 12 M P						U	- '						•		
30			29 43.7367918 -88.99254345 11.5 M P															
31			30 43.7361616 -88.99255401 14.5 M P															
32 33			31 43.7355314 -88.99256458 7.5 M P 32 43.7349012 -88.99257515 6.5 M P	1		B		1 B		1	1							
34			33 43.734271 -88.99258571 3 R P	1	_		U		0	2								
35			34 43.7336409 -88.99259628 6 M P	2	2	2 A	D		D		2		1		1			
36			35 43.7330107 -88.99260684 6 M P	2	. 4	- //	D	1 A	D	2					1 1	1		
37 38			36 43.7323805 -88.9926174 5.5 M P 37 43.7317503 -88.99262797 5 M P	2		2 A	U	1 A 1 B	U	2	1		1		1			+ $+$ $+$ $+$ $+$ $+$
39			38 43.7311202 -88.99263853 4.5 M P		V	A	D		Ľ	2	2		1		1	1		1
40			39 43.73049 -88.9926491 3 M P	1	V	А	D			1	1							
41 42			40 43.7374143 -88.99166374 12.5 M P 41 43.7367841 -88.99167432 DEEP	_														+ $+$ $+$ $+$ $+$ $+$ $+$
42			41 43.7367841 -88.99167432 DEEP 42 43.7361539 -88.99168489 12.5 M P												_			
44			43 43.7355237 -88.99169547 12.5 M P															
45			44 43.7348936 -88.99170604 10 M P									_						
46 47			45 43.7342634 -88.99171662 9.5 M P 46 43.7336332 -88.99172719 8.5 M P	1							1		<u> </u>					
47			46 43.7336332 -88.99172719 8.5 M P 47 43.733003 -88.99173776 8 M P	1				1 B	U	1	1							
49			48 43.7323728 -88.99174834 6.5 M P		2 V	A	D		U	1	2		1		1	1		
50			49 43.7317427 -88.99175891 5 R P	2						2						1		
51 52			50 43.7311125 -88.99176948 5.5 M P 51 43.7380368 -88.99078402 13 S P	2		B	U	1 B	0	2	2		1	1	1	1		+ $+$ $+$ $+$ $+$ $+$
52			51 43.7380368 -88.99078402 13 S P 52 43.7374066 -88.9907946 17.5 DEEP												_			
54			53 43.7367764 -88.99080519 15.5 M P															
55			54 43.7361462 -88.99081577 12 M P															
56			55 43.7355161 -88.99082635 15.5 M P															

	А	I J K	L	М	N	0	P Q	R	S	т	U	V	W	X Y	Z AA	AB	AC	AD	AE	AF AG	AH	AI AJ	AK AL
			-	7	7		/ ///	7				/	<u> </u>					<u> </u>	7				
			9 -88.99083694	/ /		/.	Let to the top of										/ /	/ /	/		/ /		
			9 -88.99083694	ns		ions	All				/									/ /	· /	snussenning polyage spines	
				Catio.	1.	ocati	card. De									/	nos comp		, > /		/ /	mitto	
			il ^e	<i>(</i> 0-	site		SP Net			/	s s	ill ⁰		, e ^{eb}	som deness som undeness som chain the so		nsis. Comme	orne	×/~	ed underest	/ /	pecture fin	and a
			1013	1	040		much Doll				Wate.			ed portulation		ontio	nsis. Conni nsis. Conni tenne tenne	Wate	IN ^{ee}	d we		sn" a	mandane
			COP	ic ^c	24		Mail Jett		/		1 ³⁰ 13	5 ⁰ / 10	IONIT.	Real X ABCE	nown	<u>, 0</u> /	m	or wate	5. JUNE	So JUCKEN	NOT	dwee 10	, ^{90.} /
			TIONIC	CHOT		/	18° 12°			aum Euros aum Euros P. M. Near	NN SULL	celUni	Cutty	Real Parties and the second se	- PISU		/ con	nder /	(1 ⁰¹⁰)	Ned C	Jum'	por 530	
			ien ye		/		nent of at	/	INPES 10	atuni	5e10. 0	ens.	pus .	Belor Dense	deme	3550	nsis c	sler Sm	× /4	³¹ ///	ibino austr	inata'	
		point in	seo (nee			sedi	rolding	14	JII. IN SPI	, Neal	analse!	onort	, Neal	alla alla	ulum usko	s nade	talli	inot	GUICA	IUM	5 (115)	pect	
		dingt ude	inude		m /	nan	hed I nents	Rate	myllu.	8 ^{. Au}	2.5 × /	ogen /	R.A.	R.SP Intous	tophy a Me	2 ⁰	anu	million	Nº /	ophylli	Eflex. Keni	∑/ /	
1	Entry	3 more point at 100 miles	Long	10er	, Oou	"/san	* comi	otal Pate F	uner spic	MYRS	Potan	10		Harre. Cer	at chalt Eloc	e flog	e lemi	Lemi	m053	NWn0, Na	a stuct	à k	5 ² 5 ²
57		56 43.734885	9 -88.99083694	15	M	P				Ĺ	<u> </u>					ĺ ,	$\int $	Ť	Ì		$\int $		
58		57 43.734255	7 -88.99084752	13	M	Р								1									
59		58 43.733625		12	141	P P								_									
60 61		59 43.732995 60 43.732365				P											\vdash		-+		+ $+$		
62		61 43.73173				P	1									1							
63		62 43.731104	8 -88.99090043				NO INFORMATION																
64		63 43.739289				P									1						+	-]
65 66		64 43.738659 65 43.738029		12.5	5	Р	DEEP 1							1 1		-							
67		66 43.737398					DEEP														+ $+$		
68		67 43.736768	-88.98993605				DEEP																
69		68 43.736138					DEEP																
70 71		69 43.735508 70 43.734878					DEEP DEEP																
71		70 43.734878 71 43.73424					DEEP																
73		72 43.733617					DEEP																
74		73 43.732987				Р																	
75		74 43.732357			141	P	1							1									
76 77		75 43.731727 76 43.731097				P P	1				1	B	U	1 1									
78		77 43.739911		6		P					<u> </u>	0	0	1 1									
79		78 43.739281	8 -88.98902451	15			DEEP																
80		79 43.738651					DEEP																
81 82		80 43.738021 81 43.737391					DEEP DEEP																
83		82 43.736761					DEEP																
84		83 43.736130					DEEP																
85		84 43.735500					DEEP																
86 87		85 43.734870 86 43.734240					DEEP DEEP																
88		86 43.734240 87 43.733610					DEEP														+		
89		88 43.7329	8 -88.98913054	14		Р																	
90		89 43.732349				Р																	
91 92		90 43.731719 91 43.731089				P P					1	D		1									
92		91 43.731089 92 43.741164				P		1	В	S	1	0	0	2									
94		93 43.740534	4 -88.98813412	5.5		P																	
95		94 43.739904					DEEP									1							
96 97		95 43.739274 96 43.738643					DEEP DEEP							<mark>│ </mark>							+ $+$		
97 98		96 43.738643 97 43.738013					DEEP									-							
99		98 43.737383					DEEP																
100		99 43.736753	4 -88.98819779				DEEP									1							
101			2 -88.98820841				DEEP														+ $+$		
102 103			3 -88.98821902 8 -88.98822963				DEEP DEEP										\vdash		-+		+ $+$		
103			7 -88.98824024				DEEP									1							
105		104 43.733602	5 -88.98825085				DEEP																
106		105 43.732972					DEEP														+	-]
107 108		106 43.732342 107 43.73171	1 -88.98827207 2 -88.98828268		м	P	DEEP									-							
108		107 43.73171				P					1	В	U	1 1		1							
110		109 43.730451				P		V	A	U				2									
111	-	110 43.741787	-88.98724368	3	S	Р	1	1	B	S				1									

	А		Р	Q R	S	Т	U \	/ W	X Y	Z AA	AB	AC AD	AE	AF AG	AH	AI AJ	AK AL
							0						<u> </u>		<u> </u>		
							/					/ /	/				
				<u>a</u> .				/ /		/ / /	/				/ /		
		diton colito	and as	<u>``</u> /									1			miton	
		us low ite ite	S ¹⁵⁰ ye ¹⁰			/	milton			/ / /			CN ^{OOC}		/ /	ater !!	· / > /
		8-5 ¹	JET STO				aler		andmic		ntall	Wate	°∕se ^o		> /	IN NO A	dwee
		and a construction	Stand Se				ar will co	OWN	A ROI CO	OWN	/ ⁰⁰ /	Lon'	atern /	Jeeo Kine	/ /	ather weed	- Porte
		nic solic	Self Sole			C UTO	Sunta	untere it	When Surface	ohno sur	n. /	conti lei	MC MICK	* _ d due /		onda cad	ş.//
		setto sterr	ant take .		3	um.	alow		aglow onsel	amels	/	dis' cleno		COTHE	incult	EMP ata.	/ / /
		in so so	ime Jang	,	CUILLO SP	cat leath	50 gelDe	crispu	aribe selle	pe m ^{de}	325 161		5.		sibi / s	auto actine	
		and the second s	dhor at	~	et junt	AUNIC	Spart at	AUNI	Spart Jis an	anylli Musi	cario	nutto mino.	trisule	with	19XIII5	ill Pe	
	Entry	motific stude solute start stille	nplet nine	A CONTRACTOR	riophy 12	8. 65	. anos	18.	CR. nento	rator sala	10 ⁰	a. ma. n	na ss	inophi	a511-	Kell 2.	
		<u></u>	· / ¿	N	1. Mr.	M	<u> </u>	20 / 20	Filon C	<u>~ / C^r / E^o</u>	<u> / 6°</u>	/ v / v	10	1/19/14	» / S ^W	<u>/ & / & </u>	/ & / &
		111 43.7411569 -88.98725431 9.5 S P		1				_	1	1					_		
131 3.732664 8.8372673 DEP <								_	_								
111 111 113 6.378068 88.87268 0 0 0 0 0 0 0 0 0 0 0 0 0 0 0 0 0 0 0 0 0 0 0 0 0 0 0 0 0 0 0 0 0 0 0 0 0 0 0 0 0 0 0 0 0 0 0 0 0 0 0 0 0 0 0 0 0 0 0 0 0 0 0 0 0 0 0 0 0 0 0 0 0 0 0 0 0 0 0 0 0 0 0 0 0 0 0 0 0 0 0 0 0 0 0 0 0 0 0 0 0 0 0 0 0 0 0 0 0 0 0 0 0 0 0 0 0 0 0 0 0 0 0 0 0 0 0 0 0 <td< th=""><th>115</th><th></th><th></th><th></th><th></th><th></th><th></th><th></th><th></th><th></th><th></th><th></th><th></th><th></th><th>-</th><th></th><th></th></td<>	115														-		
1171 4.378608 4.68970/42 5CP 5 5 5 5 5 5 5 5 5 5 5 5 5 5 5 5 5 5 5 5 5 5 5 5 5 5 5 5 5 5 5 5 5 5 5 5 5 5 5 5 5 5 5 5 5 5 5 5 5 5 5 5 5 5 5 5 5 5 5 5 5 5 5 5 5 5 5 5 5 5 5 5 5 5 5 5 5 5 5 5 5 5 5 5 5 5 5 5 5 5 5 5 5 5 5 5 5 5 5 5 5 5 5 5 5 5 5 5 5 5 5 5 5 5 5 5 5 5 5 5 5 5 5 5 5 5 5 5 5 5 <t< th=""><th>116</th><th></th><th>DEEP</th><th></th><th></th><th></th><th></th><th></th><th></th><th></th><th></th><th></th><th></th><th></th><th></th><th></th><th></th></t<>	116		DEEP														
111 4.75747 8.973266 DEP <	117	116 43.738006 -88.98730742	DEEP														
1319 47.54183 48.877.3897 00 EP 0 0 0 0 0 0 0 0 0 0 0 0 0 0 0 0 0 0 0 0 0 0 0 0 0 0 0 0 0 0 0 0 0 0 0 0 0 0 0 0 0 0 0 0 0 0 0 0 0 0 0 0 0 0 0 0 0 0 0 0 0 0 0 0 0 0 0 0 0 0 0 0 0 0 0 0 0 0 0 0 0 0 0 0 0 0 0 0 0 0 0 0 0 0 0 0 0 0 0 0 0 0 0 0 0 0 0 0 0 0 0 0 0 0<	118															$ \qquad \qquad$	
111 010 47.24685 49.87.4967 0EP 0 0 0 0 0 0 0 0 0 0 0 0 0 0 0 0 0 0 0 0 0 0 0 0 0 0 0 0 0 0 0 0 0 0 0 0 0 0 0 0 0 0 0 0 0 0 0 0 0 0 0 0 0 0 0 0 0 0 0 0 0 0 0 0 0 0 0 0 0 0 0 0 0 0 0 0 0 0 0 0 0 0 0 0 0 0 0 0 0 0 0 0 0 0 0 0 0 0 0 0 0 0 0 0 0 0 0 0 0 0 0 0 0 <th>119</th> <th></th> <th></th> <th></th> <th></th> <th></th> <th></th> <th></th> <th></th> <th></th> <th>\vdash</th> <th></th> <th></th> <th></th> <th></th> <th>\longrightarrow</th> <th><u>├</u>──</th>	119										\vdash					$ \longrightarrow $	<u>├</u> ──
121 43.74658 48.847316 DEEP Image: 1 mining of the second o	120									+ +							
121 4.7.8.22 48.973/17 I DEP I I I I I I I I I I I I I I I I I I I I I I I I I I I I I I I I I I I I I I I I I I I I I I I I I I I I I I I I I I I I I I I I I I I I I I I I I I I I I I I I I I I I I I I I I I I I I I I I I I I I I I I I I I I I I I I I I	122																
128 172 43.72944 49.897402 100 0 0 0 0 0 0 0 0 0 0 0 0 0 0 0 0 0 0 0 0 0 0 0 0 0 0 0 0 0 0 0 0 0 0 0 0 0 0 0 0 0 0 0 0 0 0 0 0 0 0 0 0 0 0 0 0 0 0 0 0 0 0 0 0 0 0 0 0 0 0 0 0 0 0 0 0 0 0 0 0 0 0 0 0 0 0 0 0 0 0 0 0 0 0 0 0 0 0 0 0 0 0 0 0 0 0 0 0 0 0 0 0 0 0 0 0 0 0 0 0 0 0 0 0 0 0 0 0 0 <t< th=""><th>123</th><th>122 43.734225 -88.98737115</th><th>DEEP</th><th></th><th></th><th></th><th></th><th></th><th></th><th></th><th></th><th></th><th></th><th></th><th></th><th></th><th></th></t<>	123	122 43.734225 -88.98737115	DEEP														
128 47.37344 48.8974/34 125.M P P P P P P P P P P P P P P P P P P P P P P P P P P P P P P P P P P P P P P P P P P P P P P P P P P P P P P P P P P P P P P P P P P P P P P P P P P P P P P P P P P P P P P P P P P P P P P P P P P P P P P P P P P P P P P P P P P <th>124</th> <th></th>	124																
121 128 47.371041 88.9874242 0.8 0.8 0.8 0.8 0.8 0.8 0.8 0.8 0.8 0.8 0.8 0.8 0.8 0.8 0.8 0.8 0.8 0.8 0.8 0.8 0.8 0.8 0.8 0.8 0.8 0.8 0.8 0.8 0.8 0.8 0.8 0.8 0.8 0.8 0.8 0.8 0.8 0.8 0.8 0.8 0.8 0.8 0.8 0.8 0.8 0.8 0.8 0.8 0.8 0.8 0.8 0.8 0.8 0.8 0.8 0.8 0.8 0.8 0.8 0.8 0.8 0.8 0.8 0.8 0.8 0.8 0.8 0.8 0.8 0.8 0.8 0.8 0.8 0.8 0.8 0.8 0.8 0.8 0.8 0.8 0.8 0.8 0.8 0.8 0.8 0.8 0.8 0.8 0.8 0.8 0.8 0.8 0.8 0.8 0.8 0.8 0.8 0.8 0.8 0.8 0.8 0.8 <th>125</th> <th></th> <th>├──</th> <th></th>	125															├ ──	
121 47.10741 88.8974284 6.0 0 0 0 0 0 0 0 0 0 0 0 0 0 0 0 0 0 0 0 0 0 0 0 0 0 0 0 0 0 0 0 0 0 0 0 0 0 0 0 0 0 0 0 0 0 0 0 0 0 0 0 0 0 0 0 0 0 0 0 0 0 0 0 0 0 0 0 0 0 0 0 0 0 0 0 0 0 0 0 0 0 0 0 0 0 0 0 0 0 0 0 0 0 0 0 0 0 0 0 0 0 0 0 0 0 0 0 0 0 0 0 0 0 0	126		DEEP												_		
128 128 128 128 128 1 1 1 1 1 1 1 1 1 1 1 1 1 1 1 1 1 1 1 1 1 1 1 1 1 1 1 1 1 1 1 1 1 1 1 1 1 1 1 1 1 1 1 1 1 1 1 1 1 1 1 1 1 1 1 1 1 1 1 1 1 1 1 1 1 1 1 1 1 1 1 1 1 1 1 1 1 1 1 1 1 1 1 1 1 1 1 1 1 1 1 1 1 1 1 1 1 1 1 1 1 1 1 1 1 1 1 1 1 1 1 1 1 <td< th=""><th>127</th><th></th><th></th><th></th><th></th><th></th><th></th><th>_</th><th></th><th></th><th></th><th></th><th></th><th></th><th></th><th></th><th></th></td<>	127							_									
131 132 131 43.741794 48.3863748 7.55 P <t< th=""><th>129</th><th></th><th></th><th>1</th><th></th><th></th><th></th><th></th><th>1</th><th></th><th></th><th></th><th></th><th></th><th></th><th></th><th></th></t<>	129			1					1								
131 131 43.40019 -88.898070 DEEP DEP DEP <th>130</th> <th>129 43.7417794 -88.98637448 7.5 S P</th> <th></th>	130	129 43.7417794 -88.98637448 7.5 S P															
133 132 123 34.3738888	131																
133 A 3730257 -8.864701 DEP D D D D D D D D D D D D D D D D D D D D D D D D D D D D D D D D D D D D D D D D D D D D D D D D D D D D D D D D D D D D D D D D D D D D D D D D D D D D D D D D D D D D D D D D D D D D D D D D D D D D D D D D D D D D D D D D D D								_									
138 138 43,739828 >88.98427 DEFP <th>134</th> <th></th>	134																
136 135 43.73798 38.9804307 DEP <th>135</th> <th></th>	135																
138 137 43.736738 68.98964954 DEEP Image: Constraint of the constrai	136																
138 43.786/078 88.8864707 DEEP	137							_									
140 139 43.734776 -98.9864080 DEEP DEEP<								_									
141 141 3734847 -89.8964942 DEP									-								
143 142 43.733871 -88.9865128 DEP DEP <th>141</th> <th></th>	141																
144 143 43.732969 -88.98652331 DEEP	142																
145 144 43.732967 -98.9863394 DEEP DEEP<	143										$ \rightarrow $					\vdash	
146 145 43.731066 -88.9865447 13.1M P P P P P P P P P P P P P P P P P P P P P P P P P P P P P P P P P P P P P P P P P P P P P P P P P P P P P P P P P P P P P P P P P P P P P P P P P P P P P P P P P P P P P P P P P P P P P P P P P P P P P P P P P P P P P P P P											\vdash		$\left \right $		-	<u>├──</u>	
148 147 43.7304362 -88.9865652 6 R P 1 1 1 1 1 1 1 1 1 1 1 1 1 1 1 1 1 1 1 1 1 1 1 1 1 1 1 1 1 1 1 1 1 1 1 1 1 1 1 1 1 1 1 1 1 1 1 1 1 1 1 1 1 1 1 1 1 1 1 1 1 1 1 1 1 1 1 1 1 1 1 1 1 1 1 1 1 1 1 1 1 1 1 1 1 1 1 1 1 1 1 1 1 1 1 1 1 1 1 1 1 1 1 1 1 1 1 1 1 1 1 </th <th>146</th> <th></th> <th></th> <th></th> <th></th> <th></th> <th></th> <th></th> <th>1</th> <th>+ +</th> <th>\vdash</th> <th></th> <th></th> <th></th> <th></th> <th></th> <th></th>	146								1	+ +	\vdash						
148 147 43.7304362 -88.9865652 6 R P 1 1 1 1 1 1 1 1 1 1 1 1 1 1 1 1 1 1 1 1 1 1 1 1 1 1 1 1 1 1 1 1 1 1 1 1 1 1 1 1 1 1 1 1 1 1 1 1 1 1 1 1 1 1 1 1 1 1 1 1 1 1 1 1 1 1 1 1 1 1 1 1 1 1 1 1 1 1 1 1 1 1 1 1 1 1 1 1 1 1 1 1 1 1 1 1 1 1 1 1 1 1 1 1 1 1 1 1 1 1 1 </th <th>147</th> <th></th>	147																
150 149 43.7442924 -88.9854271 3.5 S P 1 1 1 1 1 1 1 1 1 1 1 1 1 1 1 1 1 1 1 1 1 1 1 1 1 1 1 1 1 1 1 1 1 1 1 1 1 1 1 1 1 1 1 1 1 1 1 1 1 1 1 1 1 1 1 1 1 1 1 1 1 1 1 1 1 1 1 1 1 1 1 1 1 1 1 1 1 1 1 1 1 1 1 1 1 1 1 1 1 1 1 1 1 1 1 1 1 1 1 1 1 1 1 1 1 1 1 1 1 1 1 <td< th=""><th>148</th><th>147 43.7304362 -88.98656582 6 R P</th><th></th><th>1</th><th></th><th></th><th></th><th></th><th>1</th><th>1</th><th></th><th></th><th></th><th></th><th></th><th></th><th></th></td<>	148	147 43.7304362 -88.98656582 6 R P		1					1	1							
151 43,7436622 -88,9854733 2.5<	149			1 V	A	D				+				1		$ \qquad \qquad$	
151 43.743032 -88.985484 3 P 1 1 2 1 1 1 1 1 1 1 1 1 1 1 1 1 1 1 1 1 1 1 1 1 1 1 1 1 1 1 1 1 1 1 1 1 1 1 1 1 1 1 1 1 1 1 1 1 1 1 1 1 1 1 1 1 1 1 1 1 1 1 1 1 1 1 1 1 1 1 1 1 1 1 1 1 1 1 1 1 1 1 1 1 1 1 1 1 1 1 1 1 1 1 1 1 1 1 1 1 1 1 1 1 1 1 1 1 1 1 1 1 1	150			1						1	\vdash		$\left \right $		4	<u>├──</u>	
153 152 43.7424018 -88.98549444 7.5 P 1 1 1 1 1 1 1 1 1 1 1 1 1 1 1 1 1 1 1 1 1 1 1 1 1 1 1 1 1 1 1 1 1 1 1 1 1 1 1 1 1 1 1 1 1 1 1 1 1 1 1 1 1 1 1 1 1 1 1 1 1 1 1 1 1 1 1 1 1 1 1 1 1 1 1 1 1 1 1 1 1 1 1 1 1 1 1 1 1 1 1 1 1 1 1 1 1 1 1 1 1 1 1 1 1 1 1 1 1 1 1	152			1					-		\vdash		$\left \right $		1		
154 153 43.7417171 -88.98550528 15 M P Image: Constraint of the constra	153	152 43.7424018 -88.98549464 7.5 S P							1								
156 155 43.7405113 -88.98552656 DEEP DEE	154	153 43.7417717 -88.98550528 15 M P							1								
157 156 43.7398811 -88.98553721 DEEP DEE	155										$ \rightarrow $					\vdash	
158 157 43.739251 -88.98554785 DEEP											\vdash		\vdash		-	<u> </u>	
159 158 43.7386208 -88.98555849 DEEP DEE	158									+ +	\vdash		$\left \right $				
160 159 43.737906 -88.98556913 DEEP	159																
162 161 43.7367303 -88.98559041 DEEP DEE	160	159 43.7379906 -88.98556913	DEEP														
162 43.7361001 -88.98560105 DEEP DE	161										\square						
164 163 43.7354699 -88.98561168 DEEP D																├ ──	
165 164 43.7348397 -88.98562232 DEEP DE										+ +						<u>├──</u>	├──┤──┨
166 165 43.7342095 -88.98563296 DEEP	165																
	166																

A		Q R S T U V W X Y Z AA AB AC AD AE AF AG AH AI AJ AK AL
	ry <u>58000000000000000000000000000000000000</u>	
	Ty same by the second	
	station statistic statistics	
	10 ¹⁰ 51 ¹⁰	
	add and a start of	S. Car 1. Car
	CON SCOT NI A	/ '20 ⁶ / 40
	work stor. stor	5 ¹ / c ¹ /
	See See See See	/
	out ree set rolling	
_	ind ide inde start get get	3 the start of the
1 Ent	ry same direction of the contract of the contr	Comparison Magnetic and
167	166 43.7335794 -88.9856436 DEEP	
168	167 43.7329492 -88.98565424 DEEP	
169	168 43.732319 -88.98566487 DEEP	
170 171	169 43.7316888 -88.98567551 13.5 M P 170 43.7310587 -88.98568615 9.5 M P	
172	171 43.7304285 -88.98569678 8 M P	
173	172 43.7297983 -88.98570742 6.5 S P	
174	173 43.7442846 -88.98459347 6 M P	
175 176	174 43.7436545 -88.98460412 8 M P 175 43.7430243 -88.98461478 10.5 M P	
176	176 43.7430243 -08.98401476 10.5 M P	
178	177 43.7417639 -88.98463608 DEEP	
179	178 43.7411338 -88.98464673 DEEP	
180	179 43.7405036 -88.98465738 DEEP 180 43.7398734 -88.98466803 DEEP	
181 182	180 43.7398734 -88.98466803 DEEP 181 43.7392432 -88.98467868 DEEP	
183	182 43.7386131 -88.98468933 DEEP	
184	183 43.7379829 -88.98469998 DEEP	
185	184 43.7373527 -88.98471063 DEEP	
186 187	185 43.7367225 -88.98472128 DEEP 186 43.7360924 -88.98473193 DEEP	
188	187 43.7354622 -88.98474257 DEEP	
189	188 43.734832 -88.98475322 DEEP	
190	189 43.7342018 -88.98476387 DEEP	
191 192	190 43.7335717 -88.98477452 DEEP 191 43.7329415 -88.98478516 DEEP	
193	192 43.7323113 -88.98479581 DEEP	
194	193 43.7316811 -88.98480645 12 S P	
195	194 43.7310509 -88.9848171 9.5 M P	
196 197	195 43.7304208 -88.98482775 8 M P 196 43.7297906 -88.98483839 5.5 S P	
197	190 43.7297900 -68.98463639 5.3 S P	
199	198 43.7436467 -88.98373489 9 M P	
200	199 43.7430166 -88.98374556 11 M P	
201 202	200 43.7423864 -88.98375622 DEEP 201 43.7417562 -88.98376688 DEEP	
202	201 43.7417362 -66.36376666 DEEP	
204	203 43.7404959 -88.9837882 DEEP	
205	204 43.7398657 -88.98379886 DEEP	
206 207	205 43.7392355 -88.98380952 DEEP 206 43.7386053 -88.98382018 DEEP	
207	200 43.7300033 -06.963622016 DEEP	
209	208 43.737345 -88.98384149 DEEP	
210	209 43.7367148 -88.98385215 DEEP	
211 212	210 43.7360846 -88.98386281 DEEP 211 43.7354545 -88.98387346 DEEP	
212	211 43.7354545 -88.98387346 DEEP	
214	213 43.7341941 -88.98389478 DEEP	
215	214 43.7335639 -88.98390543 DEEP	
216	215 43.7329338 -88.98391609 DEEP	
217 218	216 43.7323036 -88.98392674 DEEP 217 43.7316734 -88.9839374 11 M P	
210	217 43.7310432 -88.98394805 9 M P	
220	219 43.7304131 -88.98395871 5.5 S P	
221	220 43.7442692 -88.982855 7 M P	

А		Q	R	S	Т	U	V	W	Х	Y Z	AA AB	AC AD	AE	AF	AG	AH	AI AJ	AK AL
		7	7			-	. /	7		/ /		///	-7	7	7	1	/ /	
	221 43.743639 -88.99286567 9 M P	/ ,							/ /					/ /	/ /	/ /		
	221 43.743639 -88.98286567 9 M P	· / ·				/							. /				State Particles	
	State State State	/					JOI							/ /	/ /	/ /	a nille	
	iste site site				/		nii.		INEEC				SLUND CO	, /	/>		wate.	Need
	and and apple the second					of wate		. The second	t port		Coon	on we	renve	/ 8° /	L'Nºec	/ /	then ged	ondu
	is or diversion of the second			/	JI2	Sia. cutt	ace int	non in	ear unact	INHION	um.	ommula	WOL 10	3NB 101	5	14	ort monte 20	3 [×] //
	stor sector start start			3	um.E	- alon 5.	ansel	, cur	- CION S	sel.	merst	is' clende	231100	COHEC	/ /	incum	and po ta.	
	ist est or read a sime sime		/	EUIMP SP	Cat leat	at sol		SPU Lear	Be selle	10 ²⁰	de Halas a	ens. alli .	SI NO	3/-	nsil	». 	as actine	
	we the we have the we we have a start of the		atte	a willing	O. AUN	o. Spar	opeton	C. AUNI	2.5Pat	us are solving	Mus. cano	a nutter nino	tisur	/ /	myllun	ilexille	onia pe	
1 Entry	Santing State Contract Santing		NO N	Fullness tophylun spi NMP	caum ture SP. Moveau	otan		RANNER POTC	ea porto Below Surace De Stese De Hanent	Ceretonium Ceretonium	a 10000 10	dec annia an	nnia os	, Nijo	1/18/85	, they	° / 3	-22 ² -22 ⁴
222	221 43.743639 -88.98286567 9 M P			N.	/ N'	<u> </u>				0 / 0	80 Hordes Contractions	ali entis Component entis Component entis component Jenna nino Jenna Len	<u> </u>	Forked du	<u> </u>	/ 5	Unternander nur Strennander State Strennander State State Strennander State Strennander State Strennan	<u>/ 5 / 5 </u>
223	222 43.7430088 -88.98287634 10 M P																	
224	223 43.7423787 -88.98288701 DEEP																	
225 226	224 43.7417485 -88.98289768 DEEP 225 43.7411183 -88.98290835 DEEP	+																
227	226 43.7404881 -88.98291901 DEEP	\pm																
228	227 43.739858 -88.98292968 DEEP	_																
229 230	228 43.7392278 -88.98294035 DEEP 229 43.7385976 -88.98295102 DEEP	+					_							\vdash				
231	230 43.7379674 -88.98295102 DEEP	+											1					
232	231 43.7373373 -88.98297235 DEEP																	
233 234	232 43.7367071 -88.98298302 DEEP	—		_														
235	233 43.7360769 -88.98299369 DEEP 234 43.7354467 -88.98300435 DEEP	+	-															
236	235 43.7348166 -88.98301502 DEEP	_																
237	236 43.7341864 -88.98302569 DEEP																	
238 239	237 43.7335562 -88.98303635 DEEP 238 43.732926 -88.98304702 DEEP	+	_															
240	239 43.7322958 -88.98305768 13 M P	-																
241	240 43.7316657 -88.98306834 9 M P																	
242 243	241 43.7442614 -88.98198576 5.5 R P 242 43.7436313 -88.98199644 8.5 M P	1	1	_						1								
244	243 43.7430011 -88.98200712 10 M P	+ '								1								
245	244 43.7423709 -88.9820178 DEEP																	
246 247	245 43.7417407 -88.98202848 DEEP 246 43.7411106 -88.98203915 DEEP	+																
248	240 43.7404804 -88.98204983 DEEP	-																
249	248 43.7398502 -88.98206051 DEEP																	
250 251	249 43.73922 -88.98207119 DEEP 250 43.7385899 -88.98208186 DEEP	—																
252	250 43.7303699 -06.96206100 DEEP	+																
253	252 43.7373295 -88.98210322 DEEP																	
254	253 43.7366993 -88.98211389 DEEP	—		_														
255 256	254 43.7360692 -88.98212457 DEEP 255 43.735439 -88.98213524 DEEP	+-																
257	256 43.7348088 -88.98214592 DEEP																	
258	257 43.7341786 -88.98215659 DEEP	+-												T	[
259 260	258 43.7335485 -88.98216727 16 DEEP 259 43.7329183 -88.98217794 12.5 R P	+																<u> </u>
261	260 43.7436235 -88.98112721 7 M P	2	2							2	1							
262	261 43.7429933 -88.9811379 9 M P	+-																
263 264	262 43.7423632 -88.98114859 DEEP 263 43.741733 -88.98115928 DEEP	+																
265	263 43.7411028 -88.98116996 DEEP	1																
266	265 43.7404726 -88.98118065 DEEP	_																
267 268	266 43.7398425 -88.98119134 DEEP 267 43.7392123 -88.98120202 DEEP	+																
269	268 43.7385821 -88.98121271 DEEP	+																
270	269 43.7379519 -88.9812234 DEEP	_																
271 272	270 43.7373218 -88.98123408 DEEP 271 43.7366916 -88.98124477 DEEP	+										+ $+$ $-$		\vdash				r
272	271 43.7366916 -88.98124477 DEEP	+-																
274	273 43.7354312 -88.98126614 DEEP																	
275	274 43.7348011 -88.98127682 DEEP	+												⊢ Ţ				
276	275 43.7341709 -88.9812875 17 DEEP											1	1					

А		Q	R	S	Т	U	V	W	X Y Z	AA AB	AC AD	AE	AF /	AG AH	H AI AJ	AK AL
		7	1	,							///	7	<u> </u>	/ /		///
	500000 10000 10000 10000000000000000000	/ /									/ / .		/ /			
	276 43.7335407 -88.98129819 13.5 M P	` /				/								/ /	n. Honten water miles	× / /
	Schull Scole Carlos See						. ION					6	/ /		r nille	
	sile sile sile				/		mill		AN ^{eeo}			ine eq	. /	/~ /	Water	Need
	and start and start					of work		. The second	t porte ann	Coon	OL MO	renne		Neec	ther ged	oordu
	il con mic entraite			/		sia. cut	aco	non it	eat curtace unknow	um.	ommu	NOL UN	Me duot		Not mone	\$ ^{\$} /
	stor sector sie			5	umt	alow	ansel	, CUI	olow Stansel	amerst ses	is' clende	allow	ONEL	incu	IL AND NO.	
	in eder seed distince june		/	EUHRE S	Cat leaf	B ^C Gel		apt lear	Be gelle at	nde volas	ens. alli.	51 10	·/ ·	n sibr	BUS actino	
	NO RECE HE ALSO ALSO		at	a willing	O. AUNI	o. Spar	opeton	C. AUMIC	Spar ous are solwill	MUST cano	a nutto nino.	tisur		Allun Hexil	ania pe	
1 Entry	Safeth Julius Contraction Safeth Contraction Safeth Contracts		NO N	a Fullress noomnum st	SP. MURS	Belon Suff	Nº		es prost and a prost of the pro	ara lodeo	deo emno em	nº 05	· Nrioh	Jaiasi	tucker of S2	
277	276 43.7335407 -88.98129819 13.5 M P	\uparrow	~~ / M	, 14,	N	/ Y*	/ <u>v</u> -	/ Y ⁻	est op and a start of the start	ndenesun cont	ali entitic control water entitic control wa	<u> </u>	Forked auch	4 4	N. Vorten water num N. Vorten water num S. Bush postinge 555 S. Bush postinge 555 S. Bush postinge 555 S. Bush postinge 555	
278	277 43.7436158 -88.98025798 5 S P															
279	278 43.7429856 -88.98026868 7.5 M P															
280 281	279 43.7423554 -88.98027938 DEEP 280 43.7417252 -88.98029008 DEEP	_								+ +			<u>├</u> ─-			+
282	281 43.7410951 -88.98030077 DEEP															
283	282 43.7404649 -88.98031147 DEEP															
284 285	283 43.7398347 -88.98032217 DEEP 284 43.7392045 -88.98033286 DEEP	+								+	+					+
286	285 43.7385744 -88.98034356 DEEP															
287	286 43.7379442 -88.98035425 DEEP															
288 289	287 43.737314 -88.98036495 DEEP 288 43.7366838 -88.98037564 DEEP	_								+						+ $-$
290	289 43.7360838 -88.98037504 DEEP															
291	290 43.7354235 -88.98039703 DEEP															
292	291 43.7347933 -88.98040772 DEEP 292 43.7341631 -88.98041841 14.5 M P															
293 294	292 43.7341631 -88.98041841 14.5 M P 293 43.733533 -88.98042911 8 S P															
295	294 43.743608 -88.97938876 5 M P	2	2						2 2	2						
296	295 43.7429778 -88.97939946 8 M P	_														
297 298	296 43.7423477 -88.97941017 DEEP 297 43.7417175 -88.97942088 DEEP															
299	298 43.7410873 -88.97943158 DEEP															
300	299 43.7404571 -88.97944229 DEEP	_	_													
301 302	300 43.739827 -88.97945299 DEEP 301 43.7391968 -88.9794637 DEEP	_	-													
303	302 43.7385666 -88.9794744 DEEP															
304 305	303 43.7379364 -88.97948511 DEEP	_	_													
305	304 43.7373063 -88.97949581 DEEP 305 43.7366761 -88.97950651 DEEP															
307	306 43.7360459 -88.97951722 15 M P															
308	307 43.7354157 -88.97952792 14.5 M P															\square
309 310	308 43.7347856 -88.97953862 13 M P 309 43.7341554 -88.97954932 4.5 R P	-														+
311	310 43.7429701 -88.97853025 7 M P															
312	311 43.7423399 -88.97854096 8.5 M P	1	1						1							
313 314	312 43.7417097 -88.97855168 10 M P 313 43.7410795 -88.97856239 11 M P		1							+			\vdash			+ $+$ $+$
315	314 43.7404494 -88.97857311 11.5 M P															
316	315 43.7398192 -88.97858382 15 DEEP															
317 318	316 43.739189 -88.97859454 DEEP 317 43.7385588 -88.97860525 DEEP	_								+ +	+ $+$ $-$					+ $+$ $+$
319	318 43.7379287 -88.97861596 DEEP															
320	319 43.7372985 -88.97862667 DEEP															
321 322	320 43.7366683 -88.97863739 DEEP 321 43.7360382 -88.9786481 14 M P	_								+ +			<u>├</u> ─-			+
323	322 43.735408 -88.97865881 13 M P															
324	323 43.7347778 -88.97866952 11 M P															
325 326	324 43.7429623 -88.97766103 4.5 M P 325 43.7423321 -88.97767175 7.5 M P		2						1 2	1						+ $-$
320	325 43.7423321 -88.97767175 7.5 M P 326 43.7417019 -88.97768248 9 M P		د						2				\vdash			+
328	327 43.7410718 -88.9776932 10 M P															
329 330	328 43.7404416 -88.97770393 10.5 M P 329 43.7398114 -88.97771465 11 M P	_									<u> </u>					
330	329 43.7398114 -88.97771405 11 M P 330 43.7391813 -88.97772537 11.5 M P	+														
									· · · · ·							

^		Q	R	0	Т	U	V	W	v	ΥZ	AA A	3 AC	AD AE	AF	AG	۸Ц	A1 1	A 1	AK	
A	I J K L M N O P	<u> </u>		S		U	V	vv	X	Y Z	AA AI				AG	АП	AI	AJ	AN	AL
	331 43.7385511 -88.9777361 18.5 M P	/	/								/ /				/	/	/	/	/	/
	331 43.7385511 -88.9777361 18.5 P		/				/ /					/ /	/ / .	/ /	/ /	/ /	/ /	' /	· /	
		š /										/ /	/ /		/	/	/	e nitoli sale - Solo solo - Solo	/	/
	i i i i i i i i i i i i i i i i i i i	/				/ .							International and a state of the state of th	/	/ .	/ .	/ /	milto.	/ /	/
					/		illor			es contraction of the second s		.	International and the second s	. /	. /	/		4 1 1 1 1 1 1 1 1 1 1 1 1 1 1 1 1 1 1 1	6	, /
	5 ⁵					Jet.	/		dwe			tall	Ster 8	<u>۶</u> /	6		NO	/.	AWEE	/
	and sold sold sold sold sold sold sold sol					jan water	. /	M	2001	a wr	/	\sim	St n rorn	/ e ⁰ /	XXN00	/ /	iner /	S /	on ^o	
	is of the second			/	caum Euro	senvator	co inter	^{0*} / 1/2*	ad pond Selon Sura Sparser Harrer	eeseumoum teus alse ceratoryuun ceratoryuun	un.	/ /5	Into washe washe	×240 (8	50 /	14	o ¹ / 10	*	×/	/
	stor stor store			1.	N. S. S.	IN SU	cel ^{NI}	Crites	NN SU	cel ^{NI}	/ ⁶¹⁵¹ / 62	100	ander and	/ Heo	/ .	, um	120.	1.5%	/ /	
	be be located and be			Fulless ophyllum sp	catul it	300 1	or a	JUS R	8 ¹⁰ / 0	ent hous alse Ceratophylum	Jen 13550		Ste Smia	(4°. /	1	pino / a	JEN IN	ato		/
	Safet and Contract of Contract Safet Contracts			Fullies spin	Neal	-2150	mon	Neal	2150	algae	1 249 /	ade. Italii	N. John Jul	<u>e</u> /	/ m ³	115	0000	/	/ .	/
	1 1 1 1 1 1 1 1 1 1 1 1 1 1 1 1 1 1 1		ate	WIIII.	O. AU.	.58	oeto.	AU	SP"	ous only	MUL Ca	nut	min trise	/ /	anythe /	Het !!!	ania t			
1 Entry	state state state			op" / re		ar Jan		<u>مرم الم</u>	- net	" anato" as	a. Ngeo /	ndeo	ino mino	is in	N	s`	» / N	2	3	
	<u></u>	$-\sqrt{\sim}$	2 14	W.	NN.	<u> </u>	190	<u> </u>	Fillo.	/ 0° / 0′	/ 🖓 / 🗸	/ v ^e	/ 10. / 10	/ MM	/ No.	<u>/ 5^w</u>	/ & /	<u>/ - 5 /</u>	1 8 1	/ 59 th
332	331 43.7385511 -88.9777361 18.5 M P	_																		
333	332 43.7379209 -88.97774682 12.5 M P												↓	1						
334	333 43.7372907 -88.97775754 13 M P											_	↓ ↓ ↓ ↓	1					\rightarrow	
335	334 43.7366606 -88.97776826 13 M P											_	↓ ↓						\longrightarrow	
336 337	335 43.7360304 -88.97777898 12.5 M P	<u> </u>					_						<u> </u>							
337	336 43.7354002 -88.9777897 11.5 M P	1				1	В	U	1	1		_	↓ ↓ ↓ ↓ ↓						\rightarrow	
338	337 43.73477 -88.97780042 9 M P	1								1		_	+						\rightarrow	
339	338 43.7423243 -88.97680255 4 S P								1	1			1							
340	339 43.7416942 -88.97681328 7.5 S P 340 43.741064 -88.97682401 8.5 M P	1	1	B	U					1	1		<u>↓ </u>	+						
341												-	<u>↓ </u>						\rightarrow	
342 343	341 43.7404338 -88.97683475 9 M P 342 43.7398036 -88.97684548 9.5 M P	_											<u>↓ </u>	+						
343	342 43.7398036 -88.97684548 9.5 M P 343 43.7391735 -88.97685621 10 M P	+-										_	+					+	-+	
345	343 43.7391735 -86.97686694 11 M P	+											<u> </u>							
345	344 43.7385433 -88.97680694 11 M P 345 43.7379131 -88.97687767 11.5 M P	1								1		-	1 1	+ +				+	+	
347	346 43.737283 -88.9768884 11.5 M P	—											1 1	+					-+	
348	347 43.7326528 -88.97689914 11.5 M P																			
349	348 43.7360226 -88.97690987 NO INFORMATION																			
350	349 43.7353924 -88.9769206 10 M P	1				1	В	U		1				1				-		
351	350 43.7347623 -88.97693133 9 M P	<u> </u>					<u> </u>	Ŭ.										-		
352	351 43.7410562 -88.97595482 5 M P								1											
353	352 43.740426 -88.97596557 7 M P	-																-		-
354	353 43.7397959 -88.97597631 7.5 M P	-																-		-
355	354 43.7391657 -88.97598705 8.5 M P																			
356	355 43.7385355 -88.97599779 9 M P																			-
357	356 43.7379053 -88.97600853 9.5 M P																			
358	357 43.7372752 -88.97601927 9.5 M P																			
359	358 43.736645 -88.97603001 8.5 S P								_											
360	359 43.7360148 -88.97604075 9.5 M P	1				1	В	U												
361	360 43.7353846 -88.97605149 9 M P	1								1										
362	361 43.7347545 -88.97606223 8.5 M P													1					-+	
363	362 43.7341243 -88.97607297 6 M P	1							2	1				1					-+	
364	363 43.7397881 -88.97510714 4 M P												<u> </u>							
365	364 43.7391579 -88.97511789 6.5 M P					1	В	U				-	<u> </u>	<u> </u>						
366	365 43.7385277 -88.97512864 7 M P	- 2	1	B	U		_		2	2	1	1	1	1						
367 368	366 43.736007 -88.97517163 8 R P	$-\frac{1}{4}$				1				4			<u>↓ </u>							
300	367 43.7353769 -88.97518238 8 M P 368 43.7347467 -88.97519313 7.5 M P					1	в	0		1		_	<u>↓ </u>	+						
369 370						4	D		1	1			<u>↓ </u>	+						
370		+ 1				1	U	0	1			_	+			1		+	-+	
371 372	370 43.7334863 -88.97521462 4.5 M P 371 43.7353691 -88.97431328 7 M P	1							2	2		1	<u> </u>			1				
373	371 43.7353691 -86.97431328 7 M P 372 43.7347389 -88.97432403 6.5 M P	- 2	-			1	P		2	2		1	<u> </u>							
373	372 43.7347389 -88.97432403 6.5 M P 373 43.7341087 -88.97433479 6 M P					1	0	0	1	1		-	<u> </u>	+ +						
375	373 43.7341087 -88.97433479 6 M P								1	1			1 1	-				-+	-+	
376	375 43.7353613 -88.97344417 5.5 R P	<u> </u>							1			_	1 1							
377	376 43.7347311 -88.97345494 5 R P	+							1									+	-+	
378	377 43.7341009 -88.9734657 5 M P	1							1				1 1							
									ſ			1	1 I	1						

	А		J	к	L	М	Ν	0 P	Q	R S	Т	U	v w	Х	Y	Z AA	A AB	AC	AD AE	AF AG AH	AI AJ
	~	I	5	Ň	L				$\overline{}$			0									
	Entry			43.73556996	Beenne converse	beatons of	pyd stelos	sone have been as a serie of the series of t		a the second with	aum Euro	P. Sparser of the state of the	automoun automoun or create poter pe	NYES PORT	soon and a soon and a soon a s	open toponiun tenes channun tenes channun tenes	sun Conte	all have been all all all all all all all all all al	5-50-5055 5-50-505400 5-50-50-400 5-50-50-40 1-1-1-1-1-1-1-1-1-1-1-1-1-1-1-1-1-1-1-	Johnson Poly Poly Poly Poly Poly Poly Poly Poly	20-10-10-10-10-10-10-10-10-10-10-10-10-10
	Entry		63	211			$\langle 0_{01} \rangle$	Gal Con	/^0	C MM. M.	MA	/ POL	<u>60. \ 60</u>	, Hall	/ Cer.	/ Che / Y	*°` / v ^e ''	/ ver	MM. Mar	514 58 58	ં/ જે/ જે
	lame	Little Green Lake	1	43.7355696	-88.99691015	3	M P		3								1		1	1 3	
	County	Green Lake	2	43.7349394	-88.99692067	3	M P		2	1 N	D				1		_		1	2	
	VBIC	162500	3		-88.99693119	-	M P	NONNAVIGABLE (PLANTS)	2	V A	D				V		_			V 1	
5 C	ield Crew	06/30/09 Michelle Nault	4		-88.99603051 -88.99604104				2	1 N	S	V A	c	1	2					3	
6 F	Ielu Crew	Michelle Nault Meghan Porzky	5 6		-88.99604104		M P		3	1 N	3	V A	5	-	2		-			3	
8		mognan - Orzky	7		-88.99606209	1.5			2					1		2			1		
9			8		-88.99516138	5.5			2	V N	S			- '	1					3	
10			9		-88.99517192		M P		3	1 B	S			-	2					3	
11				43.7349242	-88.99518246		M P		3	2 N	D	1 B	S		3			1		3	
12			11		-88.995193	2.5			1	1 N	D		-		-	1				1	
13			12		-88.99428171		M P		3	1 N	S				1	2				3	1 1
14			13		-88.99429226		M P		1											1	
15				43.7355467	-88.99430281		M P		2	1 B	S	1 B	S		2			1		2	
16			15		-88.99431335	5	M P		2	2 A	D				2			1		2	
17			16		-88.9943239				2	1 N	S				2				1	-	
18	-		17				M P		2	V N	S				2					1	
19			18		-88.99435554	3.5			3	2 A	D			2	2 3		1	1		2	
20			19		-88.99341258		M P														
21			20		-88.99342314	13									-						
22			21		-88.99343369		M P		2	1 B	U	1 B	U	_	2					2	<u> </u>
23			22		-88.99344425		M P		2	1 B	U			_	2			1			<u> </u>
24			23		-88.99346536	4			3	2 N	S			_	2			1	<u>├───</u>	V 2	<u> </u>
25			24		-88.99347592	4.5			3	1 A	D			-	2			-		V 3	+
26 27			25				191 1		3	2 N	D			_			1	1	├─── │ ───	2	<u>├</u>
27			26 27		-88.99349703 -88.99350758	3.5	M P		3	2 N	S			2	2 2		1		<u>├──</u>	3	<u> </u>
28		├	27			7.5			3	1 B	U			1	3			2		1	+ +
30			20			12			2	10	9			-	1				<u>├───</u>	1	+ +
31				43.7361616		13			<u> </u>					-	- '				<u>├───</u>		+ +
32			31				M P		1	1 B	U			-							
33			32			5.5			3	2 B	U			-	2			1		3	
34			33			3			2	2 N	D			-	2			1	1	1	
35			34				M P		2	2 N	D	1 B	U		2			1		1 1	
36			35		-88.99260684		M P		2	2 N	D	1 B	U		2			1		1	
37			36	43.7323805	-88.9926174		M P		2					1	2			2		1	
38			37		-88.99262797	4			3	1 N	S				3			1		3	
39			38		-88.99263853	3.5			3	1 B	U			1		v		1		1	
40			39		-88.9926491		M P		2					2	2 2		1	1		1	
41			40			12															
42			41																		
43			42		-88.99168489	12															<u> </u>
44			43		-88.99169547	11.5															<u> </u>
45			44		-88.99170604	9.5			1					_				1	L	1	<u> </u>
46			45		-88.99171662	9.5								_							<u> </u>
47			46		-88.99172719	8			1	1 B	U			_	-					1	<u> </u>
48			47		-88.99173776		M P		2	1 B	U	1 B	U	_	2				<u> </u>		<u> </u>
49			48			5.5	M P	TERRETTIN	2	1 B	U				2			1	1	2	<u> </u>
50			49	43.7317427	-88.99175891	1		TERRESTRIAL													

A	I J	K	L M N	0	P Q	R	S	Т	U	V	W	X Y Z A	A AB A	C AD	AE /	AF A	G AH	AI AJ
					Bent Street Bent State Contract Contract State S					/	/ /			/ /		/	/ /	' / /
						/									/ /	/ /		
			sdeetone copi date scalore sdeetone copi date scalore Longine mediaterini copi oste -88.99176948 4.5 M		test type the type of the open of the open of the open of the type open of the open of the open of the open of the open open of the open open open open open open open ope									/ /	55 Forded buck Forded buck Forded buck Forded buck Forded buck Forded buck Forded buck			/ / /
			ne	lions										/ /		/ /		» / /
			21101	Calle	TO. Se										/ /	' /	ill	<i>`/ /</i>
			1000	,o-						citton /	/ /	eet posteret per store une out per store store une out per store store une out per store out and unit the store per store out and unit the store per store out and unit the store per store out and unit the store out and uni	sun . sun . seanne anna m	/ /	. /		15	50-000 Hered 50-000 Hered 50-000 Hered
			isite isit						- A	<u>~`/</u>		INEE		Naessalut Naessalut or snalut enna hsura	⁵ /	$/ \sim /$	WOL	
			No.		nuce of				Wale			2010	onu	1. N	/ & /	e / e	\$ 18	10 m
			AN CON	/	Str. 8			/ /	al al	se /	OW	at Proce contr	/00/	150/	Nee	* / 2		<u>_~</u>
			nico onio					12	Below Suff	ace Denselunit Denselunit Porto		et population provide the second seco	sun contail	1. 18° - 1. 18	~/~~/	/ * /	mar / 2	50 000 000 0000 0000 00000000000000000
			ettor lection	/ .	1,4 ² / 2 ⁶ × /		ulless phylum sti	Mr.	10M	500	/ ^{CN}	UN SEPT DE	8 / 8 /	N 10-	/ xe /.	wn /	د / ی	N210
			Ne Ne /		per sto			all	8810 /1	o ^{en} / a	pus /	Ber Dell dell	255° Julio	Stre /	40. (ibili	/ aught	/inato/	~/ /
		samping point nee		6	i dill'		phyllum spir	Neal	60	C/T	10 ³	15 ⁸¹ 19 ²⁰ IIII	x ~ / ~ /	1. / NP	`/_^``/	× /	ecti /a	5 /
		000 100		1.80	and the	120	Mun	AU	SP	etol.	AUL	SPO USO MME MU	ather mil	ic risu	will is	till's ja	6 NOGer	
E a tana		oline inde	itus in a	11.01	Net mer	$\mathcal{S}_{\mathbf{a}}$	phy of	8 / 8	8 [.] / s	⁰⁹ /0	8	P. sonto atop ata	aran na	n ^a ' i	phi/.sh	Kel.	1,4° [
1 Entry		any ann	1. 0 ⁵ 1. 05	Car	· com	Sto NY	1 Mar	1 de	poto.	60	60	alatic Cele Chai	xete / ett. /	on. Ny	Nalo /	Stur /	් /නි	V / \$\$^ / \$\$
51		50 43.7311125	5 -88.99176948 4.5 M	P	~		<u> </u>							1	\sim		2	/ 5/ 5
50		50 45.7511125	-00.99170948 4.5 M	F D	J							2		'			2	
52 53 54		51 43.7380368	3 -88.99078402 12 5	Р														+
53		52 43.7374066		R														+
54		53 43.7367764		Р														
55		54 43.7361462		Ρ														
55 56		55 43.7355161	-88.99082635 15 M	Ρ														
57		56 43.7348859		Р														
57 58		57 43.7342557		Р												1		
59		58 43.7336255		P														+ +
60		59 43.7329954		P														
61		60 43.7323652		P	1				1	B	U							+ + +
62		61 43.731735		P	3	1	В	S	-	5	5	1					3	+ + +
63				г Р	2			0						1				+ + +
63 64				•	2		B	0									2	+
64		63 43.7392894		P	2	1	N	5				2 1 1	2	1	1		1	+
65		64 43.7386593		Р														_
66		65 43.7380291		R														
67		66 43.7373989		R														
68	(67 43.7367687	7 -88.98993605 15 M	Ρ														
69	(68 43.7361386	6 -88.98994665 13 M	Р														
70	(69 43.7355084		R														
71		70 43.7348782		R														
72		71 43.734248		P														
73		72 43.7336179		P														
74		73 43.7329877		P														
75		74 43.7323575		P														
75				P			_				U						1	
76		75 43.7317273			1		В	0						1				
77		76 43.7310971		Р	33		В	S	1	В	U	2		1			2	+
78		77 43.7399119		P	2	2	В	S				2 2	1				2	+
79		78 43.7392818		Р														
80		79 43.7386516			DEEP													
81		80 43.7380214			DEEP													
82		81 43.7373912			DEEP												T	
83	8	82 43.7367611			DEEP													
84	8	83 43.7361309			DEEP											1		
85		84 43.7355007			DEEP											1		
86		85 43.7348705			DEEP												-	+ + +
87		35 43.7348703 36 43.7342403			DEEP									_			_	+ + +
88		43.7342403 87 43.7336102			DEEP												-	+ + +
88				Р	ULLF'									_			_	+
03		43.73298																+
90		89 43.7323498		P	1		B	0	1	В	U							+
91		90 43.7317196		P	1		В	U										4
92		91 43.7310895		Ρ	2	1	В	U				2					1	
93		92 43.7411646			TERRESTRIAL													
94	9	93 43.7405344		Ρ	1												1	
95	9	94 43.7399042		Р														
96	9	95 43.7392741			DEEP													
97		96 43.7386439			DEEP													
98		97 43.7380137			DEEP													
99		98 43.7373835			DEEP													+ + -
		-0.1010000	00.00010710	I														

A	1	J	K	LN	1 N	0	Р	Q R	S	Т	U	V	W	X Y	Z AA AB	AC	AD	AE	AF	AG	AH	AI AJ
							Bent We alwind the Part of the	/ /				/	/ /			/ /						/ /
				-88.98819779														/	/	/	/ /	/ /
				sectoric convolution			DEEP	/								/ /	/ /	/ /	/	/ /	Linger Linger	
					ne	ions		/			/	/ /				/						/ /
					s. /	Call	and se										/	/ /	/	/		· /
				100	/.xe	s ^o						cittor.	/ /				/ /	s /		· /.	s`/	/ 8 /
				1 Sille	151							× / -		dwee .			10	2 /	10	JN'	×/ .	
				NO	123		m ^{uc} D ^o				WOL		/	Sour /		·/	15	121	Nee	Let !	1 & /	Non /
			/	1.00 ¹			INT JOE			/ /	Sial	3 ⁰⁰	now.	en la contra con	non.	/ /.	5° /	Mes / 11	<u>ل</u> ا مح	s ^r / x	ne / 6	`/_e ^c /
				internet and						· / 🖓	N° SU	Un		Sun Un	sun /	NO	~ / ₁₁₀	·/ ۵°	10	/ or	60	Jer"
				lectre lect		/ /	ANN A		15	tun'	Colon	an ^{se}	15	alon nee	ane ses	1.0		St /	incur	X4× /	x0- / X	Not
							ne ing			olcar	all all all		\$ ² / 3	be of a	e 10° 10°	dun	5 / 2	× / sil	^{y,} ∕ &		^{NO} / 58.'	/ /
			phing point Inget	Ine	1.	1.50	nolus	1010 P.3	et vill	spicatum Fra	coars	nogeon cris	~ When	Real Portuges	Soon Claus Insertion Cool	adubia . Wa	, sulla	Forked du	,ilis`	/ 2 ⁸⁰	/ 200 /	Softweed Softweed
		/	ing de	, unde	1.4	Sall /	ed cent	20	nyme	/ ^{3.}	8.51	09 ⁸	8° /	R. NOUL	opin a pri anti	/ ²⁰¹¹ /	2111	ony /	11 ⁰¹	enic	floc /	/ /
1 Entry	,	1 all	P. attil	man 1	an la	¹¹ / 21	e min	1.80%	inor 1	8° / 18	2 10			ane. cet	at chatt leter	mi on	IL NI	× 1383		[/べ	12	5 ² /5 ²
		50			$\sqrt{\sqrt{2}}$	15	<u> </u>	/ ~- / N	· / N	1	<u> </u>		<u> </u>		/ 0 / 4 / 0	/ \	/ Nº	/ ⁶⁴ /	/ 5	15	/ & /	5 / 5
100		99	43.7367534	-88.98819779			DEEP															
101		100	43.7361232	-88.98820841			DEEP															
102		101	43.735493			+	DEEP										+					
103		102	43.7348628			1	DEEP									_	1					
104		103	43.7342327	-88.98824024		1	DEEP									_	1					
105		104	43.7336025	-88.98825085			DEEP															
106		105	43.7329723	-88.98826146			DEEP															
107		106	43.7323421	-88.98827207	13 M	Р																
108		107	43.731712		0.5 M	Р																
109		108	43.7310818	-88.98829329	8 M	Р																
110		109	43.7304516	-88.9883039	3.5 M	Р		2	2 B	S				2	2					2		
111	1	110	43.7417871	-88.98724368			SHALLOW															
112		111	43.7411569	-88.98725431	8 S	Р																
113	1	112	43.7405267	-88.98726493 1	5.5 M	Р																
114		113	43.7398965	-88.98727555 1	6.5		DEEP															
115	1	114	43.7392664	-88.98728618			DEEP															
116		115	43.7386362	-88.9872968			DEEP															
117		116	43.738006	-88.98730742			DEEP															
118		117	43.7373758	-88.98731804			DEEP															
119		118	43.7367457	-88.98732866			DEEP															
120		119	43.7361155	-88.98733929			DEEP															
121		120	43.7354853	-88.98734991			DEEP															
122		121	43.7348551	-88.98736053			DEEP															
123		122	43.734225	-88.98737115			DEEP															
124		123	43.7335948	-88.98738177			DEEP															
125		124	43.7329646	-88.98739239			DEEP															
126		125	43.7323344	-88.987403	14 M	Р								I I								
127		126	43.7317043	-88.98741362	12 M	Р		1												1		
128		127	43.7310741	-88.98742424	9 M	Р											1					
129		128	43.7304439		4.5 R	Р																
130		129	43.7417794		8 S	Р		1			1	В	U									
131		130	43.7411492	-88.98638512	13 M	Р																
132		131	43.740519	-88.98639575	17		DEEP															
133		132	43.7398888	-88.98640638			DEEP															
134		133	43.7392587	-88.98641701			DEEP															
135		134	43.7386285	-88.98642764			DEEP															
136		135	43.7379983	-88.98643827			DEEP															
137		136	43.7373681	-88.9864489			DEEP															
138		137	43.736738	-88.98645954			DEEP															
139		138	43.7361078				DEEP															
140		139	43.7354776	-88.9864808			DEEP															
141		140	43.7348474				DEEP															
142		141	43.7342173	-88.98650205			DEEP															
143		142	43.7335871	-88.98651268			DEEP															
144		143	43.7329569	-88.98652331			DEEP															
145		144	43.7323267	-88.98653394			DEEP							I								
146		145	43.7316966	-88.98654457	12 M	Р																
147		146	43.7310664		9.5 M	Р		1	1 B	U												
148		147	43.7304362	-88.98656582	6 R	Р		1	1 B	U				1								
· · · · ·	-				· · ·																	-

A	l J	К	L N	1 N	0	P	Q	R	S	Т	U	V	W	Х	Y	Z AA	AB	AC	AD AE	E AF	AG AH	AI	AJ
			/			Mentioned are pole for the cose for the cose of the co	/ /					/	· /							/ /			/
			Bergene Contraction of the second		/	DOCK						/ .						/				/ /	/
			Bertonic COPY deserved	5	13	800/3					/	/ /					/	/ /		/ /	Autor and a set of the	/ /	/
				nº'	/ ilotte		/												/ /	· /		» /	/
			Call	· /.	ocia.	Caro Se						. The second	/ /	/ /			/ .	/ .	estalugation Singluctures Nicolaria			/ /	·
			, ie	site		/ s / s						cill*		est pondwest Balow Suntain Balow Suntain Bal	\$ /	on Class Hee		、 /	estal gass stal gass stal gass stal gass stal gass to the stal to the stal to	/ /	all	6	, /
			1 ⁵¹	101		15 150					Jalei	orse Unit		ea pondue Balon Surfa Balon Surfa Balon Surfa Balon Surfa Balon Surfa			AN ¹⁰	`/	estargess Strail doctines Interfection Forte	6	LEN /	dine	/
				∕ <i>∞</i> ?	/	LINU RUC				/ /	selow Sufe Selow Sufe Sparsel	æ /	NIT	Balon Suna Balon Suna		CHALL A	/ ⁰⁰ /	/ /		Ken 1	Holther V Portuged	/ 55% /	ò,
			ic ^{ov}	inc "		e (en ole -				100	ste curto	No Colt		e / ha	, Na	<mark></mark>	× /		er Sty	(dulo. / 4	30' right	0° / we	'/
			ATOT CTO	·	/	A Ler			/		NN SU	CelV.	CUL.	AN SU	Celvi-	APISU A	12	120	/ ⁸⁰ / ⁴⁰	so Jun.	18 19	130 /	/
						ert gran			S.	tur.	sell r	Pens /	ous'	3810.	en ^s	denne	50/	ibia /	char/for	ibilition /	ust nato		/
		int set			6	1. Johns		10	1 spil	Near	1501	Cris	1831	50	100	/ m / Ho	° / "°	× /	~~~/	n ^{str} /st		~ /	/
		000 100	1 AC	1.00 1	120	NO. AS		*/	Mun.	AUL	SPO	retor	AUL	SP0.	15°	anythe Mus	ther	mine	trisu. will	N Lotins	1000 March	/ /	
E a tan t		oline inde	ditue	/	§ 61 / 2	Nee mer	/~	e la	° / 5	· /s		⁶⁹ / 6	^{z.} /0	<u>, /</u> š	© / 3	or 1 10-1 10	all a	na' /	na jophi	5 ⁵⁶ /3	Ker Lin		_/.
1 Entry	50	noing point need		5 ⁶² / 0 ⁶⁷	San	Contr	10101	NY	Mun spice	M	Poto	10	/2°	Filar .	∕c ^{ø\°}	Chia Her	/ en	· / on	NN' K	ale stut	'/ â` / â'	1/2	/ _S d
149	148	43.729806	-88.98657645			DOCK	- (-	Ì	<u> </u>	<u> </u>	<u> </u>	<u> </u>					í İ	í İ				ÍÍ	
150	149	43.7442924	-88.98546271	1.5 S	Р		2 V	N		S				2		V					1		
151	140				P			-						1	-	•				V			
151 152	150		-88.985484		P									1		V							
153	151				P											•							
153	153				г Р																<u>├ </u>		
155	153				г Р														<u>├</u>	-		+ +	
155	154			0.0 111	•	DEEP								┝──┤					<u>├</u>	-		+ +	
156	155					DEEP													<u>├</u>	_	<u>├──</u>	+ +	
157	150					DEEP								┝──┤					<u>├</u>	-		+ +	
159	157					DEEP		_													<u> </u>	+ +	
160	158					DEEP													<u>├</u>	-		+ +	
161	109					DEEP		_															
162	161					DEEP																	
163	162					DEEP		_															
164	163					DEEP		_															
165	164					DEEP		_															
166	165					DEEP		_															
167	165		-88.9856436			DEEP		_															
168	167					DEEP		_															
169	168					DEEP		_															
170	169			13 M	Р	DELF																	
171	170				P			_															
172		43.7304285			P		2	2 B	2		1	B	U								2		
173	172				P		3	1 A		ר		0	0		2						3		-
174	172		-88.98459347		P		2	1 B							2						1		
175	173				P		2		, ·	5					2								
176	174				г Р																<u>├ </u>		
177	175				P																		
178	170				P																<u>├ </u>		
179	178				P																		
180		43.7405036	-88.98465738		P																<u> </u>		
181	180					DEEP																	
182	181					DEEP																	
183	182		-88.98468933			DEEP								+ +									
184	183					DEEP																	-
185	184					DEEP																	-
186	185		-88.98472128			DEEP																	
187	186					DEEP																	
188	187					DEEP												<u> </u>					
189	188					DEEP																	
190	189					DEEP																	
191	190					DEEP																	
192	190		-88.98478516			DEEP																	
193	191			16 M	Р	· · · · · · · · · · · · · · · · · · ·																	
194	193				P																		
195	193		-88.9848171		P		1											-			1		
196	195			0	P		1	1 B	3	J								<u> </u>			1		
197	196		-88.98483839	1.0 10	P		2	1 N		S					2						2		
1 · - · 1	150		30.00 .00000	5	·		~		-						~		1	1	L			1	

A	l J	K	L	M N	0	P	Q	R	S	Т	U	V	W	Х	Y	Z AA	AB	AC	AD AE	AF	AG AH	AI	AJ
								/				/	′ <u>/</u>							/ /		· /	
			-88.98372423		/		/ /	/							/			/					/
				1.	12	800						/ /	/ /				/	/	· /	/ /		/ /	/
				(ns)	ions	\	`/												/ /			* /	/
				atil0 /	Car	and are	/				/ .			/ /			/	/		/		°/ /	/
					, ^e					/		nitto.		6	× /		·		1.3	/ /		/ /3	s /
			1 Sile	100		A AT					1 al	°/		dine			10	`/	123	6	NO	inee	/
			A ^o	AN .		I THE DO					WO		6	/ 00 ¹¹				/ /	1.5 ²⁰ /20	(Nee	/ ^{xer} / e ^b	1 500 /	<u>`</u>
		/	CON	/.c ⁰⁰¹		INT. Jet			/		30 10	8 ⁰⁰ / 5	now.	edi / sace		⁵¹⁰	\sim $/$		1 St Lu ^{NOT}	, ¹⁰	on kner	202 / 30	ž /
			onic x	ion.	/					FILE	SUL	Unn	11 M	SUI	Unn			Nat	840 /	\sim / n^{2}	/ SN / S	50 / ser"	/
			ection 160	· /	/ /	N. A.			131	um'	elon	anse.	5	colon s	, ⁵⁰ /	amei	5° /	ja I	all offer	iricu	and a do	1 200	
		~ / à				ne ind			IIne oic	at all	° /s		SP° AT	6° / 0°	120	10 ⁰⁰ /1	8 18	JD. / 9	5/_7/	silpi / P	Jub ctinic	\$`` /	
		DOIL ILES	Ine		/.50	Indu s		/.*	um ^s	when.	CO ^{BIS}	/or	N/Net	C0813 /	23105	with usky	nera	in ^{ol}	isulta ilur	' silis'	/ ⁶ / 2 ⁶⁰		/
		ing de	Jude	19	ar /	led cent		25/	nyme /cr	2.5 / 5	8 ^{.5} /	09	er /	R. NO	⁰¹ /10	$\mathcal{S}_{\mu\nu} \setminus \mathcal{S}_{\mu\nu} \setminus \mathcal{S}_{\mu\nu}$	anti	2 ⁶⁵	attre offer	ther /	enic Eloc	/ /	/
1 Entry		mp attic	no.		" / 2f	* min	100	NINOY	1 APS	NR3	otan		$^{\prime}$	ane.	6120	chat lete	1 em	· / ani	NIIO I	100 / 100	~ / × / s	1/3	/ 58 ⁴
	5	nping point need	88.98372423		15	entrye here's compete	/~/	Nº/	JIII ESS JUILIN SPE MUM SPE	<u> </u>	Below Suff	ace Densel Invi Densel Invi Densel Invi Porto		est portines Below Surface Below Surface Below Surface Below Surface Below Surface Below Surface	<u> </u>	yen polymun demoesting chara trustes	<u>/ </u>		A TRUE INTOMIN	15	entren pontinent	1 58 /	· 58
198	191	43.7442769	-88.98372423	6.5 M	P	Real Date of the Provide Of the O	2							L								+	
199	198		-88.98373489	8 IVI	Р		2							\vdash	2						1	+ +	
200	199		-88.98374556		P		1														1		
201	200		-88.98375622	11 M	Р		1														1		
200 201 202 203	201		-88.98376688	12 M	Р																		
203	202		-88.98377754	13 M	Р		1														1		
204	203		-88.9837882	15 M	Р																		
205	204		-88.98379886			DEEP									T								
206	205		-88.98380952			DEEP																	
206 207	206		-88.98382018			DEEP																	
208	207	43.7379752	-88.98383083			DEEP																	
209	208	3 43.737345				DEEP																	
210	209					DEEP																	
211	210	43.7360846				DEEP																	-
212	211					DEEP																	
213	212					DEEP																	
214	213		-88.98389478			DEEP																	
215	214		-88.98390543			DEEP																	
216	215		-88.98391609			DEEP	-	_															
217	216			15.5 M	Р	DELI		_															
218	217		-88.9839374	11 M	P																		
219	218		-88.98394805	8.5 M	P		1	1	В						1								
213	210		-88.98395871	4 S	P		2		D	0				1	2								
220 221	218		-88.982855	6 M	P		3							1	2						1		
221	221			8.5 M	P										3								
222 223	222		-88.98287634	9.5 M	P																		
223	222			9.5 M	г Р		1								1								
224															1								
225	224		-88.98289768	11 M	P P		- -													+		+ +	
226	225		-88.98290835	9.5 R	P									\vdash						+		+	
227	226		-88.98291901	15 M	۲	DEED								\vdash						+		+	
228	227		-88.98292968			DEEP	_ <mark> </mark> _															+	
229	228					DEEP																+	
230	229					DEEP	_ <mark> </mark> _															+	
231	230					DEEP																	
232	231		-88.98297235			DEEP																	
233	232		-88.98298302			DEEP																	
234	233		-88.98299369			DEEP																	
235	234		-88.98300435			DEEP																	
236	235		-88.98301502			DEEP																	
237	236					DEEP																	
238	237		-88.98303635			DEEP																	
239	238		-88.98304702	17		DEEP																	
240	239		-88.98305768	-	Р																		
241	240		-88.98306834	7.5 M	Р		2	2	B	U											1		
242	241	43.7442614	-88.98198576	4.5 M	Р		3								2						3		
243	242	2 43.7436313	-88.98199644	8 M	Р		1				1	В	U										
244	243		-88.98200712	9 M	Р		1														1		
245	244		-88.9820178	10 M	Р																		
246		43.7417407		10.5 M	Р																		
																			I		· · · · ·		

A	I J	K	LN	Л N	0	Р	Q R	S	Т	U	V	W	XY	Z AA AB	AC	AD	AE	AF	AG	AH A	AI AJ
						Bent Street Marken Street Street Street Street Street Street Street Street Street Street Street Street Street Street Street Street Street Street Street Street Street Street Street Street Street Street Street Street Street Street Street Street Street Street Street Street Street Street Street Street Street Street Street Street Street Street Street Street Street Street Street Street Street Street Street Street Street Street Street Street Street Street Street Street Street Street Street Street Street Street Street Street Street Street Street Street Street Street Street Street Street Street Street Street Street Street Street Street Street Street Street Street Street Street Street Street Street Street Street Street Street Street Street Street Street Street Street Street Street Street Street Street Street Street Street Street Street Street Street Street Street Street Street Street Street Street Street Street Street Street Street Street Street Street Street Street Street Street Street Street Street Street Street Street Street Street Street Street Street Street Street Street Street Street Street Street Street Street Street Street Street Street Street Street Street Street Street Street Street Street Street Street Street Street Street Street Street Street Street Street Street Street Street Street Street Street Street Street Street Street Street Street Street Street Street Street Street Street Street Street Street Street Street Street Street Street Street Street Street Street Street Street Street Street Street Street Street Street Street Street Street Street Street Street Street Street Street Street Street Street Street Street Street Street Street Street Street Street Street Street Street Street Street Street Street Street Street Street Street Street Street Street Street Street Street Street Street Street Street Street Street Street Street Street Street Street Street Street Street Street Street Street Street Street Street Street Street Street Street Street Street Street Street Street Street Street Street Street Street Stre	/ /	/			/				· /						
			eee eector con dese ector bee eector con dese ector to construe meet eector 06 -88.98203915													/	/ /	/ .	/	/ /	' /
			Ceed sectoric cords of sectorial cords of the sectoric cords of the sectoric cords of the sectoric cords of the sectoric cords of the sectoric cords of the sectoric cords of the sectoric cords of the sectoric cords of the sectoric cords of the sectoric cords of the sectoric cords of the sectoric cords of the sectoric cords of the sectoric cords of the sectoric cords of the sectoric cords of the sectoric cords of the sectoric cords of the sectoric cords of the sectoric cords of the sectoric cords of the sectoric cords of the sectoric cords of the sectoric cords of the sectoric cords of the sectoric cords of the sectoric cords of the sectoric cords of the sectoric cords of the sectoric cords of the sectoric cords of the sectoric cords of the sectoric cords of the sectoric cords of the sectoric cords of the sectoric cords of the sectoric cords of the sectoric cords of the sectoric cords of the sectoric cords of the sectoric cords of the sectoric cords of the sectoric cords of the sectoric cords of the sectoric cords of the sectoric cords of the sectoric cords of the sectoric cords of the sectoric cords of the sectoric cords of the sectoric cords of the sectoric cords of the sectoric cords of the sectoric cords of the sectoric cords of the sectoric cords of the sectoric cords of the sectoric cords of the sectoric cords of the sectoric cords of the sectoric cords of the sectoric cords of the sectoric cords of the sectoric cords of the sectoric cords of the sectoric cords of the sectoric cords of the sectoric cords of the sectoric cords of the sectoric cords of the sectoric cords of the sectoric cords of the sectoric cords of the sectoric cords of the sectoric cords of the sectoric cords of the sectoric cords of the sectoric cords of the sectoric cords of the sectoric cords of the sectoric cords of the sectoric cords of the sectoric cords of the sectoric cords of the sectoric cords of the sectoric cords of the sectoric cords of the sectoric cords of the sectoric cords of the sectoric cords of the sectoric cords of th	/.	/ 2	the transfer of the point of the point of the point of the point of the point of the point of the point of the point of the point of the point of the point of the point of the point of the point of the point of the point of the point of the point of the point of the point of the point of the point of the point of the point of the point of the point of the point of the point of the point of the point of the point of the point of the point of the point of the point of the point of the point of the point of the point of the point of the point of the point of the point of the point of the point of the point of the point of the point of the point of the point of the point of the point of the point of the point of the point of the point of the point of the point of the point of the point of the point of the point of the point of the point of the point of the point of the point of the point of the point of the point of the point of the point of the point of the point of the point of the point of the point of the point of the point of the point of the point of the point of the point of the point of the point of the point of the point of the point of the point of the point of the point of the point of the point of the point of the point of the point of the point of the point of the point of the point of the point of the point of the point of the point of the point of the point of the point of the point of the point of the point of the point of the point of the point of the point of the point of the point of the point of the point of the point of the point of the point of the point of the point of the point of the point of the point of the point of the point of the point of the point of the point of the point of the point of the point of the point of the point of the point of the point of the point of the point of the point of the point of the point of the point of the point of the point of the point of the point of the point of the point of the point of the point of the point of the point of the point of the point of th	/					/			/ /	/ /	' /		/	1000 000 000 000 000 000 000 000 000 00	/ /
				ns)	ions		/											/			/ /
			21	° /	Car.	and are									/	/ /	/ /	· ,	/ /	mille /	
			100		્રે					/ /	citto.			Mundenessi, Const Mundenessi, Const Mundenessesses Mundenessesses Const. Headiness	. /					Le rille Angel Case Po	1.8 /
			A Sile	100		1 1 1 1 1 1 1 1 1 1 1 1 1 1 1 1 1 1 1				1	~/~		due		ji /	10	r/	6	140	/ /	inee
			30	12		MUC DO				NO	/. /	10	, porte		/ /	/ 5/	12/	wee /	Set.	2/3	Ren >
			201			INTER LOCK				and y	a ^{ce} / 5	pm.	eat 100 mon		· /,	s~/_c	No- / JUC	يد/ ۶	\$` / ×	¹⁰⁻ / 0 ²⁰	1,660/
			onio and	£.,					<u></u>	" SUI	Unr	CJ1N	Sun	(SUI)	No	1 840	1.00,	<u></u>	/ Solic	/ 58 /	Jer /
			ectie dec		/ /	ALS. A		15	, un	Celon /	an ^{se}	15	allow anse	ane ses	1:0-1		13 / 3	ii ^{cu}	NY KY	10. 1	° / /
		1. A	an an			ne ing			oi ^{co.}			× / 1		10° 10°	dun (5 /2	silor	/85		° / §	/ /
		DOIL	nee (ne	<i>_</i>	1.50	now		et in	' whe	coars	10h	No.	COAS ENDS .	WILL NERS LETA	inol	isulla		sill's		/ 100 /	
		ing de	, ude	1.4	Sall /	ed ent	20	onyme /	8.5 /	8. 1	098 /	~~ /	R. NOUL NO	" and anti-	2111/	2 ¹¹¹	941, 46	8° / 18	anic /) ⁰⁰ /	/ /
1 Entry		amp attic	n ^g	an la		e onn.	1.80	inor 1	2 18	3 dat	<u>~</u>	1	arrei cerat	chall seter en	ni emi	IN NIN	138	/ won	18	121	58 ² 58 ⁴
		anoing point			15	/ &	10101 P.3	e Fulless	acetum Fur	<u> </u>	Denselunin Denselunin nogeon crist	<u> </u>	Line Constant Constant Constant Constant Constant Constant Constant Constant Constant Constant Constant Constant Constant Constant Constant Constant Constant Constant Constant Constant Constant Constant Constant Constant Constant Constant Constant Constant Constant Constant Constant Constant Constant Constant Constant Constant Constant Constant Constant Constant Constant Constant Constant Constant Constant Constant Constant Constant Constant Constant Constant Constant Constant Constant Constant Constant Constant Constant Constant Constant Constant Constant Constant Constant Constant Constant Constant Constant Constant Constant Constant Constant Constant Constant Constant Constant Constant Constant Constant Constant Constant Constant Constant Constant Constant Constant Constant Constant Constant Constant Constant Constant Constant Constant Constant Constant Constant Constant Constant Constant Constant Constant Constant Constant Constant Constant Constant Constant Constant Constant Constant Constant Constant Constant Constant Constant Constant Constant Constant Constant Constant Constant Constant Constant Constant Constant Constant Constant Constant Constant Constant Constant Constant Constant Constant Constant Constant Constant Constant Constant Constant Constant Constant Constant Constant Constant Constant Constant Constant Constant Constant Constant Constant Constant Constant Constant Constant Constant Constant Constant Constant Constant Constant Constant Constant Constant Constant Constant Constant Constant Constant Constant Constant Constant Constant Constant Constant Constant Constant Constant Constant Constant Constant Constant Constant Constant Constant Constant Constant Constant Constant Constant Constant Constant Constant Constant Constant Constant Constant Constant Constant Constant Constant Constant Constant Constant Constant Constant Constant Constant Constant Constant Constant Constant Constant Constant Constant Constant Constant Constant Constant Constant Constant Constant Constant Constant Constan	0 / 1 / 1	dubia Matri	<u> </u>	ss weed Forked bud Forked bud Naies III Naies III	<u> </u>	1 58	<u>/ % / </u>	none neeneed
247	24	46 43.7411	06 -88.98203915	8.5 R	Р																
248	24			15 M	Ρ		_								+						
249		48 43.7398				DEEP									+						
250	24					DEEP															
251	25					DEEP															
252	25					DEEP															
253		52 43.7373				DEEP															
254	25					DEEP															
255	25					DEEP															
256	25					DEEP															
257	25	6 43.7348	88 -88.98214592			DEEP															
258	25	57 43.7341	86 -88.98215659			DEEP															
259	25	58 43.7335	85 -88.98216727	16 M	Р																
260	25			12 R	Р																
261	21	60 43.7436		6 M	Р		3						2						3		
262	26			8 M	Р		2												2		
263	26	62 43.7423	32 -88.98114859	9 M	Р																
264	26			0.5 M	Р																
265	26	64 43.7411	28 -88.98116996	14 M	Р																
266	26	43.7404	26 -88.98118065	15 M	Ρ																
267	26	6 43.7398				DEEP															
268	26					DEEP															
269		68 43.7385				DEEP															
270	26					DEEP															
271	27					DEEP															
272	27					DEEP															
273		43.7360				DEEP															
274	27					DEEP															
275		43.7348		16 M	Р																
276	27			16 M	Р																
277		76 43.7335		2.5 M	Ρ														T		
278		43.7436		4 S	Ρ		2	1 N	D				2						2		
279	27	78 43.7429		7 M	Ρ		2			2	В	U							1		
280	27			9 M	Ρ																
281		30 43.7417		11 M	Р																
282	28			3.5 M	Ρ																
283	28	32 43.7404		14 M	Ρ																
284	28		47 -88.98032217			DEEP															
285		34 43.7392				DEEP															
286	28					DEEP															
287	28	36 43.7379	42 -88.98035425			DEEP															
288	28					DEEP															
289	28	38 43.7366	38 -88.98037564			DEEP															
290	28					DEEP															
291	29					DEEP															
292	29		33 -88.98040772			DEEP															
293		92 43.7341		15 M	Ρ																
294	29		33 -88.98042911	7 S	Ρ																
295	29	43.743	08 -88.97938876	4 S	Р		2						2 1						2		
· · · · · · · · · · · · · · · · · · ·																					

A	l J	K	L	M N	0	P	Q F	2 2	Т	U	V	W	X Y	Z AA	A AB	AC	AD AE	AF	AG AH	AI AJ
							/ /	/			/	/ /			/ /			/ /		
						20 ⁰	/									/ /	/ /	/ /		' / ,
				15	/ ms		/			/	/ /				/ /			· /		_ / _/
				ation	Callo .	/ / x` / x` /					<u> </u>								illor	
					10						MON /	/ /				/ /	/ /	/ /	/ <u></u> /	′ /. /
			ile'	L Sille	,						TU.		Nee /			» /	1,51		Note /	1.20 /
			1.83	10						Nale	. /		Sugar /		onte	//	1.5%/~	1.00	/ x / x	- dine
			A A	<u>`</u> &`		JAN R				S.	& /	OWN	XX / a	- MIC	/00/	/ /	50 60 B	1 24240 /	He Sev /	01 201
			, c ^{co}	-rile"		1 1 1 1 1 1 1 1 1 1 1 1 1 1 1 1 1 1 1				1 ²⁵¹	Mac Joh	. NO	Net May	MAND /	m.		§ / 34° /	840 /4	0. \ 20m \ 0	J' INCC
			, ton	xio.	/			/	· / <u>%</u>		e Ni	/ CUT	N SU AN	<mark>`</mark> / / á	SV /S	120	<u></u>	, July .		/ [*] *
			16 _{C1} 1.96	~ /	/ /	SUL LOL		1.8	5 atun	all'	ors-	OUS .	celo, celar	1 Jente	1.551	inia'	man for	wither /	En ato /	Nº /
		1.8 2			/ 8	in ding			spice	arl ce	offer the	⁵ / 3	1 cel	10° / 10° /	da /	SM /	ご / ボ / 。	SID / B	or chille is	ž / _ /
		DOIL Wee	1 Che		/ 5 ^{6°°}	, note is		ex	N. No	cpal	ton	NUNIO	coal 5a	° / willing nu	st reto	ainor	isult ilun	` / jilis`,	~~~~~~~~~~~~~~~~~~~~~~~~~~~~~~~~~~~~~~	/ /
		ing de	inde	(m) /	Ser /	e len	.23	E man	18.51	8. 1	090 /	8.4	R. NOU	100 N.	/anti/	2.	atti John	_11°' /	ente Elos	
1 Entry		mp. still	ng.	1.5 1.5	» / "í	* mn.	1.201	which	SPS X	2 10	6. VV			Nat march	ater of	In Su	In with s		N/A	13 /2
	50	npingpoint need	/ 🎖 🔢 /	/ 0° / 0°	15	<u> </u>	101912	Nicophylur Nicophylur	Spicaum Ei	Jasen wat alleeon su alleeon su alleeon su pote	nogeton crist	<u> </u>	Real Portune Beam Suffee R. Starsed Densell R. Starsed Densell R. Starsed Densell	131001100 00000 00000000000000000000000	\sim / \vee	<u>/ v</u>	e saroas Snahudues Snahudues Nyrophylur Nyrophylur	15	othen weed	/ જે / જે
296 297	295	5 43.7429778		7 M	Р	net type mental 25-500 ¹ Period	2					-				1	e saister concerned			
297	296	6 43.7423477	-88.97941017	0.0 IVI	Р		1			1	В	U	<u> </u>			1		7		. ¬
298	297				Р															
299	298		-88.97943158	11.5 M	Р								1							
300	299		-88.97944229	12.5 M	P		1						1 +			1			1	
298 299 300 301	300		-88.97945299	13 M	P								I − − − −			1				
202				15 M	P								┫───┤───			+	<u> </u>			
302 303	301		-88.9794637	15 M	٢	0550							┫───┤───							
303	302		-88.9794744			DEEP							┥──┤──			1	\vdash			
304	303		-88.97948511			DEEP														
305	304		-88.97949581			DEEP							<u> </u>							'
306 307	305	43.7366761	-88.97950651			DEEP														
307	306		-88.97951722			DEEP							1							
308	307		-88.97952792	14 M	Р								1			1				
309	308		-88.97953862	12.5 M	P											1				
310	309			2 R	P								╉──┼──	+ +	-	+		+ -		
310							214	N	0				┫───┤───			+	<u> </u>			'
311	310		-88.97853025	6 M	P		3 V	N	S				┫───┤───	4		1	<u>↓ </u>		3	
312	311		-88.97854096	8 M	Р		1						 			1			1	
313	312		-88.97855168	9.5 M	Р		1			1	В	U							1	
314	313		-88.97856239	10.5 M	Р								<u> </u>							'
315	314	43.7404494	-88.97857311	11 M	Р															
316	315	5 43.7398192	-88.97858382	12 M	Р															
316 317	316		-88.97859454	13 M	Р															
318	317		-88.97860525	13.5 M	P															
319	318		-88.97861596	10.0 10		DEEP														
220	319					DEEP		_	_	-			+ +							
320 321			-88.97862667					_	_	_			-							
321	320		-88.97863739			DEEP							↓							
322 323	321		-88.9786481			DEEP														
323	322		-88.97865881	13 M	Р											1				
324	323	3 43.7347778	-88.97866952	9.5 M	Р								<u> </u>			1		7		. ¬
325	324	43.7429623	-88.97766103	3.5 S	Р		1	1 N	S				1							
326	325		-88.97767175	6.5 M	Р		3	1 B	U				1	1					3	
327	326			8.5 M	P								1			1				
328	327		-88.9776932	9.5 M	P								t → + →			1				
329	328		-88.97770393	10 M	P								┨──┤──	+ +	-	+		+ -		
220	329			10.5 M	P								↓				<u>├──</u>			
330													┫───┤───				<u>↓ </u>			
331	330		-88.97772537	11 M	P								┫──┤──			<u> </u>	<u>├</u> ──			
332	331		-88.9777361	12 M	Р								 			1				l
333	332		-88.97774682	12.5 M	Р															
334	333	3 43.7372907	-88.97775754	12.5 M	Р															. []
335	334			12.5 M	Р								T							
336	335			12 M	Р								1			1				
337	336		-88.9777897	11 M	P								1							
338	337				P		1						<u>†</u> ───		_	-			1	
220					P		2							1		+	<u>├</u> ──		2	
339	338		-88.97680255		P			4 0		-							├			
340	339		-88.97681328	7 M			2	1 B	U		В	U	┫───┤───	1		<u> </u>	<u>├</u> ──		2	
341	340		-88.97682401	8.5 M	Р		1			1	В	U	┥──┤──			1				
342	341		-88.97683475	9 M	Р															
343	342			9 M	Р		1			1	В	U	<u> </u>						1	'
344	343	43.7391735	-88.97685621	10 M	Р		1			1	В	U								
· · · · · · · · · · · · · · · · · · ·																				

А	I J	К	L	M N O	Р	Q	R	S	Т	U	V	W	X Y	Z AA	AB	AC	AD	AE	AF /	AG AH	AI AJ
		•				1	<u> </u>								/	· /	<u> </u>		/	//	
					Present the second second second second second second second second second second second second second second second second second second second second second second second second second second second second second second second second second second second second second second second second second second second second second second second second second second second second second second second second second second second second second second second second second second second second second second second second second second second second second second second second second second second second second second second second second second second second second second second second second second second second second second second second second second second second second second second second second second second second second second second second second second second second second second second second second second second second second second second second second second second second second second second second second second second second second second second second second second second second second second second second second second second second second second second second second second second second second second second second second second second second second second second second second second second second second second second second second second second second second second second second second second second second second second second second second second second second second second second second second second second second second second second second second second second second second second second second second second second second second second second second second second second second second second second second second second second second second second second second second second second second second second second second second second second second second second second second second second second second second second second second second second second second second second second second second second seco	/	/											/ /	/ /	/ / .	
			-88.97686694	Destroit CORM of the total of the second of the total of the total of the total of the total of the total of the total of the total of the total of the total of the total of the total of the total of the total of the total of the total of the total of the total of the total of the total of the total of the total of the total of the total of the total of the total of the total of the total of the total of the total of the total of the total of the total of the total of the total of the total of the total of total of the total of the total of the total of the total of the total of the total of the total of the total of the total of the total of the total of the total of the total of total of the total of the total of total of total of total of total of total of total of total of total of total of total of total of total of total of total of total of total of total of total of total of total of total of total of total of total of total of total of total of total of total of total of total of total of total of total of total of total of total of total of total of total of total of total of total of total of total of total of total of total of total of total of total of total of total of total of total of total of total of total of total of total of total of total of total of total of total of total of total of total of total of total of total of total of total of total of total of total of total of total of total of total of total of total of total of total of total of total of total of total of total of total of total of total of total of total of total of total of total of total of total of total of total of total of total of total of total of total of total of total of total of total of total of total of total of total of total of total of total of total of total of total of total of total of total of total of total of total of total of total of total of total of total of total of total of total of total of total of total of total of total of total of total of total of total of total of total of total of total o	net we have be point to compare						/ /	/			/ /	/ /	/ /			Norther to Sale	
				ions' stion	A CALL	/												/ /	/ /	itoit	
				ocat loca	53 ⁵¹ 10 ⁵²						ittoi				/ /	/ /	/ /.	· /		Norther the sale	
			, site	d site	S A					sian water	e. /		en portued ben portued ben portued ben portued the portue of the portugation the portugation of the portugation the portugation of the portugation	120000 10000 10000 10000 10000 10000 10000 10000 10000 10000 10000 10000 10000 10000 10000 10000 10000 10000 10000 10000 10000 10000 10000 10000 10000 10000 10000 10000 10000 10000 10000 10000 10000 10000 10000 10000 10000 10000 10000 10000 10000 10000 10000 10000 10000 10000 10000 10000 10000 10000 10000 10000 10000 10000 10000 10000 10000 10000 10000 10000 10000 10000 10000 10000 10000 10000 10000 10000 10000 10000 10000 10000 10000 10000 10000 10000 10000 10000 10000 10000 10000 10000 10000 10000 10000 10000 10000 10000 10000 10000 10000 10000 10000 10000 10000 10000 10000 10000 10000 10000 10000 10000 10000 10000 10000 10000 10000 10000 10000 10000 10000 10000 10000 10000 10000 10000 10000 10000 10000 10000 10000 10000 10000 10000 10000 10000 10000 10000 10000 10000 10000 10000 10000 10000 10000 10000 10000 10000 10000 10000 10000 10000 10000 10000 10000 10000 10000 1000000			snallouxe NNick	·/	\sim	Wate	Nee0
			A O	and a start	muc o o					Wat	/. /		LOONU L		COON	/ /	/ x5 ⁸⁵ /	2	Nee	net les /	mon
		/	CON.	1.00 /	INT JOC			/		Below Suff	ace Denselumin Denselumin nogeon crist POTO	now	Real Porter and Participation of the second second second second second second second second second second second second second second second second second second second second second second second second second second second second second second second second second second second second second second second second second second second second second second second second second second second second second second second second second second second second second second second second second second second second second second second second second second second second second second second second second second second second second second second second second second second second second second second second second second second second second second second second second second second second second second second second second second second second second second second second second second second second second second second second second second second second second second second second second second second second second second second second second second second second second second second second second second second second second second second second second second second second second second second second second second second second second second second second second second second second second second second second second second second second second second second second second second second second second second second second second second second second second second second second second second second second second second second second second second second second second second second second second second second second second second second second second second second second second second second second second second second second second second second second second second second second second second second second second second second second second second second second second second second second second second second second second second second second second second second second second second second second second second second	KNOW!	<u>~</u> /		snallducky	e / NC	· / NOL	ren house	2 Neer
			rone	cHOI.	Re Jet				1 thm	IN SU	Cel ^{Um}	CUIN	IN SUI CONT		JI. / S	10	· / 8 ¹⁰	<u>_</u> ~_/	un'	Sol. 638	ALEY
			dec. ye	,e- / /	Letter Alet		/	Se la	atun	3810.	Dens	pus /	Belo, Deus-	derne		ubia)	cman/4	on join	6°/35	ny nata	111
		in se	,o- (reeu	Į į	M. Noires		al Rake Fi	JII SPI	Near	2150	n cris	Neal	and and	ae jum , ex	S / 3	5° / 01.	1100	un ^{su}		Decti Ja Sk	
		and a los	130	IN arts	dru ans			Willin	AU		odetor	C. AU	SP JUST	ony Mus	inthe.	nime	tist 1	WILL RE	All I	18 P Cloder	
1 Entry		mphi itiuu	ngite	oth spine	Nº mme		a line	NI JR	N R	an star	⁸ / ~	5 / 20	Then a	ator ara	tero.	ino mi	no iniop	10125	"ICKO.	$\left \frac{v}{v} \right _{\Omega_{c}}$	3 ×
	5	anoing point hee	/ v	/ 0° / 0° / 5°	<u>/ 6⁰.</u>	140	al Rate P	<u> </u>	<u> </u>	<u> </u>	$\mathbb{Z}^{\mathbb{N}}$	<u> </u>	110 Co	10.14	/ / v°	$/\sqrt{2}$	<u> / MA</u>	140,	5" /	8 8	/ _{\$} \$` / _{\$} \$`
345	344			11 M P		1														1	
346	34			11 M P																	
347 348	340			11 M P 11 M P									-								
349	34			11 M P		1														1	
350	34			10 M P		1	1	B					1							-	
351	350			8 M P		2		0	0								1			2	
352	35			5 M P		3	1	N	S					2 1						3	
353	352			6.5 M P		3														3	
354	353	3 43.7397959	-88.97597631	7 M P		1	1	В	U											1	
355	354	4 43.7391657	-88.97598705	8 M P		2														2	
356	35			9 M P		2														2	
357	356			9 M P		2	2	В	U											1	
358	35			9 M P		1														1	
359	358			8.5 R P									2								
360	359			0 101		-														1	
361 362	360			8.5 M P 7.5 M P		1				1	В	U	-							1	
363	36			5 M P		3					D	0		2						3	
364	363			3 M P		2								-		1				2	
365	364			6 M P		2	1	N	S							1				2	
366	36			-		3	1		S					2		1				3	
367	360	6 43.736007	-88.97517163	7 M P		2	2	В	U					1						2	
368	36			8 M P		2														2	
369	368	A		6.5 M P		3				1	В	U	;	-	_					1	
370	369			5.5 M P		2	1		U					2	_					2	
371	370			3.5 M P		3	1	В	U						_					3	
372	37			7 M P 55 M P		2				1	В	U								1	
373	37:			5.5 M P 5 M P		3	2	N	D	V	N	S		3	-	+				2	
374 375	37:			4 M P		2	2		S	v	IN	3			-				1	3	
376	37			4.5 R P		2			0							1					
377	37			4.5 R P		2										1				2	
378	37			4.5 M P		2							1 3	2		1				1	
010	31		-00.373-037	-1.0 IVI F	1	2								-	1	1	1				

	-	1 1					-	· · · ·									······································
A	1	J K	L M	N O P	Q	R S	Т	U	V W	X	ΥZ	AA A	B AC AE	AE AF	AG	AH AI	AJ AK
		58 Pro Part Inte	2-88.99691015 3.50 M	5 - 50 - CO - CO - CO - CO - CO - CO - CO - C	Laberto Bar	d Pore suiters	plaum fur	side water mild	BOTCE POT	Real Portuge	d seeuwoon os asse centronnu centronnu centronnu centronnu centronnu centronnu centronnu centronnu centronnu centronnu centronnu centronnu centronnu centronnu centronnu centronnu centronnu centronnu centronnu centronnu centronnu centronnu centronnu centronnu centronnu centronnu centronnu centronnu centronnu centronnu centronnu centronnu centronnu centronnu centronnu centronnu centronnu centronnu centronnu centronnu centronnu centronnu centronnu centronnu centronnu centronnu centronnu centronnu centronnu centronnu centronnu centronnu centronnu centronnu centronnu centronnu centronnu centronnu centronnu centronnu centronnu centronnu centronnu centronnu centronnu centronnu centronnu centronnu centronnu centronnu centronnu centronnu centronnu centronnu centronnu centronnu centronnu centronnu centronnu centronnu centronnu centronnu centronnu centronnu centronnu centronnu centronnu centronnu centronnu centronnu centronnu centronnu centronnu centronnu centronnu centronnu centronnu centronnu centronnu centronnu centronnu centronnu centronnu centronnu centronnu centronnu centronnu centronnu centronnu centronnu centronnu centronnu centronnu centronnu centronnu centronnu centronnu centronnu centronnu centronnu centronnu centronnu centronnu centronnu centronnu centronnu centronnu centronnu centronnu centronnu centronnu centronnu centronnu centronnu centronnu centronnu centronnu centronnu centronnu centronnu centronnu centronnu centronnu centronnu centronnu centronnu centronnu centronnu centronnu centronnu centronnu centronnu centronnu centronnu centronnu centronnu centronnu centronnu centronnu centronnu centronnu centronnu centronnu centronnu centronnu centronnu centronnu centronnu centronnu centronnu centronnu centronnu centronnu centronnu centronnu centronnu centronnu centronnu centronnu centronnu centronnu centronnu centronnu centronnu centronnu centronnu centronnu centronnu centronnu centronnu centronnu centronnu centronnu centronnu centronnu centronnu centronnu centronnu centronnu centronnu centronnu centronnu centron	ndenesun . Co	Judi Stentonen Judi Stentonen Judi Stentonen Stateste Stateste	onnon weeneed	howed and howed and howed and howed and howed and how and how and how and how and how and how and how and how and how and how and how and how and how and how and how and how and how and how and how and how and how and how and how and how and how and how and how and how and how and how and how and how and how and how and how and how and how and how and how and how and how and how and how and how and how and how and how and how and how and how and how and how and how and how and how and how and how and how and how and how and how and how and how and how and how and how and how and how and how and how and how and how and how and how and how and how and how and how and how and how and how and how and how and how and how and how and how and how and how and how and how and how and how and how and how and how and how and how and how and how and how and how and how and how and how and how and how and how and how and how and how and how and how and how and how and how and how and how and how and how and how and how and how and how and how and how and how and how and how and how and how and how and how and how and how and how and how and how and how and how and how and how and how and how and how and how and how and how and how and how and how and how and how and how and how and how and how and how and how and how and how and how and how and how and how and how and how and how and how and how and how and how and how and how and how and how and how and how and how and how and how and how and how and how and how and how and how and how and how and how and how and how and how and how and how and how and how and how and how and how and how and how and how and how and how and how and how and how and how and how and how and how and how and how and how and how and how and how and how and how and how and how and how and how and how and how and how and how and how and how and how and how and how and how and how and how and how and how and how and how and how and how and how and how and how and how and how and how and how and how	schweed normality of the second	ater mind
1 Entry		mphi stitut	nojiti zotr	mine male mine		al inopi		stamo	/5 ⁵⁵ /5	or men	anator /	ator nata	udeo stero	annia annia wi	or	S' JEKE A	» / J / J
		5 5 T	<u>/ \\$` / \$`` /</u>	0. 1 50 / 5	/ <0	NU. W.	<u></u>	<u> </u>	<u> 20 / 20 </u>	110	/ ^ ~		~~~~~~~~~~~~~~~~~~~~~~~~~~~~~~~~~~~~~~	6. / Ve. / MM	14:03	/ 5 / 5	/ ॐ / ॐ
2 Name	Little Green	1 43.73556962	2 -88.99691015 3.50 M	P	1						1					1	└──┤
3 County	Green Lake	2 43.73493944	4 -88.99692067 3.50 M	Р	1	1 B	U			1						1	
4 WBIC	162500		6 -88.99693119 1.50 M	P	2	1 B	S			2	2			2 1		1	
5 Date	06/30/10	4 43.73619216		P	2					1	1			1		1	
6 Field Crew	MN MB		9 -88.99604104 4.50 M	P	2	1 B	U				2			1		2	
7		6 43.73493181		P	2	1 B	U				2			1		2	
8			3 -88.99606209 1.50 S	P	1	1 B	S			1			1			1	
9			3 -88.99516138 6.00 M	P	2						2		1			1	
10			5 -88.99517192 6.00 M	P	2						2					2	
11		10 43.73492417	7 -88.99518246 5.00 M	P	2						2			1		2	
12		11 43.73429399	9-88.99519300 2.00 S	P	2	1 N	S			1		1	2	1		2	
13		12 43.73680706		P	2	1 B	U				1					2	
14		13 43.73617688		P													
15		14 43.73554670		P	2	1 B	U				1			1		2	
16		15 43.73491653		Р	1						1			1			
17		16 43.73428635		Р	2	1 A	S				2		1	1		1	
18		17 43.73302599		Р	2	1 N	S			1	2			1 2		1	
19		18 43.73239581		P	2	1 A	D			2	2			1		1 1	
20		19 43.73679941		P	2		_				1					2	
21		20 43.73616923		P	-											_	
22		21 43.73553905		P	2			1 B	11		1			1		2	
23		22 43.73490887		P	2	1 A	D	10	Ŭ		2					1 2	
24		23 43.73364852		P	2	- 17					2	1		1		V 2	
25		24 43.73301834		P	2	1 A	D			1	2			1		2	
26		25 43.73238816		P	2	1 N	S			2	2			1		2	
27		26 43.73175799		P	3	1 11	3			1	2			2		2	
28		27 43.73112781		P	2					- '	2			1 2		2	<u> </u>
29		28 43.73742193		P	2						2			1 2		1	
30		29 43.73679175		P						-						1	
31	-	30 43.73616157		P						<mark>┥ </mark>		+ +					<u> </u>
32		31 43.73553139		P	1	1 B	U			1		+ +				4	<u> </u>
33		31 43.73553139		P D		2 N	S	1 0		 	2	+		1		2	<u> </u>
33		32 43.73490122			3	2 N 1 A	D	1 B	U	1	2	+ +				2	⊢
35	_			P	1	1 A 2 N	S	1 B		 	- 1	+		-			⊢ −−−
		34 43.73364086			2				0	┫──┤	1	+		1			⊢−−−
36	-	35 43.73301068			2	2 A	D	1 B	3		•	+		1		1	⊢ – – – – – – – – – – – – – – – – – – –
37	-	36 43.73238051		<u>۲</u>	2	4 11	0			1	2	+		1		1	⊢ – – – – – – – – – – – – – – – – – – –
38	-	37 43.73175033		<u>۲</u>	2	1 N	S D			┫──┤	2	+		2			⊢ – – – – – – – – – – – – – – – – – – –
39	-	38 43.73112015		<u>۲</u>	2	V A	D				2	+		1		V	⊢ – – – – – – – – – – – – – – – – – – –
40	-	39 43.73048997		<u>۲</u>	2					1	2	+		2		1	⊢ – – – – – – – – – – – – – – – – – – –
41		40 43.73741426		P						<mark>- </mark>		+ +					⊢ – –
42		41 43.73678408		Deep						┫							⊢ – – – – – – – – – – – – – – – – – – –
43	_	42 43.73615391		4						┥──┤		+					⊢
44		43 43.73552373		P						┥ ┤							⊢ – – – – – – – – – – – – – – – – – – –
45		44 43.73489355		P	1	1 B	U			<mark>↓ ↓</mark>					I		⊢
46		45 43.73426338		P	1					┫ ┤					I	1	⊢
47		46 43.73363320		P													
48		47 43.73300302		P	2	2 N	S			1	1			1		1	
49		48 43.73237284		P	2	2 A	D			1	1						
50		49 43.73174267	7 -88.99175891 2.00 R	P													

· · · · ·	——————————————————————————————————————			_	-															
A	I J K	L	MN	0	Р	Q	R	S	Т	U	V	W	XY	Z AA	AB	AC AD	AE AF	AG	AH AI	AJ AK
		9-88.99176948	DOBING CONVERSE	boations	Petrophysics			/	Eur	Sign Water	introl	nown	eal pointeed	wown	n. Cours	A Property of the second second second second second second second second second second second second second second second second second second second second second second second second second second second second second second second second second second second second second second second second second second second second second second second second second second second second second second second second second second second second second second second second second second second second second second second second second second second second second second second second second second second second second second second second second second second second second second second second second second second second second second second second second second second second second second second second second second second second second second second second second second second second second second second second second second second second second second second second second second second second second second second second second second second second second second second second second second second second second second second second second second second second second second second second second second second second second second second second second second second second second second second second second second second second second second second second second second second second second second second second second second second second second second second second second second second second second second second second second second second second second second second second second second second second second second second second second second second second second second second second second second second second second second second second second second second second second second second second second second second second second second second second second second second second second second second second second second second second second second second second second second second second second second second second second secon	1100 400 4000 - 1000 - 1000 - 1000 - 1000 - 1000 - 1000 - 1000 - 1000 - 1000 - 1000 - 1000 - 1000 - 1000 - 1000 - 1000 - 1000 - 1000 - 1000 - 1000 - 1000 - 1000 - 1000 - 1000 - 1000 - 1000 - 1000 - 1000 - 1000 - 1000 - 1000 - 1000 - 1000 - 1000 - 1000 - 1000 - 1000 - 1000 - 1000 - 1000 - 1000 - 1000 - 1000 - 1000 - 1000 - 1000 - 1000 - 1000 - 1000 - 1000 - 1000 - 1000 - 1000 - 1000 - 1000 - 1000 - 1000 - 1000 - 1000 - 1000 - 1000 - 1000 - 1000 - 1000 - 1000 - 1000 - 1000 - 1000 - 1000 - 1000 - 1000 - 1000 - 1000 - 1000 - 1000 - 1000 - 1000 - 1000 - 1000 - 1000 - 1000 - 1000 - 1000 - 1000 - 1000 - 1000 - 1000 - 1000 - 1000 - 1000 - 1000 - 1000 - 1000 - 1000 - 1000 - 1000 - 1000 - 1000 - 1000 - 1000 - 1000 - 1000 - 1000 - 1000 - 1000 - 1000 - 1000 - 1000 - 1000 - 1000 - 1000 - 1000 - 1000 - 1000 - 1000 - 1000 - 1000 - 1000 - 1000 - 1000 - 1000 - 1000 - 1000 - 1000 - 1000 - 1000 - 1000 - 1000 - 1000 - 1000 - 1000 - 1000 - 1000 - 1000 - 1000 - 1000 - 1000 - 1000 - 1000 - 1000 - 1000 - 1000 - 1000 - 1000 - 1000 - 1000 - 1000 - 1000 - 1000 - 1000 - 1000 - 1000 - 1000 - 1000 - 1000 - 1000 - 1000 - 1000 - 1000 - 1000 - 1000 - 1000 - 1000 - 1000 - 1000 - 1000 - 1000 - 1000 - 1000 - 1000 - 1000 - 1000 - 1000 - 1000 - 1000 - 1000 - 1000 - 1000 - 1000 - 1000 - 1000 - 1000 - 1000 - 1000 - 1000 - 1000 - 1000 - 1000 - 1000 - 1000 - 1000 - 1000 - 1000 - 1000 - 1000 - 1000 - 1000 - 1000 - 1000 - 1000 - 1000 - 1000 - 1000 - 1000 - 1000 - 1000 - 1000 - 1000 - 1000 - 1000 - 1000 - 1000 - 1000 - 1000 - 1000 - 1000 - 1000 - 1000 - 1000 - 1000 - 1000 - 1000 - 1000 - 1000 - 1000 - 1000 - 1000 - 1000 - 1000 - 1000 - 1000 - 1000 - 1000 - 1000 - 1000 - 1000 - 1000 - 1000 - 1000 - 1000 - 1000 - 1000 - 1000 - 1000 - 1000 - 1000 - 1000 - 1000 - 1000 - 1000 - 1000 - 1000 - 1000 - 1000 - 1000 - 1000 - 1000 - 1000 - 1000 - 1000 - 1000 - 1000 - 1000 - 1000 - 1000 - 1000 - 1000 - 1000 - 1000 - 1000 - 1000 - 1000 - 1000 - 1000 - 1000 - 1000 - 1000 - 1000 - 1000 - 1000 - 1000 - 1000 - 1000 - 10000 - 1000 - 1000 - 1000 - 1000 - 1000 - 1000 - 1000 -	ass of a	used holder and a service of the service of the service of the service of the service of the service of the service of the service of the service of the service of the service of the service of the service of the service of the service of the service of the service of the service of the service of the service of the service of the service of the service of the service of the service of the service of the service of the service of the service of the service of the service of the service of the service of the service of the service of the service of the service of the service of the service of the service of the service of the service of the service of the service of the service of the service of the service of the service of the service of the service of the service of the service of the service of the service of the service of the service of the service of the service of the service of the service of the service of the service of the service of the service of the service of the service of the service of the service of the service of the service of the service of the service of the service of the service of the service of the service of the service of the service of the service of the service of the service of the service of the service of the service of the service of the service of the service of the service of the service of the service of the service of the service of the service of the service of the service of the service of the service of the service of the service of the service of the service of the service of the service of the service of the service of the service of the service of the service of the service of the service of the service of the service of the service of the service of the service of the service of the service of the service of the service of the service of the service of the service of the service of the service of the service of the service of the service of the service of the service of the service of the service of the service of the service of the service of the service of the ser	use nitroi
1 Entry	Sanding Sant Internet	ed electric internet	Jeon Don	mant sedir	entraine and	10	No Paker	ulliess phylumspir MYRS	Strum Eur	Belon Surce Belon Surce Potenti Potenti	ogeton crit	PON CUN	eee surace way and a surace way and a surace way and a surace way and a surace way and a surace way and a surace way and a surace way and a surace way and a surace way and a surace way and a surace way and a surace way and a surace way and a surace way and a surace way and a surace way and a surace way and a surace way and a surace way and a surace way and a surace way and a surace way and a surace way and a surace way and a surace way and a surace way and a surace way and a surace way and a surace way and a surace way and a surace way and a surace way and a surace way and a surace way and a surace way and a surace way and a surace way and a surace way and a surace way and a surace way and a surace way and a surace way and a surace way and a surace way and a surace way and a surace way and a surace way and a surace way and a surace way and a surace way and a surace way and a surace way and a surace way and a surace way and a surace way and a surace way and a surace way and a surace way and a surace way and a surace way and a surace way and a surace way and a surace way and a surace way and a surace way and a surace way and a surace way and a surace way and a surace way and a surace way and a surace way and a surace way and a surace way and a surace way and a surace way and a surace way and a surace way and a surace way and a surace way and a surace way and a surace way and a surace way and a surace way and a surace way and a surace way and a surace way and a surace way and a surace way and a surace way and a surace way and a surace way and a surace way and a surace way and a surace way and a surace way and a surace way and a surace way and a surace way and a surace way and a surace way and a surace way and a surace way and a surace way and a surace way and a surace way and a surace way and a surace way and a surace way and a surace way and a surace way and a surace way and a surace way and a surace way and a surace way and a surace way and a surace way and a surace way and a surace way and a surace way and a su	acontun cenersi acontun cenersi acontun cenersi acontun cenersi ceracontun ceracontun ceracontun ceracontun ceracontun ceracontun ceracontun ceracita	nechine ara Nuske	Jasses canadensis . Jasses canadensis . Hateranthara	1 1 1 1 1 1 1 1 1 1 1 1 1 1 1 1 1 1 1	ophylun s	Juckneed Holten W	hate si si
51	50 43.73111249	9 -88.99176948	5.00 M	Р		2							1 3	2			1		1	
52	51 43.73803677	7 -88.99078402	12.00 S	Р																
53 54	52 43.73740659		16.50 M	Р																
54	53 43.73677641				Deep										_	<u> </u>		1		
55	54 43.73614624			P		1				1	В	U		<u> </u>						
56	55 43.73551606			P		1								+	+	<u>↓ </u>	1			
57	56 43.73488588			P																
58 59	57 43.73425570 58 43.73362553			P P		-								+	-	<u> </u>	+	-		
60	58 43.73362553			P		1				1	B		├ ──	+ +	+	+ +	+ +	+		
61	60 43.73236517			P		1					D	0								
62	61 43.73173500			P		2								2 .	1		1		2	
63	62 43.73110482			P		1				1	B	U		1					1	
64	63 43.73928944			P		2	1	N	D		-	-		2					1	
65	64 43.73865926			Р																
66	65 43.73802909				Deep															
67	66 43.73739891				Deep															
68	67 43.73676873	3 -88.98993605			Deep															
69	68 43.73613856			Р																
70	69 43.73550838		17.00 M	Р																
71	70 43.73487820			_	Deep															
72	71 43.73424803			P																
73	72 43.73361785			P																
74	73 43.73298767			P																
75 76	74 43.73235750 75 43.73172732			P P		2								>					2	
77	76 43.73109714			г Р		2								1					2	
78	76 43.73109712			P		2	1	В	U					1 3	2	+ +	+ +	+	2	
79	78 43.73928176			P				5	<u> </u>					+ + *	-		1 1	1		
80	79 43.73865158				Deep										-	1 1		1		
81	80 43.73802140				Deep															
82	81 43.73739123	3 -88.98905632			Deep															
83	82 43.73676105				Deep															
84	83 43.73613087				Deep															
85	84 43.73550070				Deep										_			1		
86	85 43.73487052				Deep									<u> </u>	-		<u> </u>	-		
87	86 43.73424034		40.00	_	Deep									+	+	<u>↓ </u>	<u> </u>			
88	87 43.73361017			P P									┫───┤───	+		┼──┤───	<u> </u>			
89 90	88 43.73297999 89 43.73234981			P P						1	P	11		+ +		<u>├──</u>	<u> </u>	+		
90	90 43.73171964			P		1				1	D	0	I − − −−−	+ +		<u>├ </u>	+ +			
92	90 43.73171962 91 43.73108946			P		2	V	N	S	1	B	U		1		+ +	+ +		2	
93	91 43.73108940			P		1	v	IN I	5	1		S	1	1	+	1	1	+	2	
94	93 43.74110433			P		2	1	В	U	1		U	-		-	1	1		2	
95	94 43.73990424			P				5	<u> </u>			Ŭ.	† − † − −	·		+ +	+ + '			
96	95 43.73927406				Deep									1			1 1			
97	96 43.73864389				Deep									1	1	1 1		1		
98	97 43.73801371				Deep											1 1				
99	98 43.73738354			ĺ	Deep											1 1				
						•														

A	I J K		M N	0	P (Q R	c	Т	U	V	W	X Y	Z AA	AB	AC AD	AE AF	AG	AH AI	AJ AK
A		L		0		/ /	S		U	<u> </u>	~~				AC AD		AG		
				/	entretense entretense Deep														
		A 86-001-000-000-000-000-000-000-000-000-00			entrete contracts	/				/ /				/ /	/ / ,	/ / /	/ /	/ / /	/ / ,
			TE	ions														Stephend Dependence	
			catio.	Catte	and and and					<u> </u>				/	1 59 100 100 100 100 100 100 100 100 100 10	1100 W80 W80 W80	/		millo.
			10 ⁰	,						tor.		/ s	0000 000000000000000000000000000000000	/	TUNC	10 100 100 100 100 100 100 100 100 100	5 /		Net /
		1 site	13		1 1 1 1 1 1 1 1 1 1 1 1 1 1 1 1 1 1 1				Net.			, dw		10	1 / 1 ⁰	Unda . Male sauger	3 /	udweed not and a start of the start of the start of the start of the start of the start of the start of the start of the start of the start of the start of the start of the start of the start of the start of the start of the start of the start of the start of the start of the start of the start of the start of the start of the start of the start of the start of the start of the start of the start of the start of the start of the start of the start of the start of the start of the start of the start of the start of the start of the start of the start of the start of the start of the start of the start of the start of the start of the start of the start of the start of the start of the start of the start of the start of the start of the start of the start of the start of the start of the start of the start of the start of the start of the start of the start of the start of the start of the start of the start of the start of the start of the start of the start of the start of the start of the start of the start of the start of the start of the start of the start of the start of the start of the start of the start of the start of the start of the start of the start of the start of the start of the start of the start of the start of the start of the start of the start of the start of the start of the start of the start of the start of the start of the start of the start of the start of the start of the start of the start of the start of the start of the start of the start of the start of the start of the start of the start of the start of the start of the start of the start of the start of the start of the start of the start of the start of the start of the start of the start of the start of the start of the start of the start of the start of the start of the start of the start of the start of the start of the start of the start of the start of the start of the start of the start of the start of the start of the start of the start of the start of the start of the start of the start of the start of the start of the s	,
		entre internet in the second second second second second second second second second second second second second second second second second second second second second second second second second second second second second second second second second second second second second second second second second second second second second second second second second second second second second second second second second second second second second second second second second second second second second second second second second second second second second second second second second second second second second second second second second second second second second second second second second second second second second second second second second second second second second second second second second second second second second second second second second second second second second second second second second second second second second second second second second second second second second second second second second second second second second second second second second second second second second second second second second second second second second second second second second second second second second second second second second second second second second second second second second second second second second second second second second second second second second second second second second second second second second second second second second second second second second second second second second second second second second second second second second second second second second second second second second second second second second second second second second second second second second second second second second second second second second second second second second second second second second second second second second second second second second second second second second second second second second second second second second second second second second second second second second s	687	/	Inue Por				or wo		se l	2 Poli	Jun /		com	ST WE LEAVE	10	inee there	ed ono
		COX .	ie C		Chr 10		/		Below Surface	gelon crispus porte Unitron	° / N	en Hace	5 ^{01.} / 5	~/.	»./ /	nn ⁰ /set ³ /	K ^{We} /X	10t / 201 / 30	140/ co ^Q
		rome	CHO.	/ /	~~~~~~~~~~~~~~~~~~~~~~~~~~~~~~~~~~~~~~			<u> </u>	IN SU.	el ^{UIII}	CILL	IN SUL COUM	arsu	atun	6 / 0	Not But	/_0	In. Son	6300
		je ^{ct} je	,e~ /		Str. Lat		1.5/	atum	ee ^{lo} .	ans out	2 /	zelo" pense	terne	chii.	25 ⁸⁷ (5 ¹⁵)	ubia cman	401 /	nince stry	ata
	in a			din	, dins		UIII SP	Near	581	crist	Jean			°/ 10	Se der a	³⁰ / ³	· / ^		·/ & /
	app and	1 AN		Nº /	dru as	×°	Muni	AULT	SPO	etol'	AUN	SPO SSO	anythe mythe	MUS	cane there	mine tisu	Willin	iexillo jiap	ser /
Entry	Sarah Agent res	oditue	atr' rif		er ine	TOPA Pake	Fulltes spin	calum Eur	st. am		10	Baon Sunt Ceresult		2.	ed retain	ina nna i	op"/	5 ¹¹ . K ^{el} . (4	» / /
1 Entry	5311 Jah	Lott.	/ 0° / 0° /	1 5 ^{31.}		LOR WH	M	M	Pole	/ ^{20.} /	~°0.	High Con	/ Cer / Che	/E10-	/ Het / Jer	ler. MM	Mar	Stu St	/ \$ / \$
100	99 43.73675336	6-88.98819779		[Deep														
101	100 43.73612318	8-88.98820841		0	Deep														
102	101 43.73549301	-88.98821902			Deep														
103	102 43.73486283			0	Deep														
104		5 -88.98824024			Deep														
105	104 43.73360248				Deep														
106		-88.98826146	14.00 M																
107	106 43.73234212		12.00 M F																
108	107 43.73171195		10.50 M F																
109	108 43.73108177		8.00 M F			3						1 1					L	3	
110		9-88.98830390	3.50 M F					U				1 2				1		2	
111	110 43.74178707		2.50 S F			2 2	2 A	D				1 2					ļ	2	
112	111 43.74115689		9.00 S F													<u>↓ </u>			
113	112 43.74052672		15.50 M F			_													
114	113 43.73989654				Deep	_													
115 116	114 43.73926637				Deep	_													
117	115 43.73863619 116 43.73800601				Deep	_													
118	117 43.73737584				Deep	_													
119	118 43.73674566				Deep														
120	119 43.73611549				Deep														
120	120 43.73548531				Deep	-					_								
122	121 43.73485513				Deep														
123	122 43.73422496				Deep														
124	123 43.73359478				Deep														
125	124 43.73296460		14.00 M																
126	125 43.73233443		13.00 M																
127	126 43.73170425		11.50 M			1			1	N S									
128	127 43.73107407	7 -88.98742424	9.00 M	>		2 2	2 B	U	1 E	3 U		1				1		2	
129	128 43.73044390		4.00 R F			2 1	B	S	1 E	3 U		1 1	2			1		1	
130	129 43.74177936	6-88.98637448	9.00 M F			1						1							
131	130 43.74114919		14.00 M F																
132	131 43.74051901		16.50 M F	2															
133	132 43.73988884				Deep														
134	133 43.73925866				Deep														
135	134 43.73862848				Deep														
136	135 43.73799831				Deep														
137	136 43.73736813				Deep											<u> </u>	ļ		
138	137 43.73673796				Deep											<u> </u>			
139	138 43.73610778				Deep											<u> </u>			
140	139 43.73547760				Deep							├ ─── ├ ───			├──	──	<u> </u>		
141	140 43.73484743				Deep							└─── │ ────			<u>├──</u>	<u>├</u> ──			
142	141 43.73421725				Deep											+	<u> </u>		
143 144	142 43.73358708 143 43.73295690		14.00 M		Deep							<u> </u>	<u> </u>			<u> </u>			
144	143 43.73295690		14.00 M F 14.50 M F			1						├ <u></u>	<u>├──</u>		<u>├</u> ──	<u>├</u>			
145	144 43.73232672		14.50 M F			-									<u> </u>	<u> </u>			
140	145 43.73106033		9.00 M			2 1	I B		2 8	3 11		2				+ +		1	
148	147 43.73100037		6.00 S			_	2 N	s	21			1 2						2	
. 10	171 75.15045015	30.000000Z	0.00 0			~ 4		5				· 2		1	L	<u> </u>	I	Z	

														-					
A	1	J K	L	M N	0 P	Q	R	S	Т	U V	W	XY	Z AA	AB	AC AD	AE AF	AG	AH AI	AJ AK
					stored setting the strength of the set	2004													
			d 88.98657645	bestone contained	stored sectored to the standard of the sectored sectored and the sectored and the sectored sectored and the sectored sectored and the sectored sectored and the sectored sectored sectored sectored sectored sectored sectored sectored sectored sectored sectored sectored sectored sectored sectored sectored sectored sectored sectored sectored sectored sectored sectored sectored sectored sectored sectored sectored sectored sectored sectored sectored sectored sectored sectored sectored sectored sectored sectored sectored sectored sectored sectored sectored sectored sectored sectored sectored sectored sectored sectored sectored sectored sectored sectored sectored sectored sectored sectored sectored sectored sectored sectored sectored sectored sectored sectored sectored sectored sectored sectored sectored sectored sectored sectored sectored sectored sectored sectored sectored sectored sectored sectored sectored sectored sectored sectored sectored sectored sectored sectored sectored sectored sectored sectored sectored sectored sectored sectored sectored sectored sectored sectored sectored sectored sectored sectored sectored sectored sectored sectored sectored sectored sectored sectored sectored sectored sectored sectored sectored sectored sectored sectored sectored sectored sectored sectored sectored sectored sectored sectored sectored sectored sectored sectored sectored sectored sectored sectored sectored sectored sectored sectored sectored sectored sectored sectored sectored sectored sectored sectored sectored sectored sectored sectored sectored sectored sectored sectored sectored sectored sectored sectored sectored sectored sectored sectored sectored sectored sectored sectored sectored sectored sectored sectored sectored sectored sectored sectored sectored sectored sectored sectored sectored sectored sectored sectored sectored sectored sectored sectored sectored sectored sectored sectored sectored sectored sectored sectored sectored sectored sectored sectored sectored sectored sectored sectored sectored sectored secto	upe (PC)				termitol		dweed	Provin Batomiun des results Batomiun des results Ba		h hornwort	1 1 1 1 1 1 1 1 1 1 1 1 1 1 1 1 1 1 1	653	steries starter	valet mitol
			ttonic copy of	octronic copy	HPE MERINE POE				n Furasian	W Suface	WOWN CUTY	leat pont	acontundeness acontundeness acontundeness acontundeness acontundeness	n' coolin	1. SPINY	1 1 1 1 1 1 1 1 1 1 1 1 1 1 1 1 1 1 1	xweed e	Juckween Northern	Notes States Sta
		53mping point inte	d alec ule heede	Ne (FE) (SE	1.5edment holing for	/	I Pake Full	Iness providence	AufvearBell	Polemogen PO	ispust .	Let Superior Lines	se opplum dentum	NUSKO	a canadensis	dubia , Smaal	-For-	Hexilis. push's	Indea SP.
1 Entry		53mpl _ attice	Longit	Depth Domin	53mp commu	1012	Nyriop.	MYRSI	MARSI	Potame pot	C POT	Harner Cet	ato, Celato, Cha	HO Elod	et Heterc Ler	inc Lenne Myr	Nale Nale	Stucke spi	
149		148 43.72980602	2 -88.98657645	3.00 R P		2	IC	5		1 B	U	1 1	1			1		2	
150		149 43.74429235	5 -88.98546271	2.00 M P		2	1 N	<mark>۱</mark> S					2		1	1		1	
151		150 43.74366218		2.00 M P		1						1	1			<u> </u>	1		
152		151 43.74303200		2.50 S P		2	2 A						1		1	<u>↓ </u>			
153		152 43.74240183		7.00 M P		1	1 E	s s				 							
154 155		153 43.74177165		14.00 M P 15.50 M P		<mark> </mark>						┫──┤───	+			<u> </u>			──┤──┤
		154 43.74114148																	
156 157		155 43.74051130 156 43.73988112		16.50 M P	Deep							<mark> </mark>	<u> </u>			<u> </u>			├──┤ ──┤
158		157 43.73925095			Deep							<u> </u>							
159		158 43.73862077			Deep														
160		159 43.73799060			Deep														
161		160 43.73736042			Deep														
162		161 43.73673025			Deep														
163		162 43.73610007			Deep														
164		163 43.73546989			Deep														
165			2 -88.98562232		Deep														
166		165 43.73420954			Deep														
167			-88.98564360		Deep														
168		167 43.73294919			Deep														
169			-88.98566487	15.50 M P															
170		169 43.73168884		12.00 M P															
171		170 43.73105866		9.00 M P		2				2 B	U							2	
172		171 43.73042848		7.00 M P		2	2 N			1 B	U	1 2	-			1		1	
173		172 43.7297983		6.00 M P		2	2 N						2					2	
174		173 43.74428463		6.00 M P		2	2 N						2					1	
175		174 43.74365446		7.00 M P		2	2 E	3 5			_							2	
176 177		175 43.74302428 176 43.7423941		10.00 M P 12.50 M P															
177		176 43.7423941		12.50 M P 14.00 M P								┫──┤───	+	+	<u> </u>	+ +			├──
178		178 43.74113376		15.00 M P								┨──┤───	+ +			1 1	1		┼──┤──┤
180		179 43.74050358		15.00 M P								<u> </u>	+	+		+ +	+		<u>├──</u> │
181		180 43.7398734			Deep							┫ ┤ ┤	+ +	1		1 1			
182		181 43.73924323			Deep									1			-		
183		182 43.73861306			Deep							1		1					
184		183 43.73798288			Deep							1		1		1	1		
185		184 43.73735270			Deep							1							
186		185 43.73672253			Deep							1							
187		186 43.73609235			Deep														
188		187 43.73546218			Deep														
189		188 43.73483200			Deep														
190		189 43.73420183			Deep														
191		190 43.73357165			Deep														
192		191 43.73294147			Deep														
193		192 43.73231130		15.00 M P								 	<u> </u>	-					<u> </u>
194		193 43.73168112			Temporary Obstacle							┫───┤───	<u> </u>	-					
195		194 43.73105094		10.00 M P		2	1 E			2 B	U	↓	+		├ ──	├		1	<u> </u>
196		195 43.73042077		7.00 M P		2	2 A			1 B	0	1				<u> </u>			<u> </u>
197		196 43.72979059	-88.98483839	5.00 M P		2	1 A	x S				1 ⁻		1		1	1	2	

																				
A	I J K	L	M N	0	Р , , , , , , , , , , , , , , , , , , ,	Q	R	S	Т	U	V	W	XY	Z AA	AB	AC AD	AE AF	AG	AH AI	AJ AK
					4. 100 100 100 100 100 100 100 100 100 10						/					/ /				
		4.88.98372423			10111001001000000000000000000000000000	. /										/ /		/ /	/ / /	/ / ,
			ansi	ions	A R.	/													Let weed hore we hold and a set of the set of the set of the set of the set of the set of the set of the set of the set of the set of the set of the set of the set of the set of the set of the set of the set of the set of the set of the set of the set of the set of the set of the set of the set of the set of the set of the set of the set of the set of the set of the set of the set of the set of the set of the set of the set of the set of the set of the set of the set of the set of the set of the set of the set of the set of the set of the set of the set of the set of the set of the set of the set of the set of the set of the set of the set of the set of the set of the set of the set of the set of the set of the set of the set of the set of the set of the set of the set of the set of the set of the set of the set of the set of the set of the set of the set of the set of the set of the set of the set of the set of the set of the set of the set of the set of the set of the set of the set of the set of the set of the set of the set of the set of the set of the set of the set of the set of the set of the set of the set of the set of the set of the set of the set of the set of the set of the set of the set of the set of the set of the set of the set of the set of the set of the set of the set of the set of the set of the set of the set of the set of the set of the set of the set of the set of the set of the set of the set of the set of the set of the set of the set of the set of the set of the set of the set of the set of the set of the set of the set of the set of the set of the set of the set of the set of the set of the set of the set of the set of the set of the set of the set of the set of the set of the set of the set of the set of the set of the set of the set of the set of the set of the set of the set of the set of the set of the set of the set of the set of the set of the set of the set of the set of the set of the set of the set of the set of the set of the set of the set of the set of the set of the set o	
			catio.	Call	and and a set									2		1.51	100 100 100 100 100 100 100 100 100 100	/		millo
			Non Ne	9							nittor			Provin acomundanasu acomundanasu acomundanasu acomundanasu acomundanasu acomundanasu acomundanasu acomundanasu acomundanasu acomundanasu acomundanasu acomundanasu acomundanasu acomundanasu acomundanasu acomundanasu acomundanasu acomundanasu acomundanasu acomundanasu acomundanasu acomundanasu acomundanasu acomundanasu acomundanasu acomundanasu acomundanasu acomundanasu acomundanasu acomundanasu acomundanasu acomundanasu acomundanasu acomundanasu acomundanasu acomundanasu acomundanasu acomundanasu acomundanasu acomundanasu acomundanasu acomundanasu acomundanasu acomundanasu acomundanasu acomundanasu acomundanasu acomundanasu acomundanasu acomundanasu acomundanasu acomundanasu acomundanasu acomundanasu acomundanasu acomundanasu acomundanasu acomundanasu acomundanasu acomundanasu acomundanasu acomundanasu acomundanasu acomundanasu acomundanasu acomundanasu acomundanasu acomundanasu acomundanasu acomundanasu acomundanasu acomundanasu acomundanasu acomundanasu acomundanasu acomundanasu acomundanasu acomundanasu acomundanasu acomundanasu acomundanasu acomundanasu acomundanasu acomundanasu acomundanasu acomundanasu acomundanasu acomundanasu acomundanasu acomundanasu acomundanasu acomundanasu acomundanasu acomundanasu acomundanasu acomundanasu acomundanasu acomundanasu acomundanasu acomundanasu acomundanasu acomundanasu acomundanasu acomundanasu acomundanasu acomundanasu acomundanasu acomundanasu acomundanasu acomundanasu acomundanasu acomundanasu acomundanasu acomundanasu acomundanasu acomundanasu acomundanasu acomundanasu acomundanasu acomundanasu acomundanasu acomundanasu acomundanasu acomundanasu acomundanasu acomundanasu acomundanasu acomundanasu acomundanasu acomundanasu acomundanasu acomundanasu acomundanasu acomundanasu acomundanasu acomundanasu acomundanasu acomundanasu acomundanasu acomundanasu acomundanasu acomundanasu acomundanasu acomundanasu acomundanasu acomunda	· /.	arning	100 100 100 100 100 100 100 100 100 100	s /		ater /
		d Sile			1 3 1 1 1 1 1 1 1 1 1 1 1 1 1 1 1 1 1 1					aler.	`/		ndwe		112	" _ ho	ate di	× /.	Leo La	, internet
			⁶ ² ²	/	LINU RO					anne	~	NIT	ASC / B	- MIT	/ coo.	SPIT!	or star		Kine ther	Seo Sonu
		dic co .	mic		en of				11 ²	Below Sufe Below Sufe P. Spase Poten	at Ink	» / 3	e ⁸⁸ Suface Been Suface Been Suface Been Suface Been Suface Been Suface Been Suface Been Suface Been Suface Been Suface Been Suface Been Suface Been Suface Been Suface Been Suface Been Suface Been Suface Been Suface Been Suface Been Suface Been Suface Been Suface Been Suface Been Suface Been Suface Been Suface Been Suface Been Suface Been Suface Been Suface Been Suface Been Suface Been Suface Been Suface Been Suface Been Suface Been Suface Been Suface Been Suface Been Suface Been Suface Been Suface Been Suface Been Suface Been Suface Been Suface Been Suface Been Suface Been Suface Been Suface Been Suface Been Suface Been Suface Been Suface Been Suface Been Suface Been Suface Been Suface Been Suface Been Suface Been Suface Been Suface Been Suface Been Suface Been Suface Been Suface Been Suface Been Suface Been Suface Been Suface Been Suface Been Suface Been Suface Been Suface Been Suface Been Suface Been Suface Been Suface Been Suface Been Suface Been Suface Been Suface Been Suface Been Suface Been Suface Been Suface Been Suface Been Suface Been Suface Been Suface Been Suface Been Suface Been Suface Been Suface Been Suface Been Suface Been Suface Been Suface Been Suface Been Suface Been Suface Been Suface Been Suface Been Suface Been Suface Been Suface Been Suface Been Suface Been Suface Been Suface Been Suface Been Suface Been Suface Been Suface Been Suface Been Suface Been Suface Been Suface Been Suface Been Suface Been Suface Been Suface Been Suface Been Suface Been Suface Been Suface Been Suface Been Suface Been Suface Been Suface Been Suface Been Suface Been Suface Been Suface Been Suface Been Suface Been Suface Been Suface Been Suface Been Suface Been Suface Been Suface Been Suface Been Suface Been Suface Been Suface Been Suface Been Suface Been Suface Been Suface Been Suface Been Suface Been Suface Been Suface Been Suface Been Suface Been Suface Been Suface Been Suface Been Suface Been Suface Been Suface Been Suface Been Suface Been Suface Been Suface Been Suface Been Suface Been Suface Been Suface Been	MUD JU	n · / "	∾ / / .	na into states to the international states and the international states and the international states and the international states and the international states and the international states and the international states and the international states and the international states and the international states and the international states and the international states and the international states and the international states and the international states and the international states and the international states and the international states and the international states and the international states and the international states and the international states and the international states and the international states and the international states and the international states and the international states and the international states and the international states and the international states and the international states and the international states and the international states and the international states and the international states and the international states and the international states and the international states and the international states and the international states and the international states and the international states and the international states and the international states and the international states and the international states and the international states and the international states and the international states and the international states and the international states and the international states and the international states and the international states and the international states and the international states and the international states and the international states and the international states and the international states and the international states and the international states and the international states and the international states and the international states and the international states and the international states and the international states and the international states and the international states an	£n / 2	NO NO.	ide Bured Stop Portuge Bured Stop Portuge Stop Stop Stop
		ctrol	ectro /	/ /	1 the Her			15	Strum Euro P. Annear MYRE	Below Surren Below Surren P. Sparsen Potent	58 ⁰	Con.	Baon Sull Aller	nersu	inati		Nº 110	/ Her	icum' ny PU	
			31-		errandie		al Rate	III B	all	3 ⁰¹ / 1		PUS	Beeld Beend	e der	ect.	nest nest	uple sme	4º /	bine Bushi	Inate
	Support of the open	nee Inee		/ seon	roldi		/\$	UIITES SPI	. Neo	coarse.	Jon CI.	. INe'a	CONESS AC	o Mun. Mun		5	inor ; culce	ium.	ilis' per	
	ing t de	inde	E Contraction of the second second second second second second second second second second second second second second second second second second second second second second second second second second second second second second second second second second second second second second second second second second second second second second second second second second second second second second second second second second second second second second second second second second second second second second second second second second second second second second second second second second second second second second second second second second second second second second second second second second second second second second second second second second second second second second second second second second second second second second second second second second second second second second second second second second second second second second second second second second second second second second second second second second second second second second second second second second second second second second second second second second second second second second second second second second second second second second second second second second second second second second second second second second second second second second second second second second second second second second second second second second second second second second second second second second second second second second second second second second second second second second second second second second second second second second second second second second second second second second second second second second second second second second second second second second second second second second second second second second second second second second second second second second second second second second second second second second second second second second second second second second second second second second second second second se	art /	ed lene	/		anyllo /	8 ^{., A^v}	8.51	ogen /	Ri. Au	R. St NOUS	10pm 10pm	N	a con anthe	ann. atris	ony	flex. Jenie	inger /
1 Entry	and attil	ongh	Cepti Com	Carne	om	/,ð	3 NIN	N NR	NR.	otan			aner ce	at colar cha	10 /10	le leter er	nte entre Mi	Nail Nail	S CHICK ON	"/ s / s
198	197 43.74427691		7.00 M		7 6	2	Nº.	<u>_ №</u> .	<u></u>			<u> </u>		2 1	/ v	$ \xrightarrow{ x \cdot } \xrightarrow{ v \cdot } $		<u> </u>	2 2	
199	198 43.74364673	3-88 08373/80	9.00 M	D										1					2	
200	199 43.74301656		10.00 M			1								1						
200 201	200 43.74238638		11.00 M											·	1		1 1			
202	201 43.74175621		12.50 M											1 1	1					
203	202 43.74112603		13.00 M																	
204	203 43.74049586	6 -88.98378820	14.50 M	Р																
205	204 43.73986568				Deep															
206	205 43.73923551				Deep															
207	206 43.73860533		+ $+$ $+$		Deep												<u> </u>			↓ ↓
208	207 43.73797516		+ $+$ $+$		Deep									+			<u> </u>			
209	208 43.73734498				Deep															<u>├───</u>
210	209 43.73671480 210 43.73608463				Deep															
212	210 43.73508463				Deep Deep															
212	211 43.735454445				Deep															
214	213 43.73419410				Deep															
215	214 43.73356393				Deep															
216	215 43.73293375		17.00		Deep															
217	216 43.73230357	7-88.98392674	15.00 M	P	·	1								1					1	
218	217 43.73167340		11.00 M																	
219	218 43.73104322		8.00 M			2			S	1	В	U		1					1	
220	219 43.73041305		4.50 R I			2	2	A	S					2					1	
221	220 43.74426917		7.00 M			1								1					1	
222	221 43.74363900		8.50 M																	
223 224	222 43.74300882		9.50 M			1													1	
225	223 43.74237865 224 43.74174847		10.50 M F																	
226	225 43.74111830		11.00 R																	
227	226 43.74048812		15.50 M												+					<u> </u>
228	227 43.73985795				Deep									1 1	1					
229	228 43.73922777				Deep									1 1						
230	229 43.73859760	-88.98295102			Deep															
231	230 43.73796742				Deep															
232		5 -88.98297235	\downarrow \downarrow \downarrow \downarrow		Deep															
233	232 43.73670707				Deep												<u> </u>			↓
234	233 43.73607690		+ $+$ $+$		Deep									+			<u> </u>			
235 236	234 43.73544672		+ $+$ $+$		Deep									+ +	-		<u> </u>	-		
236	235 43.73481655 236 43.73418637		+ $+$ $+$		Deep	 								+	+		+			<u> </u>
237	236 43.73418637 237 43.73355620		17.00		Deep Deep									+ +			<u> </u>		<u> </u>	<u>├──</u>
238	237 43.73355620		15.50 M		Peeh	1								1	+		+ +	-		
240	239 43.73292002		13.00 M			<u> </u>								·	+					<u> </u>
241	240 43.73166567		8.00 M			2	1	A	S					2	1		1 1		2	
241 242	241 43.74426143		5.00 M			2								1	1		1 1		2	
243	242 43.74363126		8.00 M			1								1						
244	243 43.74300108	8 -88.98200712	9.00 M																	
245	244 43.74237091	-88.98201780	10.00 M																	
246	245 43.74174074	4 -88.98202848	11.00 S	P																

																			······
	A	1	J	K L	M N O	Р	QF	R S	Т	U	V	W	X Y Z	AA AB	AC AD	AE AF	AG	AH AI	AJ AK
						an and the set of the set of the set of the set of the set of the set of the set of the set of the set of the set of the set of the set of the set of the set of the set of the set of the set of the set of the set of the set of the set of the set of the set of the set of the set of the set of the set of the set of the set of the set of the set of the set of the set of the set of the set of the set of the set of the set of the set of the set of the set of the set of the set of the set of the set of the set of the set of the set of the set of the set of the set of the set of the set of the set of the set of the set of the set of the set of the set of the set of the set of the set of the set of the set of the set of the set of the set of the set of the set of the set of the set of the set of the set of the set of the set of the set of the set of the set of the set of the set of the set of the set of the set of the set of the set of the set of the set of the set of the set of the set of the set of the set of the set of the set of the set of the set of the set of the set of the set of the set of the set of the set of the set of the set of the set of the set of the set of the set of the set of the set of the set of the set of the set of the set of the set of the set of the set of the set of the set of the set of the set of the set of the set of the set of the set of the set of the set of the set of the set of the set of the set of the set of the set of the set of the set of the set of the set of the set of the set of the set of the set of the set of the set of the set of the set of the set of the set of the set of the set of the set of the set of the set of the set of the set of the set of the set of the set of the set of the set of the set of the set of the set of the set of the set of the set of the set of the set of the set of the set of the set of the set of the set of the set of the set of the set of the set of the set of the set of the set of the set of the set of the set of the set of the set of the set of the				/									
				19 0011 (1960 00000000000000000000000000000000000	Destroit CONID HE DESTRICT	Stand Competence of the stand of the stand of the stand of the stand of the stand of the stand of the stand of the stand of the stand of the stand of the stand of the stand of the stand of the stand of the stand of the stand of the stand of the stand of the stand of the stand of the stand of the stand of the stand of the stand of the stand of the stand of the stand of the stand of the stand of the stand of the stand of the stand of the stand of the stand of the stand of the stand of the stand of the stand of the stand of the stand of the stand of the stand of the stand of the stand of the stand of the stand of the stand of the stand of the stand of the stand of the stand of the stand of the stand of the stand of the stand of the stand of the stand of the stand of the stand of the stand of the stand of the stand of the stand of the stand of the stand of the stand of the stand of the stand of the stand of the stand of the stand of the stand of the stand of the stand of the stand of the stand of the stand of the stand of the stand of the stand of the stand of the stand of the stand of the stand of the stand of the stand of the stand of the stand of the stand of the stand of the stand of the stand of the stand of the stand of the stand of the stand of the stand of the stand of the stand of the stand of the stand of the stand of the stand of the stand of the stand of the stand of the stand of the stand of the stand of the stand of the stand of the stand of the stand of the stand of the stand of the stand of the stand of the stand of the stand of the stand of the stand of the stand of the stand of the stand of the stand of the stand of the stand of the stand of the stand of the stand of the stand of the stand of the stand of the stand of the stand of the stand of the stand of the stand of the stand of the stand of the stand of the stand of the stand of the stand of the stand of the stand of the stand of the stand of the stand of the stand of the stand of the stand of the stand of the stand of the stand of the stand o			/	Jelin	intol		dueed .		al Santanan Bases Bases Helenning Helenning	Introduction and the second second second second second second second second second second second second second second second second second second second second second second second second second second second second second second second second second second second second second second second second second second second second second second second second second second second second second second second second second second second second second second second second second second second second second second second second second second second second second second second second second second second second second second second second second second second second second second second second second second second second second second second second second second second second second second second second second second second second second second second second second second second second second second second second second second second second second second second second second second second second second second second second second second second second second second second second second second second second second second second second second second second second second second second second second second second second second second second second second second second second second second second second second second second second second second second second second second second second second second second second second second second second second second second second second second second second second second second second second second second second second second second second second second second second second second second second second second second second second second second second second second second second second second second second second second second second second second second second second second second second second second second second second second second second second second second second second second second second second second second second second second second second second second second second second se	55	Stering of the set of the set of the set of the set of the set of the set of the set of the set of the set of the set of the set of the set of the set of the set of the set of the set of the set of the set of the set of the set of the set of the set of the set of the set of the set of the set of the set of the set of the set of the set of the set of the set of the set of the set of the set of the set of the set of the set of the set of the set of the set of the set of the set of the set of the set of the set of the set of the set of the set of the set of the set of the set of the set of the set of the set of the set of the set of the set of the set of the set of the set of the set of the set of the set of the set of the set of the set of the set of the set of the set of the set of the set of the set of the set of the set of the set of the set of the set of the set of the set of the set of the set of the set of the set of the set of the set of the set of the set of the set of the set of the set of the set of the set of the set of the set of the set of the set of the set of the set of the set of the set of the set of the set of the set of the set of the set of the set of the set of the set of the set of the set of the set of the set of the set of the set of the set of the set of the set of the set of the set of the set of the set of the set of the set of the set of the set of the set of the set of the set of the set of the set of the set of the set of the set of the set of the set of the set of the set of the set of the set of the set of the set of the set of the set of the set of the set of the set of the set of the set of the set of the set of the set of the set of the set of the set of the set of the set of the set of the set of the set of the set of the set of the set of the set of the set of the set of the set of the set of the set of the set of the set of the set of the set of the set of the set of the set of the set of the set of the set of the set of the set of the set of the set of the set of the set of	ate mitor
				MONCOONO	octronic oppy	150° WERDER			IN FL	asian wa	ce seluntrow	Curlyleat	Portuged and a set of the set of the set of the set of the set of the set of the set of the set of the set of the set of the set of the set of the set of the set of the set of the set of the set of the set of the set of the set of the set of the set of the set of the set of the set of the set of the set of the set of the set of the set of the set of the set of the set of the set of the set of the set of the set of the set of the set of the set of the set of the set of the set of the set of the set of the set of the set of the set of the set of the set of the set of the set of the set of the set of the set of the set of the set of the set of the set of the set of the set of the set of the set of the set of the set of the set of the set of the set of the set of the set of the set of the set of the set of the set of the set of the set of the set of the set of the set of the set of the set of the set of the set of the set of the set of the set of the set of the set of the set of the set of the set of the set of the set of the set of the set of the set of the set of the set of the set of the set of the set of the set of the set of the set of the set of the set of the set of the set of the set of the set of the set of the set of the set of the set of the set of the set of the set of the set of the set of the set of the set of the set of the set of the set of the set of the set of the set of the set of the set of the set of the set of the set of the set of the set of the set of the set of the set of the set of the set of the set of the set of the set of the set of the set of the set of the set of the set of the set of the set of the set of the set of the set of the set of the set of the set of the set of the set of the set of the set of the set of the set of the set of the set of the set of the set of the set of the set of the set of the set of the set of the set of the set of the set of the set of the set of the set of the set of the set of the set of the set of the set of the set of the set of the set of the set of	contracture institu	IN SPINS	1000 1000 1000 1000 1000 1000 1000 100	Kineed of	uchnee Northen	86. 1960 - 500 Portuge 1960 - 500 Portuge 2060 - 50 2060 - 50 2060 - 50 2060 - 50 2060 - 50 2060 - 50 20 20 20 20 20 20 20 20 20 20 20 20 20
				A point med ale unite mede	IN Satis	iner aling to	70 ¹⁰¹ P	Ne Fullies	spicatur spicatur spicatur spicatur	R. Sparsel	perseluminon perseluminon perseluminor perseluminor porter	AuveanBell	on Sul and Are and Are and Are and Are and Are and Are and Are and Are and Are and Are and Are and Are and Are and Are and Are and Are and Are and Are and Are and Are and Are and Are and Are and Are and Are and Are and Are and Are and Are and Are and Are and Are and Are and Are and Are and Are and Are and Are and Are and Are and Are and Are and Are and Are and Are and Are and Are and Are and Are and Are and Are and Are and Are and Are and Are and Are and Are and Are and Are and Are and Are and Are and Are and Are and Are and Are and Are and Are and Are and Are and Are and Are and Are and Are and Are and Are and Are and Are and Are and Are and Are and Are and Are and Are and Are and Are and Are and Are and Are and Are and Are and Are and Are and Are and Are and Are and Are and Are and Are and Are and Are and Are and Are and Are and Are and Are and Are and Are and Are and Are and Are and Are and Are and Are and Are and Are and Are and Are and Are and Are and Are and Are and Are and Are and Are and Are and Are and Are and Are and Are and Are and Are and Are and Are and Are and Are and Are and Are and Are and Are and Are and Are and Are and Are and Are and Are and Are and Are and Are and Are and Are and Are and Are and Are and Are and Are and Are and Are and Are and Are and Are and Are and Are and Are and Are and Are and Are and Are and Are and Are and Are and Are and Are and Are and Are and Are and Are and Are and Are and Are and Are and Are and Are and Are and Are and Are and Are and Are and Are and Are and Are and Are and Are and Are and Are and Are and Are and Are and Are and Are and Are and Are and Are and Are and Are and Are and Are and Are and Are and Are and Are and Are and Are and Are and Are and Are and Are and Are and Are and Are and Are and Are and Are and Are and Are and Are and Are and Are and Are and Are and Are and Are and Are and Are and Are and Are and Are and Are and Are and Are and Are and Are and Are and Are and Are and Are and Are and Are and Are and Are and Are and Are and Are and Are and Are	onylum och.	Jasse anadensis	dubio Smich	FOI	home pushs pushs	inate sp.
	intry		samp	Latitut Longi	Depth Domin 58	int comm	1012	Wriot. N	NRS. MYR	potant	R010.	P010.	Harren Cerate Cerate	Chara Elo	det Hetelt Te	nne Lenne Myri	Nala	5 Stucke spir	
247 248			246 43 247 43	3.74111056-88.982039153.74048039-88.98204983	9.50 R P 15.00 M P							_							
249 250			248 43	3.73985021 -88.98206051		Deep													
250 251				3.73922004-88.982071193.73858986-88.98208186		Deep													
251				3.73795969 -88.98209254		Deep Deep						_							
252 253			252 43	3.73732951 -88.98210322		Deep													
254				3.73669934 -88.98211389		Deep													
255 256				3.73606916 -88.98212457 3.73543899 -88.98213524		Deep Deep													
257				3.73480881 -88.98214592		Deep													
258				3.73417863 -88.98215659	17.50	Deep													
259 260				3.73354846 -88.98216727 3.73291828 -88.98217794	15.50 M P 12.50 R P							_							
260				3.74362351 -88.98112721	6.00 M P		2					_	2					2	
262				3.74299334 -88.98113790	7.50 M P		-												
263				3.74236316 -88.98114859	9.50 M P														
264 265				3.74173299-88.981159283.74110282-88.98116996	9.00 R P 14.00 M P		-												
266				3.74047264 -88.98118065	15.00 M P							_							
267				3.73984247 -88.98119134		Deep													
268 269				3.73921229 -88.98120202		Deep													
269				3.73858212-88.981212713.73795194-88.98122340		Deep Deep						-							
271				3.73732177 -88.98123408		Deep													
272				3.73669159 -88.98124477		Deep													
273				3.73606142 -88.98125545 3.73543124 -88.98126614		Deep Deep						_							
274 275				3.73480107 -88.98127682	16.50 M P	Deep						-							
276			275 43	3.73417089 -88.98128750	17.50	Deep													
277				3.73354072 -88.98129819	13.00 M P			4											
278 279				3.74361576 -88.98025798 3.74298559 -88.98026868	4.00 S P 6.50 M P		2	1 A 1 A	S D	11	B S		1 2					2	
280				3.74235541 -88.98027938	9.50 M P								-						
281			280 43	3.74172524 -88.98029008	11.50 M P														
282				3.74109506 -88.98030077 3.74046489 -88.98031147	13.50 M P 13.00 M P													4	
283 284				3.73983472 -88.98032217	14.00 M P							-						1	
285			284 43	3.73920454 -88.98033286	15.00 M P														
286				3.73857437 -88.98034356	17.00	Deep													
287 288				3.73794419-88.980354253.73731402-88.98036495		Deep Deep													
288				3.73668384 -88.98037564		Deep						-							
290			289 43	3.73605367 -88.98038633		Deep													
291				3.73542349 -88.98039703	45.00 14	Deep													
292 293				3.73479332 -88.98040772 3.73416314 -88.98041841	15.00 M P 14.00 M P							-			<u> </u>				
293				3.73353297 -88.98042911	7.00 R P														
295				3.74360800 -88.97938876	4.00 M P		2						1 1					2	

A	I J K	L	M N C) P	Q	R	S	Т	U	V	W	X Y	Z AA	AB	AC AD	AE AF	AG	AH AI	AJ AK
				open and the second and the second and the second and the second and the second and the second and the second and the second and the second and the second and the second and the second and the second and the second and the second and the second and the second and the second and the second and the second and the second and the second and the second and the second and the second and the second and the second and the second and the second and the second and the second and the second and the second and the second and the second and the second and the second and the second and the second and the second and the second and the second and the second and the second and the second and the second and the second and the second and the second and the second and the second and the second and the second and the second and the second and the second and the second and the second and the second and the second and the second and the second and the second and the second and the second and the second and the second and the second and the second and the second and the second and the second and the second and the second and the second and the second and the second and the second and the second and the second and the second and the second and the second and the second and the second and the second and the second and the second and the second and the second and the second and the second and the second and the second and the second and the second and the second and the second and the second and the second and the second and the second and the second and the second and the second and the second and the second and the second and the second and the second and the second and the second and the second and the second and the second and the second and the second and the second and the second and the second and the second and the second and the second and the second and the second and the second and the second and the second and the second and the second and the second and the second and the second and the second and the second and the second a											/ /				
						/													
		50-05-05-05-05-05-05-05-05-05-05-05-05-0	pations of the patients of the	Stell Competence of the contract of the contract of the contract of the contract of the contract of the contract of the contract of the contract of the contract of the contract of the contract of the contract of the contract of the contract of the contract of the contract of the contract of the contract of the contract of the contract of the contract of the contract of the contract of the contract of the contract of the contract of the contract of the contract of the contract of the contract of the contract of the contract of the contract of the contract of the contract of the contract of the contract of the contract of the contract of the contract of the contract of the contract of the contract of the contract of the contract of the contract of the contract of the contract of the contract of the contract of the contract of the contract of the contract of the contract of the contract of the contract of the contract of the contract of the contract of the contract of the contract of the contract of the contract of the contract of the contract of the contract of the contract of the contract of the contract of the contract of the contract of the contract of the contract of the contract of the contract of the contract of the contract of the contract of the contract of the contract of the contract of the contract of the contract of the contract of the contract of the contract of the contract of the contract of the contract of the contract of the contract of the contract of the contract of the contract of the contract of the contract of the contract of the contract of the contract of the contract of the contract of the contract of the contract of the contract of the contract of the contract of the contract of the contract of the contract of the contract of the contract of the contract of the contract of the contract of the contract of the contract of the contract of the contract of the contract of the contract of the contract of the contract of the contract of the contract of the contract of the contract of the contra	. /				/					/ /	/ / .	/ / /	/ /	States and States and States and States and States and States and States and States and States and States and States and States and States and States and States and States and States and States and States and States and States and States and States and States and States and States and States and States and States and States and States and States and States and States and States and States and States and States and States and States and States and States and States and States and States and States and States and States and States and States and States and States and States and States and States and States and States and States and States and States and States and States and States and States and States and States and States and States and States and States and States and States and States and States and States and States and States and States and States and States and States and States and States and States and States and States and States and States and States and States and States and States and States and States and States and States and States and States and States and States and States and States and States and States and States and States and States and States and States and States and States and States and States and States and States and States and States and States and States and States and States and States and States and States and States and States and States and States and States and States and States and States and States and States and States and States and States and States and States and States and States and States and States and States and States and States and States and States and States and States and States and States and States and States and States and States and States and States and States and States and States and States and States and States and States and States and States and States and States and States and States and States and States and States and States and States and States and States and States and States and States and States and States and States and States and States and	/ / ,
			13		ŝ. /														
										/ /	/				/ /.	/ /.	/		ill ⁰¹
			6 ⁰	Sat Nor	/					<u>di</u> /				/ /	, NOL		/ /	/ / /	
		it ^e	Ste Ste							× /						-TWO	55 /		ater /
		13	10	34 10					1 the second	/ /	/	-Sign		10		1.1 ²⁶ / 5 ¹	" /、	12/5	. I'me
		1 AN	S.	Line Roll					S.M.	2 1	<u>^</u>	2° / 2 /	Mr /	/ ⁰⁰ /	cp ^{itt}	5 ¹⁵ 20	/ S /	June Her	
				Why dec				1	elow Sufact selow Sufact selow Sufact selow Sufact potemotic	Beton cispus POTCR: P	1,10	30 18 ⁰⁰ 14	<mark>° /</mark> / ,	N / 6	× / /	1 ¹¹⁰ / 2 ⁶¹ / 2	**** ×	1° / 20 / 2	SWC COV
		OTH	THOI.				/	atum Euro	JSU"		C.J.	eon sull of a sull of a sull of a sull of a sull of a sull of a sull of a sull of a sull of a sull of a sull of a sull of a sull of a sull of a sull of a sull of a sull of a sull of a sull of a sull of a sull of a sull of a sull of a sull of a sull of a sull of a sull of a sull of a sull of a sull of a sull of a sull of a sull of a sull of a sull of a sull of a sull of a sull of a sull of a sull of a sull of a sull of a sull of a sull of a sull of a sull of a sull of a sull of a sull of a sull of a sull of a sull of a sull of a sull of a sull of a sull of a sull of a sull of a sull of a sull of a sull of a sull of a sull of a sull of a sull of a sull of a sull of a sull of a sull of a sull of a sull of a sull of a sull of a sull of a sull of a sull of a sull of a sull of a sull of a sull of a sull of a sull of a sull of a sull of a sull of a sull of a sull of a sull of a sull of a sull of a sull of a sull of a sull of a sull of a sull of a sull of a sull of a sull of a sull of a sull of a sull of a sull of a sull of a sull of a sull of a sull of a sull of a sull of a sull of a sull of a sull of a sull of a sull of a sull of a sull of a sull of a sull of a sull of a sull of a sull of a sull of a sull of a sull of a sull of a sull of a sull of a sull of a sull of a sull of a sull of a sull of a sull of a sull of a sull of a sull of a sull of a sull of a sull of a sull of a sull of a sull of a sull of a sull of a sull of a sull of a sull of a sull of a sull of a sull of a sull of a sull of a sull of a sull of a sull of a sull of a sull of a sull of a sull of a sull of a sull of a sull of a sull of a sull of a sull of a sull of a sull of a sull of a sull of a sull of a sull of a sull of a sull of a sull of a sull of a sull of a sull of a sull of a sull of a sull of a sull of a sull of a sull of a sull of a sull of a sull of a sull of a sull of a sull of a sull of a sull of a sull of a sull of a sull of a sull of a sull of a sull of a sull of a sull of a sull of a sull of a sull of a sull of a sull of a sull of a su		atun		Not All	· / &	$\left \left	/ 5 ³⁵ /
		locitie /	lec.	1 × 1 × 1			13/	num /	210 ¹¹	15° / 15	× /.	don use	ame.	nine	50 15		1.54	incu and	sì /
	Super Super Super Super Super Super Super Super Super Super Super Super Super Super Super Super Super Super Super Super Super Super Super Super Super Super Super Super Super Super Super Super Super Super Super Super Super Super Super Super Super Super Super Super Super Super Super Super Super Super Super Super Super Super Super Super Super Super Super Super Super Super Super Super Super Super Super Super Super Super Super Super Super Super Super Super Super Super Super Super Super Super Super Super Super Super Super Super Super Super Super Super Super Super Super Super Super Super Super Super Super Super Super Super Super Super Super Super Super Super Super Super Super Super Super Super Super Super Super Super Super Super Super Super Super Super Super Super Super Super Super Super Super Super Super Super Super Super Super Super Super Super Super Super Super Super Super Super Super Super Super Super Super Super Super Super Super Super Super Super Super Super Super Super Super Super Super Super Super Super Super Super Super Super Super Super Super Super Super Super Super Super Super Super Super Super Super Super Super Super Super Super Super Super Super Super Super Super Super Super Super Super Super Super Super Super Super Super Super Super Super Super Super Super Super Super Super Super Super Super Super Super Super Super Super Super Super Super Super Super Super Super Super Super Super Super Super Super Super Super Super Super Super Super Super Super Super Super Super Super Super Super Super Super Super Super Super Super Super Super Super Super Super Super Super Super Super Super Super Super Super Super Super Super Super Super Super Super Super Super Super Super Super Super Super Super Super Super Super Super Super Super Super Super Super Super Super Super Super Super Super Super Super Super Super Super Super Super Super Super Super Super Super Super Super Super Super Super Super Super Super Super Super Super Super Super Super Super Super Super Super Super Super Super Super Super Super Super Super Super Super		· / /	inte indi		al Rate Fu	Ine in	at All		ispu	Alle	end service and se		e ⁰ / 1	25 / 2N3 /	JUD ST.	× / å	IDI' BUD A	ino /
	ooin of	Sec (Nec				18	N ^{SY}	Nec	1250		Neo	19 ⁵	Intr. Intr.	1.340	1300 10	not culo		1115 080	1.8/
	SA PRINCIPALITY	100	(H) an			/ * /	WHU.	p. A.	S / 2	Se la	r" /a	St John /	0m. 0m.	1 1/2 /	Car nthe	m ⁱ tro	NYM /	flet. nia	. Se /
	nphi iiiuu	die	Mr Mill	TRUE THUE		مي کر	~ / e ⁵	· / 8	ame	100	10		· / 13 · / 1	<u>@`</u> 8	³⁰ / x ⁵⁰ / x	nio mno ri	04. 1.3	5	~~/~ /~
	sal al		101/01/0	Sar Con	140	NN	N.	N.	/ 80 ⁰	80.	80.	(10), Co.	<u>/ rv</u>	10	/ + ⁶¹ / v ⁶¹	101. MM.	Mar	154 15	1 58 / 58
296	295 43.7429778	3-88.97939946	6.00 M P	Í	2	2	A	D	Í	Í		1	0 ⁰⁰⁰	1		Internet and a second and a second and a second and a second and a second and a second and a second and a second and a second a s	ſ	2	10 ¹² 10 ¹²
297	296 43.7423476	E 99.07041017	8.50 M P		- 1		~	0										1	
297						4	_											1	
298 299	297 43.7417174		10.00 M P		1	1	D	U						I		├ ──			
299	298 43.7410873		11.00 M P																
300		3 -88.97944229	12.50 M P																
301	300 43.7398269	6 -88.97945299	13.00 M P																
302		8 -88.97946370	14.00 M P										1				l		1
302 303		1 -88.97947440	15.00 M P													1 1	1		
304		3 -88.97948511		Deep										<u> </u>		1 1	1		
			+ $+$ $+$								-				<u> </u>	+ +			
305		6 -88.97949581		Deep							_			I		↓ ↓ ↓ ↓ ↓			
306	305 43.7366760			Deep												<u> </u>	1		
307	306 43.7360459			Deep													1		
308	307 43.7354157	3 -88.97952792	14.00 M P		T									_					
309	308 43.7347855	6 -88.97953862	13.00 S P															1	
310	309 43.7341553			Terrestrial												1 1	1		
310	310 43.7429700		5.50 M P		2							1						2	
					3							1			<u>├── </u>	<u>↓ </u>			
312	311 43.7423398		7.50 M P		2				1 B	0		1		I	├──	├ ──		2	
313	312 43.7417097		9.50 M P													<u> </u>	1		
314		4 -88.97856239	10.00 M P																
315	314 43.7404493	7 -88.97857311	11.00 M P																
316	315 43.7398191		12.00 M P		1				1 B	U U								1	
317	316 43.7391890		13.00 M P														1		
318	317 43.7385588		13.00 M P													1 1	1		
319						1	n				_								
	318 43.7379286						D	0											
320		0 -88.97862667	14.00 M P																
321		2 -88.97863739	14.00 M P																
322	321 43.7360381	5 -88.97864810	13.50 M P		T									_					
323	322 43.7354079	7 -88.97865881	13.00 M P																
324		0 -88.97866952	10.50 M P														1		
325	324 43.7429622		3.50 M P		2	1	N	D			-	1					1	 ^	
326	324 43.7429022 325 43.7423321		6.00 M P		2			-	1 B		-			<u> </u>		<u> </u>	l	2	
					- 2				I B	0						<u> </u>	I		
327	326 43.7417019		8.50 M P		2	1		U				1				↓ ↓ ↓ ↓ ↓ ↓ ↓ ↓ ↓ ↓ ↓ ↓ ↓ ↓ ↓ ↓ ↓ ↓ ↓ ↓ ↓ ↓ ↓ ↓ ↓ ↓ ↓ ↓ ↓ ↓ ↓ ↓ ↓ ↓ ↓ ↓ ↓ ↓ ↓ ↓ ↓ ↓ ↓ ↓ ↓ ↓ ↓ ↓ ↓ ↓ ↓ ↓ ↓ ↓ ↓ ↓ ↓ ↓ ↓ ↓ ↓ ↓ ↓ ↓ ↓ ↓ ↓ ↓ ↓ ↓ ↓ ↓ ↓ ↓ ↓ ↓ ↓ ↓ ↓ ↓ ↓ ↓ ↓ ↓ ↓ ↓ ↓ ↓ ↓ ↓ ↓ ↓ ↓ ↓ ↓ ↓ ↓ ↓ ↓ ↓ ↓ ↓ ↓ ↓ ↓ ↓ ↓ ↓ ↓ ↓ ↓ ↓ ↓ ↓ ↓ ↓ ↓ ↓ ↓ ↓ ↓ ↓ ↓ ↓ ↓ ↓ ↓ ↓ ↓ ↓ ↓ ↓ ↓ ↓ ↓ ↓ ↓ ↓ ↓ ↓ ↓ ↓ ↓ ↓ ↓ ↓ ↓ ↓ ↓ ↓ ↓ ↓ ↓ ↓ ↓ ↓ ↓ ↓ ↓ ↓ ↓ ↓ ↓ ↓ ↓ ↓ ↓ ↓ ↓ 		2	
328	327 43.7410717		9.50 M P		1	1	В	U									1	1	
329	328 43.7404416		10.00 M P		1							1						1	
330	329 43.7398114		10.50 M P														1		
331	330 43.7391812		11.00 M P														1		
332	331 43.7385510		12.00 M P					,	V N							1 1	1		
333	332 43.7379209		12.00 M P							. 5	-			<u> </u>		1 1	1		
000					<u> </u>											<u>↓ </u>			
334	333 43.7372907		12.00 M P													<u> </u>			
335	334 43.7366605		12.00 M P														1		
336	335 43.7360303	8 -88.97777898	12.00 M P		1				1 B	U									
337	336 43.7354002	0 -88.97778970	11.00 M P																
338	337 43.7347700			Temporary Obstacle													1		
339	338 43.7423243		3.50 S P		2				1 B	C C		1 2				1 1	1	1	
340	339 43.7416941		6.50 M P		2				10			1 2		<u> </u>		<u> </u>	l	2	
340					3											<u>↓ </u>		-	
341	340 43.7410639		8.00 M P		2	1	N	U	1 B	U		2				<u> </u>	1	2	
342	341 43.7404338		8.50 M P														1		
343	342 43.7398036		9.00 M P		2				1 B	U				_				2	
344	343 43.7391734		10.00 M P		2													2	
	0.0			1								1			I I	1I	1	–	I I I

Image: state of the state of the state of the state of the state of the state of the state of the state of the state of the state of the state of the state of the state of the state of the state of the state of the state of the state of the state of the state of the state of the state of the state of the state of the state of the state of the state of the state of the state of the state of the state of the state of the state of the state of the state of the state of the state of the state of the state of the state of the state of the state of the state of the state of the state of the state of the state of the state of the state of the state of the state of the state of the state of the state of the state of the state of the state of the state of the state of the state of the state of the state of the state of the state of the state of the state of the state of the state of the state of the state of the state of the state of the state of the state of the state of the state of the state of the state of the state of the state of the state of the state of the state of the state of the state of the state of the state of the state of the state of the state of the state of the state of the state of the state of the state of the state of the state of the state of the state of the state of the state of the state of the state of the state of the state of the state of the state of the state of the state of the state of the state of the state of the state of the state of the state of the state of the state of the state of the state of the state of the state of the state of the state of the state of the state of the state of the state of the state of the state of the state of the state of the state of the state of the state of the state of the state of the state of the state of the state of the state of the state of the state of the state of the state of the state of the state of the state of the state of the state of the state of the state of the state of the state of the state of the state of the s	A	I J K	L M	N O	P	Q	R	S	Т	U V	W	X	ΥZ	AA	AB	AC AE) AE	AF	AG	AH AI	AJ AK
346 346 3473791312 83.6786767 11.00 M P 1 I I I I I I I I I I I I I I I I I I I I I I I I I I I I I I I I I I I I I I I I I I I I I I I I I I I I I I I I I I I I I I I I I I I I I I I I I I I I I I I I I I I I I I I I I I I I I I I I I I I I I I I I I I I I I I <t< td=""><td></td><td></td><td>- iccalions</td><td>ite locale</td><td>5⁶⁰ (2¹)</td><td>LOBE REL</td><td>/</td><td></td><td></td><td>rittol</td><td></td><td>e^s</td><td></td><td></td><td></td><td>mot</td><td></td><td>weed 5</td><td></td><td></td><td>Net mildi</td></t<>			- iccalions	ite locale	5 ⁶⁰ (2 ¹)	LOBE REL	/			rittol		e ^s				mot		weed 5			Net mildi
346 346 3473791312 83.6786767 11.00 M P 1 I I I I I I I I I I I I I I I I I I I I I I I I I I I I I I I I I I I I I I I I I I I I I I I I I I I I I I I I I I I I I I I I I I I I I I I I I I I I I I I I I I I I I I I I I I I I I I I I I I I I I I I I I I I I I I <t< td=""><td></td><td>st</td><td>et estimic could straight the section of</td><td>OBYO15</td><td>shren the part of the part of the part of the part of the part of the part of the part of the part of the part of the part of the part of the part of the part of the part of the part of the part of the part of the part of the part of the part of the part of the part of the part of the part of the part of the part of the part of the part of the part of the part of the part of the part of the part of the part of the part of the part of the part of the part of the part of the part of the part of the part of the part of the part of the part of the part of the part of the part of the part of the part of the part of the part of the part of the part of the part of the part of the part of the part of the part of the part of the part of the part of the part of the part of the part of the part of the part of the part of the part of the part of the part of the part of the part of the part of the part of the part of the part of the part of the part of the part of the part of the part of the part of the part of the part of the part of the part of the part of the part of the part of the part of the part of the part of the part of the part of the part of the part of the part of the part of the part of the part of the part of the part of the part of the part of the part of the part of the part of the part of the part of the part of the part of the part of the part of the part of the part of the part of the part of the part of the part of the part of the part of the part of the part of the part of the part of the part of the part of the part of the part of the part of the part of the part of the part of the part of the part of the part of the part of the part of the part of the part of the part of the part of the part of the part of the part of the part of the part of the part of the part of the part of the part of the part of the part of the part of the part of the part of the part of the part of the part of the part of the part of the part of the part of the part of the part of the part of the part of the part of the part of</td><td></td><td>/4</td><td>uliness sp</td><td>colum Fus</td><td>Below Surface</td><td>UNHOWN CISPUS CUTY</td><td>Below Surface</td><td>Uninown</td><td>ndenersun</td><td>schingturn.</td><td>SPIN NO</td><td>onnonwate</td><td>state of a</td><td>sed duck</td><td>weed weren w</td><td>1. 10 10 10 10 10 10 10 10 10 10 10 10 10</td></t<>		st	et estimic could straight the section of	OBYO15	shren the part of the part of the part of the part of the part of the part of the part of the part of the part of the part of the part of the part of the part of the part of the part of the part of the part of the part of the part of the part of the part of the part of the part of the part of the part of the part of the part of the part of the part of the part of the part of the part of the part of the part of the part of the part of the part of the part of the part of the part of the part of the part of the part of the part of the part of the part of the part of the part of the part of the part of the part of the part of the part of the part of the part of the part of the part of the part of the part of the part of the part of the part of the part of the part of the part of the part of the part of the part of the part of the part of the part of the part of the part of the part of the part of the part of the part of the part of the part of the part of the part of the part of the part of the part of the part of the part of the part of the part of the part of the part of the part of the part of the part of the part of the part of the part of the part of the part of the part of the part of the part of the part of the part of the part of the part of the part of the part of the part of the part of the part of the part of the part of the part of the part of the part of the part of the part of the part of the part of the part of the part of the part of the part of the part of the part of the part of the part of the part of the part of the part of the part of the part of the part of the part of the part of the part of the part of the part of the part of the part of the part of the part of the part of the part of the part of the part of the part of the part of the part of the part of the part of the part of the part of the part of the part of the part of the part of the part of the part of the part of the part of the part of the part of the part of the part of the part of the part of the part of the part of the part of		/4	uliness sp	colum Fus	Below Surface	UNHOWN CISPUS CUTY	Below Surface	Uninown	ndenersun	schingturn.	SPIN NO	onnonwate	state of a	sed duck	weed weren w	1. 10 10 10 10 10 10 10 10 10 10 10 10 10
346 346 3473791312 83.6786767 11.00 M P 1 I I I I I I I I I I I I I I I I I I I I I I I I I I I I I I I I I I I I I I I I I I I I I I I I I I I I I I I I I I I I I I I I I I I I I I I I I I I I I I I I I I I I I I I I I I I I I I I I I I I I I I I I I I I I I I <t< th=""><th>1 Entry</th><th>anding of Jule Int</th><th>ongitude la</th><th>in the oninants</th><th>amped normants</th><th></th><th>eal Pate</th><th>phyllum.</th><th>P. AUT</th><th>P:Sportanogetor</th><th>STCR: ANNU</th><th>R. Spar</th><th>ceratophylic</th><th>ratophylic char</th><th>a.Mus</th><th>cane</th><th>anna minu</th><th>a trisuriopt</th><th>White He</th><th>aville unia p</th><th>indea 1</th></t<>	1 Entry	anding of Jule Int	ongitude la	in the oninants	amped normants		eal Pate	phyllum.	P. AUT	P:Sportanogetor	STCR: ANNU	R. Spar	ceratophylic	ratophylic char	a.Mus	cane	anna minu	a trisuriopt	White He	aville unia p	indea 1
346 346 3473791312 83.6786767 11.00 M P 1 I I I I I I I I I I I I I I I I I I I I I I I I I I I I I I I I I I I I I I I I I I I I I I I I I I I I I I I I I I I I I I I I I I I I I I I I I I I I I I I I I I I I I I I I I I I I I I I I I I I I I I I I I I I I I I <t< td=""><td>-</td><td>244 42 7295 4220</td><td></td><td></td><td>70</td><td></td><td>N.</td><td></td><td></td><td>$^{\mathbf{x}} ^{\mathbf{x}}$</td><td>-</td><td></td><td></td><td></td><td>$\leftarrow \vee \leftarrow$</td><td></td><td></td><td>/ */</td><td><u>~</u></td><td><u> </u></td><td>1 5 7 5</td></t<>	-	244 42 7295 4220			70		N.			$ ^{\mathbf{x}} ^{\mathbf{x}} $	-				$\leftarrow \vee \leftarrow$			/ */	<u>~</u>	<u> </u>	1 5 7 5
343 347 347 347 347 347 347 347 347 347 347 347 347 347 347 347 347 347 347 347 347 347 347 347 347 347 347 347 347 347 347 347 347 347 347 347 347 347 347 347 347 347 347 347 347 347 347 347 347 347 347 347 347 347 347 347 347 347 347 347 347 347 347 347 347 347 347 347 347 347 347 347 347 347 347 347 347 347 347 347 347 347 347 347 347 347 347 347 347 347 347 347 347 347 347 347 347 347 347 347 347 347 347 347 347 347 3	345										_		1								
343 347 347 347 347 347 347 347 347 347 347 347 347 347 347 347 347 347 347 347 347 347 347 347 347 347 347 347 347 347 347 347 347 347 347 347 347 347 347 347 347 347 347 347 347 347 347 347 347 347 347 347 347 347 347 347 347 347 347 347 347 347 347 347 347 347 347 347 347 347 347 347 347 347 347 347 347 347 347 347 347 347 347 347 347 347 347 347 347 347 347 347 347 347 347 347 347 347 347 347 347 347 347 347 347 347 3	340					1	1	P					1								
349 348 3.7300220 88.9760087 10.00 M P 2 1 B U I I I I I I I I I I I I I I I I I I I I I I I I I I I I I I I I I I I I I I I I I I I I I I I I I I I I I I I I I I I I I I I I I I I I I I I I I I I I I I I I I I I I I I I I I I I I I I I I I I I I I I I I I I I <td< td=""><td>3/8</td><td></td><td></td><td></td><td></td><td>1</td><td></td><td>D</td><td>0</td><td>1 B</td><td>11</td><td></td><td>-</td><td></td><td></td><td></td><td></td><td></td><td></td><td>1</td><td></td></td<>	3/8					1		D	0	1 B	11		-							1	
950 349 37332422 88.97692000 9.50 M P P P P P P P P P P P P P P P P P P P P P P P P P P P P P P P P P P P P P P P P P P P P P P P P P P P P P P P P P P P P P P P P P P P P P P P P P P P P P P P P P P P P P P P P P P P P P P P P P P P P P P P P P P P P P P P P	3/0					2					0		-							2	
bit 3804 3.7476225 88.9769313 8.00 P 2 1 2 1 2 1 2 2 1 2 1 2 2 1 2 1 2 1 2 1 2 1 2 1 2 1 2 1 2 1 2 2 1 2 1 2 2 2 1 2 1 2 2 2 2 1 1 1 2 2 2 2 1 1 1 2 2 2 2 1 1 1 1 2 2 2 2 2 2 2 2 2 2 2 2 2 2 2 2 2 2 2 2 2 2 2 2 2 2 2 2 2 2 2 2 2 2 2 2 2 2 2 2 2 2 2 2 2 2 2 2 2	350					2				10	0										
352 351 43.74105621 88.97595482 5.00 M P 2 1 A S I I I I I I I I I I I I I I I I I I I I I I I I I I I I I I I I I I I I I I I I I I I I I I I I I I I I I I I I I I I I I I I I I I I I I I I I I I I I I I I I I I I I I I I I I I I I I I I I I I I I I I I I I I I <	351					2	1	B		2 B	11		-								
353 352 354 354 354 354 1 0 0 2 354 354 35797568 8.00 P 2 1 1 0 0 2 356 356 356 35797578 9.00 P 2 0 0 0 2 0 0 0 2 0 0 0 2 0 0 0 0 2 0 0 0 0 0 0 2 0 0 0 0 0 0 0 0 0 0 0 0 0 0 0 0 0 0 0 0 0 0 0 0 0 0 0 0 0 0 0 0 0 0 0 0 0 0 0 0 0 0 0 0 0 0 0 0 0 0 0 0 0 0 0 0 0 0 0 0 0 0 <	352					2			D	20	0	1	2							2	
354 353 43.73975868 88.9759705 80.0 M P 2 I I I I I I I I I I I I I I I I I I I I I I I I I I I I I I I I I I I I I I I I I I I I I I I I I I I I I I I I I I I I I I I I I I I I I I I I I I I I I I I I I I I I I I I I I I I I I I I I I I I I I I I I I I I I I	353					2			S		_		1							-	
355	354					2			S S											- 2	
357 356 37700534 98.97600283 9.00 M P 2 2 B U 2 B U C C C C C C C C C C C C C C C C C C C C C C C C C C C C C C C C C C C C C C C C C C C C C C C C C C C C C C C C C C C C C C C C C C C C C C C C C C C C C C C C C C C C C C C C C C C C C C C C C C C C C C C C	355					2		0	0	1 8	c										
357 356 37700534 98.97600283 9.00 M P 2 2 B U 2 B U C C C C C C C C C C C C C C C C C C C C C C C C C C C C C C C C C C C C C C C C C C C C C C C C C C C C C C C C C C C C C C C C C C C C C C C C C C C C C C C C C C C C C C C C C C C C C C C C C C C C C C C C	356					2					5		-							2	
358 367 43.73727516 88.97601927 9.00 M P 1 I I I I I I I I I I I I I I I I I I I I I I I I I I I I I I I I I I I I I I I I I I I I I I I I I I I I I I I I I I I I I I I I I I I I I I I I I I I I I I I I I I I I I I I I I I I I I I I I I I I I I I I I I I I I I I <	357					-	2	P		2 8										2	
359 358 43.73664499 88.97603001 10.00 M P 1 I I I I I I I I I I I I I I I I I I I I I I I I I I I I I I I I I I I I I I I I I I I I I I I I I I I I I I I I I I I I I I I I I I I I I I I I I I I I I I I I I I I I I I I I I I I I I I I I I I I I I I I I I I I I I I	358					2	2	0	0		-										
360 359 43.73601482-88.9760475 9.00 M P 1 1B U U U U U U U U U U U U U U U U U U U U U U U U U U U U U U U U U U U U U U U U U U U U U U U U U U U U U U U U U U U U U U U U U U U U U U U U U U U U U U U U U U U U U U U U U U U U U U U U U U U U U U U U U U U U U <	350					1					_									1	
361 360 43.73538464 98.97607149 85.0 M P 2 2B U 1 N U Image: Constraint of the constraint of the constraint of the constraint of the constraint of the constraint of the constraint of the constraint of the constraint of the constraint of the constraint of the constraint of the constraint of the constraint of the constraint of the constraint of the constraint of the constraint of the constraint of the constraint of the constraint of the constraint of the constraint of the constraint of the constraint of the constraint of the constraint of the constraint of the constraint of the constraint of the constraint of the constraint of the constraint of the constraint of the constraint of the constraint of the constraint of the constraint of the constraint of the constraint of the constraint of the constraint of the constraint of the constraint of the constraint of the constraint of the constraint of the constraint of the constraint of the constraint of the constraint of the constraint of the constraint of the constraint of the constraint of the constraint of the constraint of the constraint of the constraint of the constraint of the constraint of the constraint of the constraint of the constraint of the constraint of the constraint of the constraint of the constraint of the constraint of the constraint of the constraint of the constraint of the constraint of the constraint of the constraint of the constraint of the constraint of the constraint of the constraint of the constraint of the constraint of the constraint of the constraint of the constraint of the constraint of the constraint of the constraint of the constraint of the constraint of the constraint of the constraint of the constraint of the constraint of the constraint of the constraint of the constraint of the constraint of the constraint of the constraint of the constra	360					1	1	B													
362 361 43.73475447 -88.97607297 5.50 M P 1 I I I I I I I I I I I I I I I I I I I I I I I I I I I I I I I I I I I I I I I I I I I I I I I I I I I I I I I I I I I I I I I I I I I I I I I I I I I I I I I I I I I I I I I I I I I I I I I I I I I I I I I I I I I I I <t< td=""><td></td><td></td><td></td><td></td><td></td><td>2</td><td></td><td>-</td><td>U U</td><td>1 N</td><td>11</td><td></td><td></td><td></td><td></td><td></td><td>-</td><td></td><td></td><td>2</td><td></td></t<>						2		-	U U	1 N	11						-			2	
363 362 43.73412429 88.97607297 5.50 M P 1 1 B C C C C C C C C C C C C C C C C C C C C C C C C C C C C C C C C C C C C C C C C C C C C C C C C C C C C C C C C C C C C C C C C C C C C C C C C C C C C C C C C C C C C C C C C C C C C C C C C C C C C C C C C C C C <td< td=""><td>362</td><td></td><td></td><td></td><td></td><td>2</td><td></td><td></td><td>U U</td><td></td><td>-</td><td></td><td>1</td><td></td><td></td><td></td><td></td><td></td><td></td><td>1</td><td></td></td<>	362					2			U U		-		1							1	
365 364 43.73915789 88.97511789 6.00 M P 2 1 B S 1 2 1 2 1 2 1 2 1 2 1 2 1 2 1 2 1 2 1 2 1 2 1 2 1 2 1 2 1 2 1 2 1 2 1 2 1 1 1 1 1 1 1 1 1 1 1 1 1 1 1 1 1 1 1 1 1 1 1 1 1 1 1 1 1 1 1 1 1 1 1 1 1 1 1 1 1 1 1 1 1 1 1 1 1 1 1 1 1 1 1 1 1 1 1 1 1 1 1 1 1 1 1 1 1 1 1 1	363					1		5	<u> </u>								-			1	
365 364 43.73915789 88.97511789 6.00 M P 2 1 B S 1 2 1 2 1 2 1 2 1 2 1 2 1 2 1 2 1 2 1 2 1 2 1 2 1 2 1 2 1 2 1 2 1 2 1 2 1 1 1 1 1 1 1 1 1 1 1 1 1 1 1 1 1 1 1 1 1 1 1 1 1 1 1 1 1 1 1 1 1 1 1 1 1 1 1 1 1 1 1 1 1 1 1 1 1 1 1 1 1 1 1 1 1 1 1 1 1 1 1 1 1 1 1 1 1 1 1 1	364					1	1	B	S								-			1	
366 366 43.73852772-88.97512864 6.00 M P 2 1 A S 2 2 37 36 43.73852772-88.97512864 6.00 M P 2 2 B S 1 1 1 1 1 1 1 1 1 1 1 1 1 1 1 1 1 1 1 1 1 1 1 1 1 1 1 1 1 1 1 1 1 1 1 1 1 1 1 1 1 1 1 1 1 1 1 1 1 1 1 1 1 1 1 1 1 1 1 1 1 1 1 1 1 1 1 1 1 1 1 1 1 1 1 1 1 1 1 1 1 1 1 1 1 1 1 1 1 1 1 1 1 1 1 1 1 <	365					2			S			1	2							2	
368 367 43.73537685 88.97518238 8.00 M P 2 A A A A A A A A A A A A A A A A A A A A A A A A A A A A A A A A A A A A A A A A A A A A A A A A A A A A A A A A A A A A A A A A A A A A A A A A A A A A A A A A A A A A A A A A A A A A A A A A A A A A A A A A A A A A A A <	366					2			S											-	
368 367 43.73537685 88.97518238 8.00 M P 2 A A A A A A A A A A A A A A A A A A A A A A A A A A A A A A A A A A A A A A A A A A A A A A A A A A A A A A A A A A A A A A A A A A A A A A A A A A A A A A A A A A A A A A A A A A A A A A A A A A A A A A A A A A A A A A <	367					2			S				1							2	
370 369 43.73411650-88.97520388 6.00 M P 2 I I B U 2 I C 2 C 1 B U 2 C C 2 2 C 1 B U 1 2 C C 2 2 C 1 B U 1 B U 1 D C C C 2 C C C C C C C C C C C C C C C C C C C C C C C C C C C C C C C C C C C C C C C C C C C C C C C C C C C C C C C C C C C C C C C C C C C C C C C	368					2		5	Ŭ				2							2	
370 369 43.73411650-88.97520388 6.00 M P 2 I I B U 2 I C 2 C 1 B U 2 C C 2 2 C 1 B U 1 2 C C 2 2 C 1 B U 1 B U 1 D C C C 2 C C C C C C C C C C C C C C C C C C C C C C C C C C C C C C C C C C C C C C C C C C C C C C C C C C C C C C C C C C C C C C C C C C C C C C C	369					2							—							2	
371 370 43.73348633 -88.97521462 4.00 M P 2 2 B U 1 B U 1 2 U 1 2 U 1 2 U 1 2 U 1 2 U 1 2 U 1 2 U 1 2 U 1 2 U 1 2 U 1 2 U 1 2 U 1 2 U 1 2 U 1 2 U 1 2 U 1 2 U 1 2 U 1 2 U 1 2 U 1 2 U 1 2 U 1 2 U 1 2 U 1 2 U 1 2 U 1 2 U 1 1 1 1 1 1 1 1 1 1 1 1 1 1 1 1 1 1 1 1 1 1 1	370					2				1 B	U		_	+					-+	2	
372 371 43.73536906 88.97431328 7.00 M P 2 L L 2 L L 2 L L 2 L L 2 L L L L L L L L L L L L L L L L L L L L L L L L L L L L L L L L L L L L L L L L L L L L L L L L L L L L L L L L L L L L L L L L L L L L L L L L L L L L L L L L L L L L L L L L L L L L L L L L L <td< td=""><td>371</td><td></td><td></td><td></td><td></td><td>2</td><td>2</td><td>В</td><td>U</td><td></td><td>U</td><td>1</td><td></td><td>1</td><td></td><td></td><td></td><td></td><td></td><td>2</td><td></td></td<>	371					2	2	В	U		U	1		1						2	
373 372 43.7347888 -88.97432403 7.00 M P 2 1 B U 2 2 C 1 2 C 1 2 C 2 2 C 1 2 C 1 2 C 2 2 C 1 2 C 1 2 C 2 2 C 1 2 C 1 2 C 2 2 C 1 2 C 1 2 C 1 2 C 1 2 C 1 2 C 1 2 C 1 2 C 1 2 C 1 2 C 1 2 C 1 1 C C 1 2 C 1 1 C C C 1 2 C 1 1 C C C 1 2 C C 1 C C C C C C C C C C C C <td< td=""><td>372</td><td></td><td></td><td></td><td></td><td>-</td><td></td><td></td><td></td><td></td><td>Ŭ</td><td></td><td></td><td>1</td><td></td><td></td><td></td><td></td><td></td><td>2</td><td></td></td<>	372					-					Ŭ			1						2	
374 373 43.73410871 88.974334793 5.00 M P 2 2 N D 1 2 0 2 2 1 2 1 2 2 2 1 2 1 2 2 2 1 2 1 2 2 2 1 2 1 2 2 2 2 1 2 1 2 2 2 2 2 2 2 1 2 2 2 2 2 2 2 2 2 2 2 2 2 2 2 2 2 2 2 2 2 2 2 2 2 2 2 2 2 2 2 2 2 2 2 2 2 2 2 2 2 2 2 2 2 2 2 2 2 2 2 2 2 2 2 2 2 2 2 2 2 2 2 2 2 2	373					2	1	В	U										-+	2	
375 374 43.73347853 88.97434555 4.00 M P 2 1 B U 1 I I I 2 2 376 375 43.73536125 88.97344417 5.00 M P 2 I I I I I I I I I I I I I I I I I I I I I I I I I I I I I I I I I I I I I I I I I I I I I I I I I I I I I I I I I I I I I I I I I I I I I I I I I I I I I I I I I I I I I I I I I I I I <t< td=""><td>374</td><td></td><td></td><td></td><td></td><td>2</td><td></td><td></td><td>D</td><td></td><td></td><td>1</td><td></td><td></td><td></td><td></td><td></td><td></td><td>-+</td><td>2</td><td></td></t<>	374					2			D			1							-+	2	
376 375 43.73536125 88.97344417 5.00 M P 2 1 B U 2 0 0 2 377 376 43.73473108 68.97345494 5.00 M P 2 2 A D 1 B U 2 0 0 2 2	375					2			U			1								2	
377 376 43.73473108 -88.97345494 5.00 M P 2 2 A D 1 B U 2 2 2 A D 2 2 A D 3 A D 2 2 2 A D 3 A D 3 A D 3 A D 3 A D 3 A D 3 A D 3 A D 3 A D 3 A D 3 A D 3 A D 3 A D 3 A D 3 A D 3 A D 3 A D 3 A D 3 A D 3 A D 3 A D 3 A D 3 A D 3 A D 3 A D 3 A D 3 A D 3 A D 3 A D 3 A D 3 A D 3 A D 3 A D 3 A D 3 A D 3 A D 3 A D 3 A D 3 A D 3 A D 3 A D 3 A D 3 A D 3 A D 3 A D 3 A D 3 A D 3 A D 3 A D 3 A D 3 A D 3 A D 3 A D 3 A D 3 A D 3 A D 3 A D 3 A D 3 A D 3 A D 3 A D 3 A D 3 A D 3 A D 3 A D 3 A D 3 A D 3 A D 3 A D 3 A D 3 A D 3 A D 3 A D 3 A D 3 A D 3 A D 3 A D 3 A D 3 A D 3 A D 3 A D 3 A D 3 A D 3 A D 3 A D 3 A D 3 A D 3 A D 3 A D 3 A D 3 A D 3 A D 3 A D 3 A D 3 A D 3 A D 3 A D 3 A D 3 A D 3 A D 3 A D 3 A D 3 A D 3 A D 3 A D 3 A D 3 A D 3 A D 3 A D 3 A D 3 A D 3 A D 3 A D 3 A D 3 A D 3 A D 3 A D 3 A D 3 A D 3 A D 3 A D 3 A D 3 A D 3 A D 3 A D 3 A D 3 A D 3 A D 3 A D 3 A D 3 A D 3 A D 3 A D 3 A D 3 A D 3 A D 3 A D 3 A D 3 A D 3 A D 3 A D 3 A D 3 A D 3 A D 3 A D 3 A D 3 A D 3 A D 3 A D 3 A D 3 A D 3 A D 3 A D 3 A D 3 A D 3 A D 3 A D 3 A D 3 A D 3 A D 3 A D 3 A D 3 A D 3 A D 3 A D 3 A D 3 A D 3 A D 3 A D 3 A D 3 A D 3 A D 3 A D 3 A D 3 A D 3 A D 3 A D 3 A D 3 A D 3 A D 3 A D 3 A D 3 A D 3 A D 3 A D 3 A D 3 A D 3 A D 3 A D 3 A D 3 A D 3 A D 3 A D 3 A D 3 A D 3 A D 3 A D 3 A D 3 A D 3 A D 3 A D 3 A D 3 A D 3 A D 3 A D 3 A D 3 A D 3 A D 3 A D 3 A D 3 A D 3 A D 3 A D 3 A D 3 A D 3 A D 3 A D 3 A D 3 A D 3 A D 3 A D 3 A D 3 A D 3 A D 3 A D 3 A D 3 A D 3 A D 3 A D 3 A D 3 A D 3 A D 3 A D 3 A D 3 A D 3 A D 3 A D 3 A D 3 A D 3 A D 3 A D 3 A D 3 A D 3 A D 3 A D 3 A D 3 A D 3 A D 3 A D 3 A D 3 A D 3 A D 3 A D 3 A D 3 A D 3 A D 3 A D 3 A D 3 A D 3 A D 3 A D 3 A D 3 A D 3 A D 3 A D 3 A D 3 A D 3 A D 3 A D 3 A D 3 A D 3 A D 3 A D 3 A D 3 A D 3 A D 3 A D 3 A D 3 A D 3 A D 3 A D 3 A D 3 A D 3 A D 3 A D 3 A D 3 A D 3 A D 3 A D 3 A D 3 A D 3 A D 3 A D 3 A D 3 A D 3 A D 3 A D 3 A D 3 A D 3 A D 3 A D 3 A D 3 A D 3 A D 3 A D 3 A D 3 A D 3 A D 3 A D 3 A D 3 A D 3 A D 3 A D 3 A D 3 A D 3 A D 3 A D 3 A D 3 A D 3 A D 3 A D 3 A D 3 A D 3 A D 3 A D 3 A D 3 A D						2				1 B	U		2						-+	2	
	377					2	2	A	D	1 B	U									2	
	378					2		N	S	1 B	U		2						-+	2	

APPENDIX C

BLUE-GREEN ALGAE IN WISCONSIN WATERS -FREQUENTLY ASKED QUESTIONS

Blue-Green Algae In Wisconsin Waters Frequently Asked Questions

GENERAL

What are blue-green algae?

Blue-green algae – also known as *Cyanobacteria* – are a form of algae many people call "pond scum." These algae often have a blue-green color which is how they got their name. Blue-green algae grow in lakes, ponds, and slowmoving streams when the water is warm and enriched with nutrients like phosphorus or nitrogen. Sometimes environmental conditions are just right and these algae grow very quickly and float to the surface where they form scum layers or floating mats. When this happens, you may be able to see an "algae bloom." In Wisconsin, algae blooms generally show up in June and may last until late September. It is not always the same species that blooms throughout the summer months. In fact, many lakes experience a bloom that lasts throughout the summer months, but it may actually be altogether different species growing in June than those that show up in August.

What purpose do blue-green algae serve in the environment?

Algae, including blue-green algae, are very important to the food chain. They are known as "primary producers" – a name that is given to living organisms that can convert sunlight and inorganic chemicals into usable energy for other living organisms. Most algae are microscopic and serve as the main supply of "high energy" food for larger organisms like zooplankton which in turn are eaten by small fish, larger fish, mammals, raptors, and even people.

What are algal toxins?

Algal toxins are naturally produced chemical compounds that are found at times inside the cells of certain species of blue-green algae. For most species, these chemicals are not produced all of the time and there is no easy way to tell when the algae are producing them and when they are not. These chemicals can be categorized as:

- Endotoxins chemicals that affect the skin and other mucous membranes causing allergy like reactions (rash, eye/nose/throat irritation, asthma, etc.). They may also cause stomach cramps, fever, headaches, etc.
- **Hepatotoxins** chemicals that damage the liver and other internal organs. They may cause gasteroenteritis, nausea, convulsions/seizures, vomiting, muscle weakness, vision problems, etc.
- **Neurotoxins** chemicals that affect the central nervous system by acting as neuromuscular blocking agents leading to seizures, paralysis and respiratory or cardiac arrest.

When blue-green algae are growing in the water, they sometimes produce these toxins and store them within the algal cell itself. If a cell is broken open, the toxins may be released. Sometimes this occurs when the cells die off naturally and they break open as they sink and decay in a lake or pond. Other times, the cells may be broken open when the water is treated with chemicals meant to kill aglae or when the cells are swallowed and they are mixed with the digestive acids in the stomachs of people or animals.

Does the presence of blue-green algae always mean the water is contaminated?

The short answer is "No" and "Yes." Many blue-green algae do not produce toxins and while algae blooms may be unsightly, it does not always mean the water is contaminated with toxic substances. Simply seeing a bloom will not tell you whether or not algal toxins may be found in the water. The only way to be sure if the toxins are present is to have water samples analyzed in a laboratory using sophisticated equipment. These tests currently cost about \$600 for each water sample.

On the other hand, these blooms often reach a nuisance state forming ugly, smelly scum layers that look like peasoup or a green milk-shake if they have a sufficient supply of nutrients like phosphorus and nitrogen. While both phosphorus and nitrogen are natural and important elements for all life forms, human activity has clearly allowed more than necessary to enter our streams and lakes.

Are blue-green algae and their blooms a new problem?

No. Fossil evidence suggests that blue-green algae have been around for millions of years and they are believed to be the precursor to true plants. Scientists have recorded blue-green blooms dating back to the 12th century and they have documented the toxic effects to livestock for more than 100 years. It is probable that blooms seem to be more prominent now than in the past as a result of increased volumes of nutrients having reached our waters due to many human activities, including certain agricultural practices, discharge of untreated sewage, and use of phosphorus-based fertilizers and detergents.

Many lakes and streams in Wisconsin contain <u>native</u> species of blue-green algae capable of producing toxins. The most common species are *Anabaena* sp., *Aphanizomenon* sp., and *Microcystis* sp. – otherwise commonly referred to as "Annie," "Fannie," and "Mike." State researchers are testing a limited number of Wisconsin lakes and ponds in the summer of 2004 to try to learn more about algal blooms and the possible presence of algal toxins. If test results indicate the presence of large populations of algae or the presence of algal toxins, local health authorities will be notified immediately and public advisories or beach closures may be issued.

What is Cylindro and how is it different?

Cylindrospermopsis raciborskii – also referred to as "Cylindro" – is a blue-green algae that is not native to Wisconsin. Recent reviews of archived samples by DNR scientists have shown that Cylindro has been present in some Wisconsin lakes dating back to the early 1980's. It is likely that migratory waterfowl brought this algae to Wisconsin and other Midwestern states. This could have occurred by landing in lakes where the algae were growing and then carrying some of the algae on their feet and plumage to other lakes in a northerly direction.

Cylindro is different from many other blue-green algae because it does not always have the characteristic bluegreen color and it is also believed to be less buoyant than other species of blue-green algae making it more difficult to see when it is blooming. Also, Cylindro may be capable of producing algal toxins more consistently than some of the native blue-green species. Current information on Cylindro indicates that it may be actively growing in some nutrient enriched Wisconsin waters from late July through the middle of September.

Why do blooms sometimes appear overnight?

Even if you can't see algae floating on the surface of the water, that doesn't mean that a bloom isn't present in the water - the bloom could be suspended at various depths in the water where you can't see it. The depth at which algae blooms float depends on a number of factors. The most important of these are light and food (phosphorus and nitrogen). Many species of blue-green algae have evolved to be able to control their buoyancy as the availability of these light and food change with the time of day and the local weather conditions. By being able to sink and rise at will, they are able to move to take advantage of the best light and nutrient levels. Light is a key factor that activates the mechanism for algae blooms to move. At night, when there is no light, cells are unable to adjust their buoyancy and often float to the surface, forming a surface scum. This scum literally appears overnight and lingers until the wind and waves scatter the cells throughout the water.

What can be done to reduce the frequency and intensity of blue-green

algae blooms? There are no quick and easy remedies for the control of blue-green algae once they appear in a lake or pond. Reducing the amount of nutrients that wash into our lakes and ponds may eventually reduce the intensity of algae blooms, but it will take a long time and a lot of community involvement to effectively change the nutrient concentrations in the water. Even if the nutrients washing into the water are reduced, there may still be large amounts of the nutrients in the sediment or muck at the bottom of many lakes and ponds that serve as food for the blue-green algae.

Regulatory agencies like the Wisconsin Department of Natural Resources and the Wisconsin Department of Agriculture, Trade, & Consumer Protection are working with communities around the state to reduce stormwater runoff and to encourage agricultural practices that reduce soil erosion while maintaining high crop yields. On a local basis, however, landowners and interested citizens can help minimize the problems associated with algal blooms by working together with all of the partners in their watershed to reduce the input of nutrients that reach our nearby lakes, streams, and ponds. There are many practices that can be promoted within your neighborhood or your community that will help, including:

• Use lawn fertilizers only where truly needed,

- Prevent yard debris (i.e., leaves, grass clippings, etc.) from washing into storm drains,
- Support local ordinances that require silt curtains for residential and commercial construction sites,
- Plant and maintain vegetative buffer strips along public and private land bordering lakes, streams, and ponds.
- Allow native plant species to grow along shorelines of lakes, streams, and ponds. Native plants are much more effective at filtering runoff than the typical grass species found on most residential lawns.

EFFECTS ON HUMANS & ANIMALS

Can blue-green algae make me sick? Similar to allergies related to exposure to ragweed and goldenrod, some people may develop allergic reactions if they come in contact with water containing some species of blue-green algae when toxins are being produced. Symptoms may include skin rash, hives, itchy eyes and throat, etc.

If blue-green algae are swallowed through the mouth or nose, it is possible for more severe illness to occur. Because of the uncertainty about when the algae are actually producing toxins and just how much is being produced, there is no way to say how much is too much. A physician should be consulted if someone ingests these algae and one or more of the following symptoms occur: stomach cramps, vomiting, diarrhea, fever, headache, severe muscle or joint pain. Emergency room attention is warranted if someone is showing signs of seizure or convulsions after swimming or drinking water where blue-green algae are present.

Are children more vulnerable than adults?

Yes. Children may be at greater risk than adults for two primary reasons. First, children love to play in the water and they may not truly understand the health risks as well as adults. As a result, they may drink the water because they are thirsty or swallow it accidentally while swimming. Second, children have less relative body weight and a smaller quantity of the toxin may be trigger an adverse response in their liver or central nervous system.

Can blue-green algae make my pet sick?

Animals are not necessarily more sensitive to algal toxins than humans. However, many animals like dogs and cattle enjoy being in the water and they do not seem to be concerned with the fact that there is an unsightly green scum layer floating on the water. They will drink the water and are likely to consume large quantities of the algae as well. If the algae are producing toxins at the time the animals ingest them, they can become very ill and even die.

Signs of algal toxin poisoning may range from general lethargy and loss of appetite to more severe symptoms like seizures, vomiting, and convulsions. Dogs are particularly susceptible to blue-green algal poisoning because scums can attach to their coats and be swallowed during selfcleaning. If you suspect that your animals are showing any of these symptoms you should seek veterinary advice.

Should I let my pets or my livestock drink or swim in water containing algal blooms?

No. Animals can and do commonly become extremely ill and even die after swallowing water containing blue-green algae. As public awareness has increased, so has the number of reports of veterinarians suggesting that algal toxins have played a role in the deaths of dogs where other causes are not obvious. It is probable that the number of dogs that die from this phenomenon is an under-reported statistic.

DRINKING WATER CONCERNS

Other than recreation on the water, how likely am I to drink water contaminated with blue-green algae and/or its toxins?

Not very likely if your water supply is provided by a municipal drinking water agency. For most Wisconsin residents and tourists, drinking water is provided by underground water sources that are not going to have bluegreen algae or its toxins present. Even though Lake Michigan and Lake Superior serve as the water supply for many residents of communities on or near those lakes, there is no reason to worry since the water is pumped from far offshore in deep water areas that are not affected by blue-green algae blooms. Rainbow Lake in Waupaca County and Lake Winnebago are the only two inland lakes that serve as the water supply for area communities (i.e., Appleton, Neenah, Menasha, & Oshkosh). While algal blooms may be seen on these lakes in summer months, the toxins that may be produced are removed by the routine water treatment process managed by the local utilities and they have not been found in the water after it has undergone routine treatment.

Keep in mind that water that is not treated may pose risks far beyond those associated with blue-green algae. All natural surface waters contain bacteria, algae, viruses, and other pathogens that if consumed may post health risks to humans, pets, and other domestic animals. No one should ingest raw lake or pond water at any time.

How do water treatment plants deal with blue-green algae?

As previously noted, Wisconsin has a limited number of communities that must be concerned about algal toxins in the water supply. Studies conducted by scientists from the the University of Wisconsin in the late 1990's did not detect any significant concentrations of algal toxins in the finished drinking water of several communities using Lake Winnebago as their water supply.

While most municipal water treatment plants with surface water supplies do not regularly monitor for algal toxins, they do use treatment techniques that would remove the toxins if they were present. Conventional water treatment facilities can remove the cells of algae and other growing organisms by adding chemicals that bind them together. As the cells clump together, they become heavier and fall to the bottom of settling basins. Additional removal is obtained by filtration and where necessary, algal toxins or other chemicals of concern are further reduced by using activated charcoal.

Can I treat my water at home to remove blue-green algae and their toxins?

There are a number of home water treatment options available to provide filtered water. Some of these systems include an activated charcoal step that will help remove certain chemicals like algal toxins if maintained and operated properly. However, variability in the design of the products on the market and the operation and maintenance by the homeowner prevent state health officials from declaring these products fail-safe.

Can I cook using water with blue-green algae in it?

No! Boiling water does not remove toxins from the water. Since it is impossible to detect the presence of toxins in the water by taste, odor or appearance, you are better off assuming that they may be present.

What about using water with blue-green algae for washing?

If blue-green algae are visible, try to find a better source of water for washing food (i.e., fruits & vegetables, etc.), dishes, and clothes. Bathing or showering in water with blue-green algae should also be avoided, as skin contact with the algae may lead to skin irritation and rashes.

RECREATIONAL WATER CONCERNS Can water containing blue-green algae

Can water containing blue-green alga blooms be used for recreational activities?

Because local health officials cannot easily determine when algal toxins are being produced, anyone considering recreation on or in the water should use common sense. Simply put, if a scum-layer or floating mat is present, the chance for health effects is greater if you or your children participate in water-related activities like swimming, wading, water or jet-skiing, or wind surfing, especially if you ingest a large quantity of water containing the algae. It is advisable to try to find areas where the blooms are not present.

Is it safe to let your pets & kids swim in ponds? (e.g., farm ponds, stormwater detention ponds, golf course ponds?)

By design, many farm ponds, golf course ponds, and stormwater detention ponds are constructed to trap nutrients, eroded soil, and other debris. By doing this, they prevent those materials from reaching nearby lakes, ponds, and streams. Because more nutrients may be available and because these types of ponds are generally shallower and warmer, it is possible for them to have more frequent algae blooms bringing about the possibility of more frequent algal toxins. Without having specific information, the common sense approach is also recommended for these types of waters. If a scum-layer or floating mat is present, it is advisable to try to find areas to recreate where the blooms are not present.

Is there a risk to SCUBA divers who swim in blue-green algae blooms?

It may not always be possible to avoid swimming in algae blooms. Rescue SCUBA divers may be required to swim in areas where a bloom is present. In those cases, divers should try to minimize the ingestion of water during the course of the dive. At a minimum, individuals should shower or rinse off thoroughly after exiting the water. All gear should also be rinsed thoroughly. Any diver who shows any signs of illness afterward should seek medical attention.

Do blue-green algae pose a risk to competitive swimmers such as triathletes?

When organizers establish the schedule and pick a course for a triathlon, they have no way of knowing whether or not an algae bloom will be present in the swim area, nor do they have any way of knowing whether or not algal toxins may be present. To the degree possible, race organizers are encouraged to establish a course that minimizes the exposure of participants to algae blooms. Race organizers may also want to consider having a rinse station established near the swimming finish area. Where this is not possible, all participants are encouraged to minimize the ingestion of water during the course of the event. At a minimum, individuals should shower or rinse off thoroughly after exiting the water. As is the case in any organized race, participants should seek medical attention if they show any signs of illness during or after the event.

FISH CONSUMPTION

Can I eat fish from water with blue-green algae?

Certain algal toxins have been shown to accumulate in the tissues of fish and shellfish, particularly in the viscera (liver, kidney, etc.). Whether or not the accumulation levels are sufficient to pose a risk to humans is uncertain although it would depend in part on the levels of consumption and the severity of the algal blooms where the fish or shellfish were caught or collected.

The Wisconsin Department of Natural Resources has not received any information that people eating fish have become ill due to algal toxins. The World Health Organization has advised that people choosing to eat fish from waters where blue-green algae blooms exist should eat them in moderation and avoid eating the guts of the fish where accumulation of toxins may be greatest.

Prepared by: Wisconsin Department of Natural Resources June 2004

IMPORTANT FACTS ABOUT HYGIENE & CONTACT INFORMATION

Important Note: All natural surface waters contain bacteria, algae, viruses, and other pathogens that if consumed may pose health risks to humans, pets, and other domestic animals (cattle, swine, etc...). No one should ingest raw lake or pond water at any time.

General Recreational Use Guidance:

- Common sense should be the guide to choosing whether or not to recreate on or in the water of any lake or pond that contains blue-green algae.
- No one should swim or dive where algae are visible (e.g., pea soup, floating matts, scum layers, etc.) or the water is discolored.
- Humans who enter the water where blue-green algae are present should not drink the water and should take precautions to prevent inhalation of water into the sinuses.
- Parents of children should keep them out of the water whenever algae are visible or the water is discolored, as it is possible that children are more susceptible to algal toxins than most adults.
- Pet owners should avoid allowing their pet to swim or drink the water whenever algae are visible or the water is discolored. Pet owners should also keep animals from eating algae that may have washed up along the shoreline.

If you experience illness that may be due to exposure or ingestion of blue-green algae, contact your doctor or the Poison Information Hotline at 1-800-222-1222.

If your pet shows symptoms such as seizures, vomiting, or diarrhea after contact with the water, contact your local veterinarian.

For more information about contacting your local health department, check the Wisconsin Department of Health & Family Services website:

http://www.dhfs.state.wi.us/dph ops/LocalHealth/

OTHER WEBSITES OF INTEREST:

www.pca.state.mn.us/water/lake-faq.html#blue-greenscum

www.pca.state.mn.us/water/clmp-toxicalgae.html

www.in.gov/dnr/fishwild/fish/cylind.htm

dnr.metrokc.gov/wlr/waterres/lakes/bloom.htm

www.btny.purdue.edu/Pubs/APM/blue-green_factsheet.pdf

APPENDIX D

SUMMARY OF AQUATIC PLANT MANAGEMENT ALTERNATIVES

Aquatic Plant Management

Aquatic plants are a critical component in an aquatic ecosystem. Any management of an ecosystem can have negative or even detrimental effects on the whole ecosystem. Therefore, the practice of managing aquatic plants should not be taken lightly. The concept of Aquatic Plant Management (APM) is highly variable since different aquatic resource users want different things. Ideal management to one individual may mean providing prime fish habitat, for another it may be to remove surface vegetation for boating. The practice of APM is also highly variable. There are numerous APM strategies designed to achieve different plant management goals. Some are effective on a small scale, but ineffective in larger situations. Others can only be used for specific plants or during certain times of the growing season. Of course, the types of plants that are to be managed will also help determine which APM alternatives are feasible. The following paragraphs discuss the APM methods used today. The discussion is largely adopted from Managing Lakes and Rivers, North American Lake Management Society, 2001, supplemented with other applicable current resources and references. The methods summarized here are largely for management of rooted aquatic plants, not algae. While some methods may also have effects on nuisance algae blooms, the focus is submergent rooted aquatic macrophytes. This information is provided to allow the user to gain a basic understanding of the APM method, it is not designed to an all-inclusive APM decisionmaking matrix. APM alternatives can be divided into the following categories: Physical Controls, Chemical Controls, and Biological Controls.

PHYSICAL CONTROLS

Physical APM controls include various methods to prevent growth or remove part or all of the aquatic plant. Both manual and mechanical techniques are employed. Physical APM methods include:

- ✓ Hand pulling
- ✓ Hand cutting
- ✓ Bottom barriers
- ✓ Light limitation (dyes, covers)
- ✓ Mechanical harvesting
- ✓ Hydroraking/rototilling
- ✓ Suction dredging
- ✓ Dredging
- ✓ Drawdown

Each of these methods are described below. The costs, benefits, and drawbacks of each APM strategy are provided.

Hand Pulling: This method involves digging out the entire unwanted plant including stems and roots with a hand tool such as a spade. This method is highly selective and suitable for shallow areas for removing invasive species that have not become well established. This technique is obviously not for use on large dense beds of nuisance aquatic plants. It is best used in areas less than 3 feet, but can be used in deeper areas with divers using scuba and snorkeling equipment. It can also be used in combination with the suction dredge method. In Wisconsin, hand pulling may be completed outside a designated sensitive area without a permit but is limited to 30 feet of shoreline frontage. Removal of exotic species is not limited to 30 feet.

<u>Advantages:</u> This technique results in immediate clearing of the water column of nuisance plants. When a selective technique is desired in a shallow, small area, hand pulling is a good choice. It is also useful in sensitive areas where disruption must be minimized.

- <u>Disadvantages:</u> This method is labor intensive. Disturbing the substrate may affect fish habitat, increase turbidity, and may promote phosphorus re-suspension and subsequent algae blooms.
- <u>Costs:</u> The costs are highly variable. There is practically no cost using volunteers or lakeshore landowners to remove unwanted plants, however using divers to remove plants can get relatively expensive. Hand pulling labor can range from \$400 to \$500 per acre.

Hand Cutting: This is another manual method where the plants are cut below the water surface. Generally the roots are not removed. Tools such as rakes, scythes or other specialized tools are pulled through the plant beds by boat or several people. This method is not as selective as hand pulling. This method is well suited for small areas near docks and piers. Plant material must be removed from the water. In Wisconsin, hand cutting may be completed outside a designated sensitive area without a permit but is limited to 30 feet of shoreline frontage. Removal of exotic species is not limited to 30 feet.

Advantages:This technique results in immediate clearing of the water column of
nuisance plants. Costs are minimal.Disadvantages:This is also a fairly time consuming and labor intensive option. Since the
technique does not remove the entire plant (leaves root system and part
of plant), it may not result in long-term reductions in growth.Costs:The costs range from minimal for volunteers using hand equipment up to
over \$1,000 for a hand-held mechanized cutting implement. Hand
pulling labor can range from \$200 to \$400 per acre.

Bottom Barriers: A barrier material is applied over the lake bottom to prevent rooted aquatics from growing. Natural barriers such as clay, silt, and gravel can be used although eventually plants may root in these areas again. Artificial materials can also be used for bottom barriers and anchored to the substrate. Barrier materials include burlap, nylon, rubber, polyethylene, polypropylene, and fiberglass. Barriers include both solid and porous forms. A permit is required to place any fill or barrier structure on the substrate of a waterbody. This method is well suited for areas near docks, piers, and beaches. Periodic maintenance may be required to remove accumulated silt or rooting fragments from the barrier.

- <u>Advantages:</u> This technique does not result in production of plant fragments. Properly installed, it can provide immediate and multiple year relief.
- <u>Disadvantages:</u> This is a non-selective option, all plants beneath the barrier will be affected. Some materials are costly and installation is labor intensive. Other disadvantages include limited material durability, gas accumulation beneath the cover, or possible re-growth of plants from above or below the cover. Fish and invertebrate habitat is disrupted with this technique. Anchored barriers can be difficult to remove.

Light Limitation: Limiting the available light in the water column can prevent photosynthesis and plant growth. Dark colored dyes and surface covers have been used to accomplish light limitation. Dyes are effective in shallow water bodies where their concentration can be kept at a desired concentration and loss through dilution is less. This method is well suited for small, shallow water bodies with no outlets such as private ponds.

Surface covers can be a useful tool in small areas such as docks and beaches. While they can interfere with aquatic recreation, they can be timed to produce results and not affect summer recreation uses.

- Advantages:Dyes are non-toxic to humans and aquatic organisms. No special
equipment is required for application. Light limitation with dyes or
covers method may be selective to shade tolerant species. In addition to
submerged macrophyte control, it can also control the algae growth.Disadvantages:The application of water column dyes is limited to shallow water bodies
- Disadvantages: The application of water column dyes is limited to shallow water bodies with no outlets. Repeated dye treatments may be necessary. The dyes may not control peripheral or shallow-water rooted plants. This technique must be initiated before aquatic plants start to grow. Covers inhibit gas exchange with the atmosphere.
- <u>Costs:</u> Costs for a commercial dye and application range from \$100 to \$500 per acre.

Mechanical Harvesting: Mechanical harvesters are essentially cutters mounted on barges that cut aquatic plants at a desired depth. Maximum cutting depths range from 5 to 8 feet with a cutting width of 6.5 to 12 feet. Cut plant materials require collection and removal from the water. Conventional harvesters combine cutting, collecting, storing, and transporting cut vegetation into one piece of equipment. Transport barges and shoreline conveyors are also available to remove the cut vegetation. The cut plants must be removed from the water body. The equipment needs are dictated by severity of the aquatic plant problem. Contract harvesting services are available in lieu of purchasing used or new equipment. Trained staff will be necessary to operate a mechanical harvester. To achieve maximum removal of plant material, harvesting is usually completed during the summer months while submergent vegetation is growing to the surface. The duration of control is variable and re-growth of aquatic plants is common. Factors such as timing of harvest, water depth, depth of cut, and timing can influence the effectiveness of a harvesting operation. Harvesting is suited for large open areas with dense stands of exotic or nuisance plant species. Permits are now required in Wisconsin to use a mechanical harvester.

Advantages: Harvesting provides immediate visible results. Harvesting allows plant removal on a larger scale than other options. Harvesting provides flexible area control. In other words, the harvester can be moved to where it is needed and used to target problem areas. This technique has the added benefit of removing the plant material from the water body and therefore also eliminates a possible source of nutrients often released during fall decay of aquatic plants. While removal of nutrients through plant harvesting has not been quantified, it can be important in aquatic ecosystem with low nutrient inputs.

- <u>Disadvantages:</u> Drawbacks of harvesting include: limited depth of operation, not selective within the application area, and expensive equipment costs. Harvesting also creates plant fragments, which can be a concern since certain plants have the ability to reproduce whole plants from a plant fragment (e.g. Eurasian watermilfoil). Plant fragments may re-root and spread a problem plant to other areas. Harvesting can have negative effects on non-target plants, young of year fish, and invertebrates. The harvesting will require trained operators and maintenance of equipment. Also, a disposal site or landspreading program will be needed for harvested plants.
- <u>Costs</u>: Costs for a harvesting operation are highly variable dependant on program scale. New harvesters range from \$40,000 for small machines to over \$100,000 for large, deluxe models. Costs vary considerably, depending on the model, size, and options chosen. Specially designed units are available, but may cost more. The equipment can last 10 to 15 years. A grant for ½ the equipment cost can be obtained from the Wisconsin Waterways Commission and a loan can be obtained for the remaining capital investment. Operation costs include insurance, fuel, spare parts, and payroll. Historical harvesting values have been reported at \$200 up to \$1,500 per acre. A survey of recent Wisconsin harvesting operations reported costs to be between \$100/acre and \$200/acre.

A used harvester can be purchased for \$10,000 to \$20,000. Maintenance costs are typically higher.

Contract harvesting costs approximately \$125/per hour plus mobilization to the water body. Contractors can typically harvest $\frac{1}{4}$ to $\frac{1}{2}$ acre per hour for an estimated cost of \$250 to \$500/per acre.

<u>Hydroraking/rototilling:</u> Hydroraking is the use of a boat or barge mounted machine with a rake that is lowered to the bottom and dragged. The tines of the rake rip out roots of aquatic plants. Rototilling, or rotovation, also rips out root masses but uses a mechanical rotating head with tines instead of a rake. Harvesting may need to be completed in conjunction with these methods to gather floating plant fragments. This application would best be used where nuisance populations are well established and prevention of stem fragments is not critical. A permit would be required for this type of aquatic plant management and would only be issued in limited cases of extreme infestations of nuisance vegetation. In Wisconsin, this method is not permitted at all by the WDNR.

- <u>Advantages:</u> These methods have the potential for significant reductions in aquatic plant growth. These methods can remove the plant stems and roots, resulting in thorough plant disruption. Hydroraking/rototilling can be completed in "off season" months avoiding interference with summer recreation activities.
- Disadvantages: Hydroraking/rototilling are not selective and may destroy substrate habitat important to fish and invertebrates. Suspension of sediments will increase turbidity and can possibly cause algae blooms. These methods can cause floating plant and root fragments, which may re-root and spread the problem. Hydroraking/rototilling are expensive and not likely to be permitted by regulatory agencies.

Costs:Bottom tillage costs vary according to equipment, treatment scale, and
plant density. For soft vegetation costs can range from \$2,000 to \$4,000
per acre. For dense, rooted masses, costs can be up to \$10,000 per acre.
Contract bottom tillage reportedly ranges from \$1,200 to \$1,700 per acre
(Washington Department of Ecology, 1994).

Suction Dredging: Suction dredging uses a small boat or barge with portable dredges and suction heads. Scuba divers operate the suction dredge and can target removal of whole plants, seeds, and roots. This method may be applied in conjunction with hand cutting where divers dislodge the plants. The plant/sediment slurry is hydraulically pumped to the barge through hoses carried by the diver. Its effectiveness is dependent on sediment composition, density of aquatic plants, and underwater visibility. Suction dredging may be best suited for localized infestations of low plant density where fragmentation must be controlled. A permit will be required for this activity.

- <u>Advantages:</u> Diver suction dredging is species –selective. Disruption of sediments can be minimized. These methods can remove the plant stems and roots, resulting in thorough plant disruption and potential longer term control. Fragmentation of plants is minimized. This activity can be completed near and around obstacles such as piers or marinas where a harvester could not operate.
- <u>Disadvantages:</u> Diver suction dredging is labor intensive and costly. Upland disposal of dredged slurry can require additional equipment and costs. Increased turbidity in the area of treatment can be a problem. Release of nutrients and other pollutants can also be a problem.
- <u>Costs:</u> Suction dredging costs can be variable depending on equipment and transport requirements for slurry. Costs range from \$5,000 per acre to \$10,000 per acre.

Dredging

Sediment removal through dredging can work as a plant control technique by limiting light through increased water depth or removing soft sediments that are a preferred habitat to nuisance rooted plants. Soft sediment removal is accomplished with drag lines, bucket dredges, long reach backhoes, or other specialized dredging equipment. Dredging has had mixed results in controlling aquatic plant, however it can be highly effective in appropriate situations. Dredging is most often applied in a major restructuring of a severely degraded system. Generally, dredging is an activity associated with other restoration efforts. Comprehensive pre-planning will be necessary for these techniques and a dredging permit would be required.

<u>Advantages:</u> Dredging can remove nutrient reserves which result in nuisance rooted aquatic plant growth. Dredging, when completed, can also actually improve substrate and habitat for more desirable species of aquatic plants, fish, and invertebrates. It allows the complete renovation of an aquatic ecosytem. This method has the potential for significant reductions in aquatic plant growth. These methods can be completed in "off season" months avoiding interference with summer recreation activities.

- <u>Disadvantages:</u> Dredging can temporarily destroy important fish and invertebrate habitat. Suspension of sediments usually increases turbidity significantly and can possibly releases nutrients causing algae blooms. Dredging is extremely expensive and requires significant planning. Dredged materials may contain toxic materials (metals, PCBs). Dredged material transportation and disposal of toxic materials are additional management considerations and are potentially expensive. It could be difficult and costly to secure regulatory permits and approvals.
- <u>Costs:</u> Dredging costs depend upon the scale of the project and many other factors. It is generally an extremely expensive option.

Drawdown: Water level drawdown exposes the plants and root systems to prolonged freezing and drying to kill the plants. It can be completed any time of the year, however is generally more effective in winter, exposing the lake bed to freezing temperatures. If there is a water level control structure capable of drawdown, it can be an in-expensive way to control some aquatic plants. Aquatic plants vary in their susceptibility to drawdown, therefore, accurate identification of problem species is important. Drawdown is often used for other purposes of improving waterfowl habitat or fishery management, but sometimes has the added benefit of nuisance rooted aquatic plant control. This method can be used in conjunction with a dredging project to excavate nutrient-rich sediments. This method is best suited for use on reservoirs or shallow man-made lakes. A drawdown would require regulatory permits and approvals.

- <u>Advantages:</u> A drawdown can result in compaction of certain types of sediments and can be used to facilitate other lake management activities such as dam repair, bottom barrier, or dredging projects. Drawdown can significantly impact populations of aquatic plants that propagate vegetatively. It is inexpensive.
- Disadvantages: This method is limited to situations with a water level control structure. Pumps can be used to de-water further if ground water seepage is not significant. This technique may also result in the removal of beneficial plant species. Drawdowns can decrease bottom dwelling invertebrates and overwintering reptiles and amphibians. Drawdowns can affect adjacent wetlands, alter downstream flows, and potentially impair well production. Drawdowns and any water level manipulation are often highly controversial since shoreline landowners access and public recreation are limited during the drawdown. Fish populations are vulnerable during a drawdown due to over-harvesting by fisherman in decreased water volumes.
- <u>Costs:</u> If a suitable outlet structure is available then costs should be minimal. If dewatering pumps would be required or additional management projects such as dredging are completed, additional costs would be incurred. Other costs would include recreational losses and perhaps loss in tourism revenue.

CHEMICAL CONTROLS

Using chemical herbicides to kill nuisance aquatic plants is the oldest APM method. However, past pesticides uses being linked to environmental or human health problems have led to public wariness of chemicals in the environment. Current pesticide registration procedures are more stringent than in the past. While no chemical pesticide can be considered 100 percent safe, federal pesticide regulations are based on the premise that if a chemical is used according to its label instructions it will not cause adverse environmental or human health effects.

Chemical herbicides for aquatic plants can be divided into two categories, systemic and contact herbicides. Systemic herbicides are absorbed by the plant, translocated throughout the plant, and are capable of killing the entire plant, including the roots and shoots. Contact herbicides kill the plant surface in which in comes in contact, leaving roots capable of re-growth. Aquatic herbicides exist under various trade names, causing some confusion. Aquatic herbicides include the following:

- ✓ Endothall Based Herbicide
- ✓ Diquat Based Herbicide
- ✓ Fluridone Based Herbicide
- ✓ 2-4-D Based Herbicide
- ✓ Glyphosate Based Herbicide
- ✓ Triclopyr Based Herbicide
- ✓ Phosphorus Precipitation

Each of these methods are described below. The costs, benefits, and drawbacks of each chemical APM alternative are provided.

Endothall Based Herbicide: Endothall is a contact herbicide, attacking a wide range of plants at the point of contact. The chemical is not readily transferred to other plant tissue, therefore regrowth can be expected and repeated treatments may be needed. It is sold in liquid and granular forms under the trade names of Aquathol K, Aquathol, or Hydrothol. Hydrothol is also an algaecide. Most endothall products break down easily and do not remain in the aquatic environment. Endothall products can result in plant reductions for a few weeks to several months. Multi-season effectiveness is not typical. A permit is required for use of this herbicide.

- Advantages: Endothall products work quickly and exhibit moderate to highly effective control of floating and submersed species. This herbicide has limited toxicity to fish at recommended doses.
- <u>Disadvantages:</u> The entire plant is not killed when using endothall. Endothall is nonselective in the treatment area. High concentrations can kill fish easily. Water use restrictions (time delays) are necessary for recreation, irrigation, and fish consumption after application.
- <u>Costs:</u> Costs vary with treatment area and dosage. Average costs for chemical application range between \$400 and \$700 per acre.

Diquat Based Herbicide: Diquat is a fast-acting contact herbicide effective on a broad spectrum of aquatic plants. It is sold under the trade name of Reward. Diluted forms of this product are also sold as private label products. Since Diquat binds to sediments readily, its effectiveness is reduced by turbid water. Multi-season effectiveness is not typical. A permit is required for use of this herbicide.

<u>Advantages:</u> Diquat works quickly and exhibit moderate to highly effective control of floating and submersed species. This herbicide has limited toxicity to fish at recommended doses.

- <u>Disadvantages:</u> The entire plant is not killed when using diquat. Diquat is non-selective in the treatment area. Diquat can be inactivated by suspended sediments. Diquat is sometimes toxic to zooplankton at the recommended dose. Limited water used restrictions (water supply, agriculture, and contact recreation) are required after application.
- <u>Costs:</u> Costs vary with treatment area and dosage. A general cost estimate for treatment is between \$200 and \$500 per acre.

Fluoridone Based Herbicide: Fluoridone is a slow-acting systemic herbicide, which is effectively absorbed and translocated by both plant roots and stems. Sonar is the trade name and it is sold in liquid or granular form. Fluoridone requires a longer contact time and demonstrates delayed toxicity to target plants. Eurasian watermilfoil is more sensitive to fluoridone than other aquatic plants. This allows a semi-selective approach when low enough doses are used. Since the roots are also killed, multi-season effectiveness can be achieved. It is best applied during the early growth phase of the plants. A permit is required for use of this herbicide.

- Advantages: Fluoridine is capable of killing roots, therefore producing a longer lasting effect than other herbicides. A variety of emergent and submersed aquatics are susceptible to this herbicide. Fluoridine can be used selectively, based on concentration. A gradual killing of target plants limits severe oxygen depletion from dead plant material. It has demonstrated low toxicity to aquatic fauna such as fish and invertebrates. 3 to 5 year control has been demonstrated. Extensive testing have shown that, when used according to label instructions, it does not pose negative health affects.
- <u>Disadvantages:</u> Fluoridine is a very slow-acting herbicide sometimes taking up to several months for visible effects. It requires a long contact time. Fluoridine is extremely soluble and mixable, therefore, not effective in flowing water situations or for treating a select area in a large open lake. Impacts on non-target plants are possible at higher doses. Time delays are necessary on use of the water (water supply, irrigation, and contact recreation) after application.
- <u>Costs</u>: Costs vary with treatment area and dosage. Treatment costs range from \$500 to \$2,000 per acre.

2.4-D Based Herbicide: 2,4-D-based herbicides are sold in liquid or granular forms under various trade names. It is a systemic herbicide that affects broad leaf plants. It has been demonstrated effective against Eurasian watermilfoil, but it may not work on many aquatic plants. Since the roots are also killed, multi-season effectiveness may be achieved. It is best applied during the early growth phase of the plants. Visible results are evident within 10 to 14 days. A permit is required for use of this herbicide.

- Advantages: 2,4-D is capable of killing roots, therefore producing a longer lasting effect than some other herbicides. It is fairly fast and somewhat selective, based on application timing and concentration. 2,4-D containing products are moderately to highly effective on a few emergent, floating, or submersed plants.
- Disadvantages: 2,4-D can have variable toxicity effects to aquatic fauna, depending on formulation and water chemistry. 2,4-D lasts only a short time in water, but can be detected in sediments for months after application. Time delays are necessary on use of the water (agriculture and contact recreation) after application. The label does not permit use of this product in water used for drinking, irrigation, or livestock watering.
 - <u>Costs:</u> Costs vary with treatment area and dosage. Treatment costs range from \$300 to \$800 per acre.

Glyophosate Based Herbicide: Glyophosate has been categorized as both a contact and a systemic herbicide. It is applied as a liquid spray and is sold under the trade name Rodeo or Pondmaster. It is a non-selective, broad based herbicide effective against emergent or floating leaved plants, but not submergents. It's effectiveness can be reduced by rain. A permit is required for use of this herbicide.

- Advantages: Glyophoshate is moderately to highly effective against emergent and floating-leaf plants resulting in rapid plant destruction. Since it is applied by spraying plants above the surface, the applicator can apply it selectively to target plants. Glyophosate dissipates quickly from natural waters, has a low toxicity to aquatic fauna, and carries no restrictions or time delays for swimming, fishing, or irrigation.
- <u>Disadvantages:</u> Glyophoshate is non-selective in the treatment area. Wind can dissipate the product during the application reducing it's effectiveness and cause damage to non-target organisms. Therefore, spray application should only be completed when wind drift is not a problem. This compound is highly corrosive, therefore storage precautions are necessary.
 - <u>Costs:</u> Costs average \$500 to \$1,000 per acre depending on the scale of treatment.

Triclopyr Based Herbicide: Triclopyr is a systemic herbicide. It is registered for experimental aquatic use in selected areas only. It is applied as a liquid spray or injected into the subsurface as a liquid. Triclopyr has shown to be an effective control to many floating and submersed plants. It has been demonstrated to be highly effective against Eurasian watermilfoil, having little effect on valued native plants such as pondweeds. Triclopyr is most effective when applied during the active growth period of younger plants.

<u>Advantages:</u> This herbicide is fast acting. Triclopyr can be used selectively since it appears more effective against dicot plant species, including several difficult nuisance plants. Testing has demonstrated low toxicity to aquatic fauna.

<u>Disadvantages:</u> At higher doses, there are possible impacts to non-target species. There is a time delay of 30 days for fish consumption from treated areas. This herbicide is experimental for aquatic use and restrictions on use of the treated water are not yet certain.

BIOLOGICAL CONTROLS

There has been recent interest in using biological technologies to control aquatic plants. This concept stems from a desire to use a "natural" control and reduce expenses related to equipment and/or chemicals. While use of biological controls is in its infancy, potentially useful technologies have been identified and show promise for integration with physical and chemical APM strategies. Several biological controls that are in use or are under experimentation include the following:

- ✓ Herbivorous Fish
- ✓ Herbivorous Insects
- ✓ Plant Pathogens
- ✓ Native Plants

Each of these methods are described below. The costs, benefits, and drawbacks of each biologic APM method are provided.

Herbivorous Fish: A herbivorous fish such as the non-native grass carp can consume large quantities of aquatic plants. These fish have high growth rates and a wide range of plant food preferences. Stocking rates and effectiveness will depend on many factors including climate, water temperature, type and extent of aquatic plants, and other site-specific issues. Sterile (triploid) fish have been developed resulting in no reproduction of the grass carp and population control. This technology has demonstrated mixed results and is most appropriately used for lakewide, low intensity control of submersed plants. Some states do not allow stocking of herbivorous fish. In Wisconsin, stocking of grass carp is prohibited.

- <u>Advantages:</u> This technology can provide multiple years of aquatic plant control from a single stocking. Compared to other long-term aquatic plant control techniques such as bottom tillage or bottom barriers, costs may be relatively low.
- <u>Disadvantages:</u> Sterile grass carp exhibit distinct food preferences, limiting their applicability. Grass carp may feed selectively on the preferred plants, while less preferred plants, including milfoil, may increase. The effects of using grass carp may not be immediate. Overstocking may result in an impact on non-target plants or eradication of beneficial plants, altering lake habitat. Using grass carp may result in algae blooms and increased turbidity. If precautions are not taken (i.e. inlet and outlet control structures to prevent fish migration) the fish may migrate and have adverse effects on non-target vegetation.
- <u>Costs:</u> Costs can range from \$50/acre to over \$2,000/acre, at stocking rates of 5 fish/acre to 200 fish/acre.

Herbivorous Insects: Non-native and native insect species have been used to control rooted plants. Using herbivorous insects is intended to selectively control target species. These aquatic larvae of moths, beetles, and thrips use specific host aquatic plants. Several non-native species have been imported under USDA approval and used in integrated pest management programs, a combination of biological, chemical, and mechanical controls.

These non-native insects are being used in southern states to control nuisance plant species and appear climate-limited, their northern range being Georgia and North Carolina. While successes have been demonstrated, non-native species have not established themselves for solving biological problems, sometimes creating as many problems as they solve. Therefore, government agencies prefer alternative controls.

Native insects such as the larvae of midgeflies, caddisflies, beetles, and moths may be successful APM controls in northern states. Recently however, the native aquatic weevil *Euhrychiopsis lecontei* has received the most attention. This weevil has been associated with native northern water milfoil. The weevil can switch plant hosts and feed on Eurasian watermilfoil, destroying it's growth points. While the milfoil weevil is gaining popularity, it is still experimental.

- <u>Advantages:</u> Herbivorous insects are expected to have no negative effects on nontarget species. The insects have shown promise for long term control when used as part of integrated aquatic plant management programs. The milfoil weevils do not use non-milfoil plants as hosts.
- Disadvantages: Natural predator prey cycles indicate that incomplete control is likely. An oscillating cycle of control and re-growth is more likely. Fish predation may complicate controls. Large numbers of milfoil weevils may be required for a dense stand and can be expensive. The weevil leaves the water during the winter, may not return to the water in the spring, and are subject to bird predation in their terrestrial habitat. Application is manual and extremely time consuming. Introducing any species, especially non-native ones, into an aquatic ecosystem may have undesirable effects. Therefore, it is extremely important to understand the life cycles of the insects and the host plants.
- <u>Costs:</u> Reported costs of herbivorous insects rang from \$300/acre to \$3,000/acre.

Specifically, the native milfoil weevils cost approximately \$1.00 per weevil. It is generally considered appropriate to use 5 to 7 weevils per stem. Dense stands of milfoil may contain 1 to 2 million stems per acre. Therefore, costs of this new technology are currently prohibitive.

<u>Plant Pathogens</u>: Using a plant pathogen to control nuisance aquatic plants has been studied for many years, however still remains largely experimental. Fungi are the most common pathogens, while bacteria and viruses have also been used. There is potential for highly specific plant applications.

<u>Advantages:</u> Plant pathogens may be highly species specific. They may provide substantial control of a nuisance species.

- <u>Disadvantages:</u> Pathogens are experimental. The effectiveness and longevity of control is not well understood. Possible side effects are also unknown.
- <u>Costs:</u> These techniques are experimental therefore a supply of specific products and costs are not established.

Native Plants: This method involves removing the nuisance plant species through chemical or physical means and re-introducing seeds, cuttings, or whole plants of desirable species. Success has been variable. When using seeds, they need to be planted early enough to encourage the full growth and subsequent seed production of those plants. Transplanting mature plants may be a better way to establish seed producing populations of desirable aquatics. Recognizing that a healthy, native, desirable plant community may be resistant to infestations of nuisance species, planting native plants should be encouraged as an APM alternative. Non-native plants can not be translocated.

- <u>Advantages:</u> This alternative can restore native plant communities. It can be used to supplement other methods and potentially prevent future needs for costly repeat APM treatments.
- Disadvantages: While this appears to be a desirable practice, it is experimental at this time and there are not many well documented successes. Nuisance species may eventually again invade the areas of native plantings. Careful planning is required to ensure that the introduced species do not themselves become nuisances. Hand planting aquatic plants is labor intensive.
- <u>Costs:</u> Costs can be highly variable depending on the selected native species, numbers of plants ordered, and the nearest dealer location.

AQUATIC PLANT PREVENTION

The phrase "an ounce of prevention is worth a pound of cure" certainly holds true for APM. Prevention is the best way to avoid nuisance aquatic plant growth. Prevention of the spread of invasive aquatic plants must also be achieved. Inspecting boats, trailers, and live wells for live aquatic plant material is the best way to prevent nuisance aquatic plants from entering a new aquatic ecosystem. Protecting the desirable native plant communities is also often important to maintain a healthy aquatic ecosystem and preventing the spread of nuisance aquatics once they are present.

Prolific growth of nuisance aquatic plants can be prevented by limiting nutrient (i.e. phosphorus) inputs to the water body. Aeration or phosphorus precipitation can achieve controls of in-lake cycling of phosphorus, however if there are additional outside sources of nutrients, these methods will be largely ineffective in controlling algae blooms or intense aquatic macrophyte infestations. Watershed management activities to control nutrient laden storm water runoff are critical to controlling excessive nutrient loading to the water bodies. Nutrient loading can be prevented/minimized by the following:

- ✓ Shoreline Buffers
- ✓ Using non-phosphorus fertilizers on lawns
- ✓ Settling basins for storm water effluents

APPENDIX E

NR 107 WI ADM. CODE AND NR 109 WI ADM. CODE

Chapter NR 107

AQUATIC PLANT MANAGEMENT

NR 107.01	Purpose.	NR 107.07	Supervision.
NR 107.02	Applicability.	NR 107.08	Conditions of the permit.
NR 107.03	Definitions.	NR 107.09	Special limitation.
NR 107.04	Application for permit.	NR 107.10	Field evaluation use permits.
NR 107.05	Issuance of permit.	NR 107.11	Exemptions.
NR 107.06	Chemical fact sheets.		-

Note: Chapter NR 107 as it existed on February 28, 1989 was repealed and a new Chapter NR 107 was created effective March 1, 1989.

NR 107.01 Purpose. The purpose of this chapter is to establish procedures for the management of aquatic plants and control of other aquatic organisms pursuant to s. 227.11 (2) (a), Stats., and interpreting s. 281.17 (2), Stats. A balanced aquatic plant community is recognized to be a vital and necessary component of a healthy aquatic ecosystem. The department may allow the management of nuisance–causing aquatic plants with chemicals registered and labeled by the U.S. environmental protection agency and labeled and registered by firms licensed as pesticide manufacturers and labelers with the Wisconsin department of agriculture, trade and consumer protection. Chemical management shall be allowed in a manner consistent with sound ecosystem management and shall minimize the loss of ecological values in the water body.

History: Cr. Register, February, 1989, No. 398, eff. 3–1–89; correction made under s. 13.93 (2m) (b) 7., Stats., Register, December, 2000, No. 540.

NR 107.02 Applicability. Any person sponsoring or conducting chemical treatment for the management of aquatic plants or control of other aquatic organisms in waters of the state shall obtain a permit from the department. Waters of the state include those portions of Lake Michigan and Lake Superior, and all lakes, bays, rivers, streams, springs, ponds, wells, impounding reservoirs, marshes, watercourses, drainage systems and other ground or surface water, natural or artificial, public or private, within the state or its jurisdiction as specified in s. 281.01 (18), Stats.

History: Cr. Register, February, 1989, No. 398, eff. 3–1–89; correction made under s. 13.93 (2m) (b) 7., Stats., Register, December, 2000, No. 540.

NR 107.03 Definitions. (1) "Applicator" means the person physically applying the chemicals to the treatment site.

(2) "Chemical fact sheet" means a summary of information on a specific chemical written by the department including general aquatic community and human safety considerations applicable to Wisconsin sites.

(3) "Department" means the department of natural resources. History: Cr. Register, February, 1989, No. 398, eff. 3–1–89.

NR 107.04 Application for permit. (1) Permit applications shall be made on forms provided by the department and shall be submitted to the district director for the district in which the project is located. Any amendment or revision to an application shall be treated by the department as a new application, except as provided in s. NR 107.04 (3) (g).

Note: The DNR district headquarters are located at:

1. Southern — 3911 Fish Hatchery Road, Fitchburg 53711

2. Southeast — 2300 N. Dr. Martin Luther King Jr. Dr., Box 12436, Milwaukee 53212

3. Lake Michigan — 1125 N. Military Ave., Box 10448, Green Bay 54307

4. North Central — 107 Sutliff Ave., Box 818, Rhinelander 54501

5. Western — 1300 W. Clairemont Ave., Call Box 4001, Eau Claire 54702 6. Northwest — Hwy 70 West, Box 309, Spooner 54801

(2) The application shall be accompanied by:

(a) A nonrefundable permit application fee of \$20, and, for proposed treatments larger than 0.25 acres, an additional refundable acreage fee of \$25.00 per acre, rounded up to the nearest whole acre, applied to a maximum of 50.0 acres.

1. The acreage fee shall be refunded in whole if the entire permit is denied or if no treatment occurs on any part of the permitted treatment area. Refunds will not be prorated for partial treatments.

2. If the permit is issued with the proposed treatment area partially denied, a refund of acreage fees shall be given for the area denied.

(b) A legal description of the body of water proposed for treatment including township, range and section number;

(c) One copy of a detailed map or sketch of the body of water with the proposed treatment area dimensions clearly shown and with pertinent information necessary to locate those properties, by name of owner, riparian to the treatment area, which may include street address, local telephone number, block, lot and fire number where available. If a local address is not available, the home address and phone number of the property owner may be included;

(d) A description of the uses being impaired by plants or aquatic organisms and reason for treatment;

(e) A description of the plant community or other aquatic organisms causing the use impairment;

(f) The product names of chemicals proposed for use and the method of application;

(g) The name of the person or commercial applicator, and applicator certification number, when required by s. NR 107.08 (5), of the person conducting the treatment;

(h) A comparison of alternative control methods and their feasibility for use on the proposed treatment site.

(3) In addition to the information required under sub. (2), when the proposed treatment is a large–scale treatment exceeding 10.0 acres in size or 10% of the area of the water body that is 10 feet or less in depth, the application shall be accompanied by:

(a) A map showing the size and boundaries of the water body and its watershed.

(b) A map and list identifying known or suspected land use practices contributing to plant-related water quality problems in the watershed.

(c) A summary of conditions contributing to undesirable plant growth on the water body.

(d) A general description of the fish and wildlife uses occurring within the proposed treatment site.

(e) A summary of recreational uses of the proposed treatment site.

(f) Evidence that a public notice of the proposed application has been made, and that a public informational meeting, if required, has been conducted.

1. Notice shall be given in 2 inch x 4 inch advertising format in the newspaper which has the largest circulation in the area affected by the application.

2. The notice shall state the size of the proposed treatment, the approximate treatment dates, and that the public may request within 5 days of the notice that the applicant hold a public informational meeting on the proposed application.

a. The applicant will conduct a public informational meeting in a location near the water body when a combination of 5 or more individuals, organizations, special units of government, or local units of government request the meeting in writing to the applicant

with a copy to the department within 5 days after the notice is made. The person or entity requesting the meeting shall state a specific agenda of topics including problems and alternatives to be discussed.

b. The meeting shall be given a minimum of one week advance notice, both in writing to the requestors, and advertised in the format of subd. 1.

(g) The provisions of pars. (a) to (e) shall be repeated once every 5 years and shall include new information. Annual modifications of the proposed treatment within the 5-year period which do not expand the treatment area more than 10% and cover a similar location and target organisms may be accepted as an amendment to the original application. The acreage fee submitted under sub. (2) (a) shall be adjusted in accordance with any proposed amendments.

(4) The applicant shall certify to the department that a copy of the application has been provided to any affected property owners' association, inland lake district, and, in the case of chemical applications for rooted aquatic plants, to any riparian property owners adjacent to and within the treatment area.

(5) A notice of the proposed treatment shall be provided by the department to any person or organization indicating annually in writing a desire to receive such notification.

History: Cr. Register, February, 1989, No. 398, eff. 3-1-89.

NR 107.05 Issuance of permit. (1) The department shall issue or deny issuance of the requested permit between 10 and 15 working days after receipt of an acceptable application, unless:

(a) An environmental impact report or statement is required under s. 1.11, Stats. Notification to the applicant shall be in writing within 10 working days of receipt of the application and no action may be taken until the report or statement has been completed; or

(b) A public hearing has been granted under s. 227.42, Stats.

(2) If a request for a public hearing is received after the permit is issued but prior to the actual treatment allowed by the permit, the department is not required to, but may, suspend the permit because of the request for public hearing.

(3) The department may deny issuance of the requested permit if:

(a) The proposed chemical is not labeled and registered for the intended use by the United States environmental protection agency and both labeled and registered by a firm licensed as a pesticide manufacturer and labeler with the Wisconsin department of agriculture, trade and consumer protection;

(b) The proposed chemical does not have a current department aquatic chemical fact sheet;

(c) The department determines the proposed treatment will not provide nuisance relief, or will place unreasonable restrictions on existing water uses;

(d) The department determines the proposed treatment will result in a hazard to humans, animals or other nontarget organisms;

(e) The department determines the proposed treatment will result in a significant adverse effect on the body of water;

(f) The proposed chemical application is for waters beyond 150 feet from shore except where approval is given by the department to maintain navigation channels, piers or other facilities used by organizations or the public including commercial facilities;

(g) The proposed chemical applications, other than those conducted by the department pursuant to ss. 29.421 and 29.424, Stats., will significantly injure fish, fish eggs, fish larvae, essential fish food organisms or wildlife, either directly or through habitat destruction;

(h) The proposed chemical application is in a location known to have endangered or threatened species as specified pursuant to s. 29.604, Stats., and as determined by the department; (i) The proposed chemical application is in locations identified by the department as sensitive areas, except when the applicant demonstrates to the satisfaction of the department that treatments can be conducted in a manner that will not alter the ecological character or reduce the ecological value of the area.

1. Sensitive areas are areas of aquatic vegetation identified by the department as offering critical or unique fish and wildlife habitat, including seasonal or lifestage requirements, or offering water quality or erosion control benefits to the body of water.

2. The department shall notify any affected property owners' association, inland lake district, and riparian property owner of locations identified as sensitive areas.

(4) New applications will be reviewed with consideration given to the cumulative effect of applications already approved for the body of water.

(5) The department may approve the application in whole or in part consistent with the provisions of subs. (3) (a) through (i) and (4). Denials shall be in writing stating reasons for the denial.

(6) Permits may be issued for one treatment season only.

History: Cr. Register, February, 1989, No. 398, eff. 3–1–89; corrections in (3) (g) and (h) made under s. 13.93 (2m) (b) 7., Stats., Register, December, 2000, No. 540.

NR 107.06 Chemical fact sheets. (1) The department shall develop a chemical fact sheet for each of the chemicals in present use for aquatic nuisance control in Wisconsin.

(1m) Chemical fact sheets for chemicals not previously used in Wisconsin shall be developed within 180 days after the department has received notice of intended use of the chemical.

(2) The applicant or permit holder shall provide copies of the applicable chemical fact sheets to any affected property owners' association and inland lake district.

(3) The department shall make chemical fact sheets available upon request.

History: Cr. Register, February, 1989, No. 398, eff. 3-1-89.

NR 107.07 Supervision. (1) The permit holder shall notify the district office 4 working days in advance of each anticipated treatment with the date, time, location, and proposed size of treatment. At the discretion of the department, the advance notification requirement may be waived.

(2) Supervision by a department representative may be required for any aquatic nuisance control project involving chemicals. Supervision may include inspection of the proposed treatment area, chemicals, and application equipment before, during or after treatment. The inspection may result in the determination that treatment is unnecessary or unwarranted in all or part of the proposed area, or that the equipment will not control the proper dosage.

History: Cr. Register, February, 1989, No. 398, eff. 3-1-89.

NR 107.08 Conditions of the permit. (1) The department may stop or limit the application of chemicals to a body of water if at any time it determines that chemical treatment will be ineffective, or will result in unreasonable restrictions on current water uses, or will produce unnecessary adverse side effects on nontarget organisms. Upon request, the department shall state the reason for such action in writing to the applicant.

(2) Chemical treatments shall be performed in accordance with label directions, existing pesticide use laws, and permit conditions.

(3) Chemical applications on lakes and impoundments are limited to waters along developed shoreline including public parks except where approval is given by the department for projects of public benefit.

(4) Treatment of areas containing high value species of aquatic plants shall be done in a manner which will not result in adverse long-term or permanent changes to a plant community in a specific aquatic ecosystem. High value species are individual species of aquatic plants known to offer important values in spe-

cific aquatic ecosystems, including Potamogeton amplifolius, Potamogeton Richardsonii, Potamogeton praelongus, Potamogeton pectinatus, Potamogeton illinoensis, Potamogeton robbinsii, Eleocharis spp., Scirpus spp., Valisneria spp., Zizania aquatica, Zannichellia palustris and Brasenia schreberi.

(5) Treatment shall be performed by an applicator currently certified by the Wisconsin department of agriculture, trade and consumer protection in the aquatic nuisance control category whenever:

(a) Treatment is to be performed for compensation by an applicator acting as an independent contractor for hire;

(b) The area to be treated is greater than 0.25 acres;

(c) The product to be used is classified as a "restricted use pesticide"; or

(d) Liquid chemicals are to be used.

(6) Power equipment used to apply liquid chemicals shall include the following:

(a) Containers used to mix and hold chemicals shall be constructed of watertight materials and be of sufficient size and strength to safely contain the chemical. Measuring containers and scales for the purpose of measuring solids and liquids shall be provided by the applicator;

(b) Suction hose used to deliver the chemical to the pump venturi assembly shall be fitted with an on–off ball–type valve. The system shall also be designed to prevent clogging from chemicals and aquatic vegetation;

(c) Suction hose used to deliver surface water to the pump shall be fitted with a check valve to prevent back siphoning into the surface water should the pump stop;

(d) Suction hose used to deliver a premixed solution shall be fitted with an on-off ball-type valve to regulate the discharge rate;

(e) Pressure hose used to discharge chemicals to the surface water shall be provided with an on–off ball–type valve. This valve will be fitted at the base of the hose nozzle or as part of the nozzle assembly;

(f) All pressure and suction hoses and mechanical fittings shall be watertight;

(g) Equipment shall be calibrated by the applicator. Evidence of calibration shall be provided at the request of the department supervisor.

(h) Other equipment designs may be acceptable if capable of equivalent performance.

(7) The permit holder shall be responsible for posting those areas of use in accordance with water use restrictions stated on the chemical label, but in all cases for a minimum of one day, and with the following conditions:

(a) Posting signs shall be brilliant yellow and conspicuous to the nonriparian public intending to use the treated water from both the water and shore, and shall state applicable label water use restrictions of the chemical being used, the name of the chemical and date of treatment. For tank mixes, the label requirements of the most restrictive chemical will be posted;

(b) Minimum sign dimensions used for posting shall be 11 inches by 11 inches or consistent with s. ATCP 29.15. The department will provide up to 6 signs to meet posting requirements. Additional signs may be purchased from the department;

(c) Signs shall be posted at the beginning of each treatment by the permit holder or representing agent. Posting prior to treatment may be required as a permit condition when the department determines that such posting is in the best interest of the public;

(d) Posting signs shall be placed along contiguous treated shoreline and at strategic locations to adequately inform the public. Posting of untreated shoreline located adjacent to treated shoreline and noncontiguous shoreline shall be at the discretion of the department; (e) Posting signs shall be made of durable material to remain up and legible for the time period stated on the pesticide label for water use restrictions, after which the permit holder or representing agent is responsible for sign removal.

(8) After conducting a treatment, the permit holder shall complete and submit within 30 days an aquatic nuisance control report on a form supplied by the department. Required information will include the quantity and type of chemical, and the specific size and location of each treatment area. In the event of any unusual circumstances associated with a treatment, or at the request of the department, the report shall be provided immediately. If treatment did not occur, the form shall be submitted with appropriate comment by October 1.

(9) Failure to comply with the conditions of the permit may result in cancellation of the permit and loss of permit privileges for the subsequent treatment season. A notice of cancellation or loss of permit privileges shall be provided by the department to the permit holder accompanied by a statement of appeal rights.

History: Cr. Register, February, 1989, No. 398, eff. 3–1–89; correction in (7) (b) made under s. 13.93 (2m) (b) 7., Stats., Register, September, 1995, No. 477.

NR 107.09 Special limitation. Due to the significant risk of environmental damage from copper accumulation in sediments, swimmer's itch treatments performed with copper sulfate products at a rate greater than 10 pounds of copper sulfate per acre are prohibited.

History: Cr. Register, February, 1989, No. 398, eff. 3-1-89.

NR 107.10 Field evaluation use permits. When a chemical product is considered for aquatic nuisance control and does not have a federal label for such use, the applicant shall apply to the administrator of the United States environmental protection agency for an experimental use permit under section 5 of the federal insecticide, fungicide and rodenticide act as amended (7 USC 136 et seq.). Upon receiving a permit, the permit holder shall obtain a field evaluation use permit from the department and be subject to the requirements of this chapter. Department field evaluating product effectiveness and safety under field conditions and will require in addition to the conditions of the permit specified in s. NR 107.08 (1) through (9), the following:

(1) Treatment shall be limited to an area specified by the department.

(2) The permit holder shall submit to the department a summary of treatment results at the end of the treatment season. The summary shall include:

(a) Total chemical used and distribution pattern, including chemical trade name, formulation, percent active ingredient, and dosage rate in the treated water in parts per million of active ingredient;

(b) Description of treatment areas including the character and the extent of the nuisance present;

(c) Effectiveness of the application and when applicable, a summary comparison of the results obtained from past experiments using the same chemical formulation;

(d) Other pertinent information required by the department; and

(e) Conclusions and recommendations for future use. **History:** Cr. Register, February, 1989, No. 398, eff. 3–1–89.

NR 107.11 Exemptions. (1) Under any of the following conditions, the permit application fee in s. NR 107.04 (2) (a) will be limited to the basic application fee:

(a) The treatment is made for the control of bacteria on swimming beaches with chlorine or chlorinated lime;

(b) The treatment is intended to control algae or other aquatic nuisances that interfere with the use of the water for potable purposes;

(c) The treatment is necessary for the protection of public health, such as the control of disease carrying organisms in sanitary sewers, storm sewers, or marshes, and the treatment is sponsored by a governmental agency.

(2) The treatment of purple loosestrife is exempt from ss. NR 107.04 (2) (a) and (3), and 107.08 (5).

(3) The use of chemicals in private ponds is exempt from the provisions of this chapter except for ss. NR 107.04(1), (2), (4) and (5), 107.05, 107.07, 107.08(1), (2), (8) and (9), and 107.10.

(a) A private pond is a body of water located entirely on the land of an applicant, with no surface water discharge or a discharge that can be controlled to prevent chemical loss, and without access by the public.

(b) The permit application fee will be limited to the non–refundable \$20 application fee. (4) The use of chemicals in accordance with label instructions is exempt from the provisions of this chapter, when used in:

- (a) Water tanks used for potable water supplies;
- (b) Swimming pools;
- (c) Treatment of public or private wells;
- (d) Private fish hatcheries licensed under s. 95.60, Stats.;

(e) Treatment of emergent vegetation in drainage ditches or rights-of-way where the department determines that fish and wildlife resources are insignificant; or

(f) Waste treatment facilities which have received s. 281.41, Stats., plan approval or are utilized to meet effluent limitations set forth in permits issued under s. 283.31, Stats.

History: Cr. Register, February, 1989, No. 398, eff. 3–1–89; corrections in (4) (d) and (f) made under s. 13.93 (2m) (b) 7., Stats., Register, December, 2000, No. 540.

Chapter NR 109

AQUATIC PLANTS: INTRODUCTION, MANUAL REMOVAL and MECHANICAL CONTROL REGULATIONS

NR 109.01	Purpose.	NR 109.07	Invasive and nonnative aquatic plants.
NR 109.02	Applicability.	NR 109.08	Prohibitions.
NR 109.03	Definitions.	NR 109.09	Plan specifications and approval.
NR 109.04	Application requirements and fees.	NR 109.10	Other permits.
NR 109.05	Permit issuance.	NR 109.11	Enforcement.
NR 109.06	Waivers.		

NR 109.01 Purpose. The purpose of this chapter is to establish procedures and requirements for the protection and regulation of aquatic plants pursuant to ss. 23.24 and 30.07, Stats. Diverse and stable communities of native aquatic plants are recognized to be a vital and necessary component of a healthy aquatic ecosystem. This chapter establishes procedures and requirements for issuing aquatic plant management permits for introduction of aquatic plants or control of aquatic plants by manual removal, burning, use of mechanical means or plant inhibitors. This chapter identifies other permits issued by the department for aquatic plant management that contain the appropriate conditions as required under this chapter for aquatic plant management, and for which no separate permit is required under this chapter. Introduction and control of aquatic plants shall be allowed in a manner consistent with sound ecosystem management, shall consider cumulative impacts, and shall minimize the loss of ecological values in the body of water. The purpose of this chapter is also to prevent the spread of invasive and non-native aquatic organisms by prohibiting the launching of watercraft or equipment that has any aquatic plants or zebra mussels attached.

History: CR 02–061: cr. Register May 2003 No. 569, eff. 6–1–03; correction made under s. 13.92 (4) (b) 7., Stats.

NR 109.02 Applicability. A person sponsoring or conducting manual removal, burning or using mechanical means or aquatic plant inhibitors to control aquatic plants in navigable waters, or introducing non–native aquatic plants to waters of this state shall obtain an aquatic plant management permit from the department under this chapter.

History: CR 02-061: cr. Register May 2003 No. 569, eff. 6-1-03.

NR 109.03 Definitions. In this chapter:

(1) "Aquatic community" means lake or river biological resources.

(2) "Beneficial water use activities" mean angling, boating, swimming or other navigational or recreational water use activity.

(3) "Body of water" means any lake, river or wetland that is a water of this state.

(4) "Complete application" means a completed and signed application form, the information specified in s. NR 109.04 and any other information which may reasonably be required from an applicant and which the department needs to make a decision under applicable provisions of law.

(5) "Department" means the Wisconsin department of natural resources.

(6) "Manual removal" means the control of aquatic plants by hand or hand-held devices without the use or aid of external or auxiliary power.

(7) "Navigable waters" means those waters defined as navigable under s. 30.10, Stats.

(8) "Permit" means aquatic plant management permit.

(9) "Plan" means aquatic plant management plan.

(10) "Wetlands" means an area where water is at, near or above the land surface long enough to be capable of supporting aquatic or hydrophytic vegetation and which has soils indicative of wet conditions.

History: CR 02-061: cr. Register May 2003 No. 569, eff. 6-1-03.

NR 109.04 Application requirements and fees. (1) Permit applications shall be made on forms provided by the department and shall be submitted to the regional director or designee for the region in which the project is located. Permit applications for licensed aquatic nursery growers may be submitted to the department of agriculture, trade and consumer protection.

Note: Applications may be obtained from the department's regional headquarters or service centers. DATCP has agreed to send application forms and instructions provided by the department to aquatic nursery growers along with license renewal forms. DATCP will forward all applications to the department for processing.

(2) The application shall be accompanied by all of the following unless the application is made by licensed aquatic nursery growers for selective harvesting of aquatic plants for nursery stock. Applications made by licensed aquatic nursery growers for harvest of nursery stock do not have to include the information required by par. (d), (e), (h), (i) or (j).

(a) A nonrefundable application fee. The application fee for an aquatic plant management permit is:

 \$30 for a proposed project to manage aquatic plants on less than one acre.

2. \$30 per acre to a maximum of \$300 for a proposed project to manage aquatic plants on one acre or larger. Partial acres shall be rounded up to the next full acre for fee determination. An annual renewal of this permit may be requested with an additional application fee of one-half the original application fee, but not less than \$30.

(b) A legal description of the body of water including township, range and section number.

(c) One copy of a detailed map of the body of water with the proposed introduction or control area dimensions clearly shown. Private individuals doing plant introduction or control shall provide the name of the owner riparian to the management area, which includes the street address or block, lot and fire number where available and local telephone number or other pertinent information necessary to locate the property.

(d) One copy of any existing aquatic management plan for the body of water, or detailed reference to the plan, citing the plan references to the proposed introduction or control area, and a description of how the proposed introduction or control of aquatic plants is compatible with any existing plan.

(e) A description of the impairments to water use caused by the aquatic plants to be managed.

(f) A description of the aquatic plants to be controlled or removed.

(g) The type of equipment and methods to be used for introduction, control or removal.

(h) A description of other introduction or control methods considered and the justification for the method selected.

(i) A description of any other method being used or intended for use for plant management by the applicant or on the area abutting the proposed management area.

(j) The area used for removal, reuse or disposal of aquatic plants.

(k) The name of any person or commercial provider of control or removal services.

(3) (a) The department may require that an application for an aquatic plant management permit contain an aquatic plant management plan that describes how the aquatic plants will be introduced, controlled, removed or disposed. Requirements for an aquatic plant management plan shall be made in writing stating the reason for the plan requirement. In deciding whether to require a plan, the department shall consider the potential for effects on protection and development of diverse and stable communities of native aquatic plants, for conflict with goals of other written ecological or lake management plans, for cumulative impacts and effect on the ecological values in the body of water, and the long–term sustainability of beneficial water use activities.

(b) Within 30 days of receipt of the plan, the department shall notify the applicant of any additional information or modifications to the plan that are required. If the applicant does not submit the additional information or modify the plan as requested by the department, the department may dismiss the aquatic plant management permit application.

(c) The department shall approve the aquatic plant management plan before an application may be considered complete.

(4) The permit sponsor may request an annual renewal in writing from the department under s. NR 109.05 if there is no change proposed in the conditions of the original permit issued.

History: CR 02-061: cr. Register May 2003 No. 569, eff. 6-1-03.

NR 109.05 Permit issuance. (1) The department shall issue or deny issuance of the requested permit within 15 working days after receipt of a completed application and approved plan as required under s. NR 109.04 (3).

(2) The department may specify any of the following as conditions of the permit:

(a) The quantity of aquatic plants that may be introduced or controlled.

(b) The species of aquatic plants that may be introduced or controlled.

(c) The areas in which aquatic plants may be introduced or controlled.

(d) The methods that may be used to introduce or control aquatic plants.

(e) The times during which aquatic plants may be introduced or controlled.

(f) The allowable methods used for disposing of or using aquatic plants that are removed or controlled.

(g) Annual or other reporting requirements to the department that may include information related to pars. (a) to (f).

(3) The department may deny issuance of the requested permit if the department determines any of the following:

(a) Aquatic plants are not causing significant impairment of beneficial water use activities.

(b) The proposed introduction or control will not remedy the water use impairments caused by aquatic plants as identified as a part of the application in s. NR 109.04 (2) (e).

(c) The proposed introduction or control will result in a hazard to humans.

(d) The proposed introduction or control will cause significant adverse impacts to threatened or endangered resources.

(e) The proposed introduction or control will result in a significant adverse effect on water quality, aquatic habitat or the aquatic community including the native aquatic plant community.

(f) The proposed introduction or control is in locations identified by the department as sensitive areas, under s. NR 107.05 (3) (i) 1., except when the applicant demonstrates to the satisfaction of the department that the project can be conducted in a manner that will not alter the ecological character or reduce the ecological value of the area.

(g) The proposed management will result in significant adverse long-term or permanent changes to a plant community or a high value species in a specific aquatic ecosystem. High value species are individual species of aquatic plants known to offer important values in specific aquatic ecosystems, including Potamogeton amplifolius, Potamogeton Richardsonii, Potamogeton praelongus, Stuckenia pectinata (Potamogeton pectinatus), Potamogeton illinoensis, Potamogeton robbinsii, Eleocharis spp., Scirpus spp., Valisneria spp., Zizania spp., Zannichellia palustris and Brasenia schreberi.

(h) If wild rice is involved, the stipulations incorporated by *Lac Courte Oreilles v. Wisconsin*, 775 F. Supp. 321 (W.D. Wis. 1991) shall be complied with.

(i) The proposed introduction or control will interfere with the rights of riparian owners.

(j) The proposed management is inconsistent with a department approved aquatic plant management plan for the body of water.

(4) The department may approve the application in whole or in part consistent with the provisions of sub. (3). A denial shall be in writing stating the reasons for the denial.

(5) (a) The department may issue an aquatic plant management permit on less than one acre in a single riparian area for a 3-year term.

(b) The department may issue an aquatic plant management permit for a one-year term for more than one acre or more than one riparian area. The permit may be renewed annually for up to a total of 3 years in succession at the written request of the permit holder, provided no modifications or changes are made from the original permit.

(c) The department may issue an aquatic plant management permit containing a department–approved plan for a 3 to 5 year term.

(d) The department may issue an aquatic plant management permit to a licensed nursery grower for a 3-year term for the harvesting of aquatic plants from a publicly owned lake bed or for a 5-year term for harvesting of aquatic plants from privately owned beds with the permission of the property owner.

(6) The approval of an aquatic plant management permit does not represent an endorsement of the permitted activity, but represents that the applicant has complied with all criteria of this chapter.

History: CR 02-061: cr. Register May 2003 No. 569, eff. 6-1-03; reprinted to restore dropped language from rule order, Register October 2003 No. 574.

NR 109.06 Waivers. The department waives the permit requirements under this chapter for any of the following:

(1) Manual removal or use of mechanical devices to control or remove aquatic plants from a body of water 10 acres or less that is entirely confined on the property of one person with the permission of that property owner.

Note: A person who introduces native aquatic plants or removes aquatic plants by manual or mechanical means in the course of operating an aquatic nursery as authorized under s. 94.10, Stats., on privately owned non-navigable waters of the state is not required to obtain a permit for the activities.

(2) A riparian owner who manually removes aquatic plants from a body of water or uses mechanical devices designed for cutting or mowing vegetation to control plants on an exposed lake

bed that abuts the owner's property provided that the removal meets all of the following:

(a) 1. Removal of native plants is limited to a single area with a maximum width of no more than 30 feet measured along the shoreline provided that any piers, boatlifts, swimrafts and other recreational and water use devices are located within that 30–foot wide zone and may not be in a new area or additional to an area where plants are controlled by another method; or

2. Removal of nonnative or invasive aquatic plants as designated under s. NR 109.07 when performed in a manner that does not harm the native aquatic plant community; or

3. Removal of dislodged aquatic plants that drift on-shore and accumulate along the waterfront.

(b) Is not located in a sensitive area as defined by the department under s. NR 107.05 (3) (i) 1., or in an area known to contain threatened or endangered resources or floating bogs.

(c) Does not interfere with the rights of other riparian owners.

(d) If wild rice is involved, the procedures of s. NR 19.09 (1) shall be followed.

(4) Control of purple loosestrife by manual removal or use of mechanical devices when performed in a manner that does not harm the native aquatic plant community or result in or encourage re–growth of purple loosestrife or other nonnative vegetation.

(5) Any aquatic plant management activity that is conducted by the department and is consistent with the purposes of this chapter.

(6) Manual removal and collection of native aquatic plants for lake study or scientific research when performed in a manner that does not harm the native aquatic plant community.

Note: Scientific collectors permit requirements are still applicable.

(7) Incidental cutting, removal or destroying of aquatic plants when engaged in beneficial water use activities.

History: CR 02-061: cr. Register May 2003 No. 569, eff. 6-1-03.

NR 109.07 Invasive and nonnative aquatic plants. (1) The department may designate any aquatic plant as an invasive aquatic plant for a water body or a group of water bodies if it has the ability to cause significant adverse change to desirable aquatic habitat, to significantly displace desirable aquatic vegetation, or to reduce the yield of products produced by aquaculture.

(2) The following aquatic plants are designated as invasive aquatic plants statewide: Eurasian water milfoil, curly leaf pondweed and purple loosestrife.

(3) Native and nonnative aquatic plants of Wisconsin shall be determined by using scientifically valid publications and findings by the department.

History: CR 02-061: cr. Register May 2003 No. 569, eff. 6-1-03.

NR 109.08 Prohibitions. (1) No person may distribute an invasive aquatic plant, under s. NR 109.07.

(2) No person may intentionally introduce Eurasian water milfoil, curly leaf pondweed or purple loosestrife into waters of this state without the permission of the department.

(3) No person may intentionally cut aquatic plants in public/ navigable waters without removing cut vegetation from the body of water. (4) (a) No person may place equipment used in aquatic plant management in a navigable water if the person has reason to believe that the equipment has any aquatic plants or zebra mussels attached.

(b) This subsection does not apply to equipment used in aquatic plant management when re-launched on the same body of water without having visited different waters, provided the re-launching will not introduce or encourage the spread of existing aquatic species within that body of water.

History: CR 02-061: cr. Register May 2003 No. 569, eff. 6-1-03.

NR 109.09 Plan specifications and approval. (1) Applicants required to submit an aquatic plant management plan, under s. NR 109.04 (3), shall develop and submit the plan in a format specified by the department.

(2) The plan shall present and discuss each of the following items:

(a) The goals and objectives of the aquatic plant management and protection activities.

(b) A physical, chemical and biological description of the waterbody.

(c) The intensity of water use.

(d) The location of aquatic plant management activities.

(e) An evaluation of chemical, mechanical, biological and physical aquatic plant control methods.

(f) Recommendations for an integrated aquatic plant management strategy utilizing some or all of the methods evaluated in par. (e).

(g) An education and information strategy.

(h) A strategy for evaluating the efficacy and environmental impacts of the aquatic plant management activities.

(i) The involvement of local units of government and any lake organizations in the development of the plan.

(3) The approval of an aquatic plant management plan does not represent an endorsement for plant management, but represents that adequate considerations in planning the actions have been made.

History: CR 02-061: cr. Register May 2003 No. 569, eff. 6-1-03.

NR 109.10 Other permits. Permits issued under s. 30.12, 30.20, 31.02 or 281.36, Stats., or under ch. NR 107 may contain provisions which provide for aquatic plant management. If a permit issued under one of these authorities contains the appropriate conditions as required under this chapter for aquatic plant management, a separate permit is not required under this chapter. The permit shall explicitly state that it is intended to comply with the substantive requirements of this chapter.

History: CR 02-061: cr. Register May 2003 No. 569, eff. 6-1-03.

NR 109.11 Enforcement. (1) Violations of this chapter may be prosecuted by the department under chs. 23, 30 and 31, Stats.

(2) Failure to comply with the conditions of a permit issued under or in accordance with this chapter may result in cancellation of the permit and loss of permit privileges for the subsequent year. Notice of cancellation or loss of permit privileges shall be provided by the department to the permit holder.

History: CR 02-061: cr. Register May 2003 No. 569, eff. 6-1-03.

APPENDIX F

WDNR HARVESTING WORKSHEET AND RECORD KEEPING LOGS

AQUATIC PLANT MANAGEMENT HARVESTING PLAN WORKSHEET

Statement of Harvesting goals and objectives. Include a statement regarding the state wetland rule NR 103.

The objective of the harvesting program is to provide navigation channels for all lake users and to provide navigation access and nuisance relief for riparian landowners.

<u>I – Baseline Information</u>

a) List the lakes physical characteristics and include a hydrographic map of the lake if available.

Lake Type: Groundwater seepage, Surface Area: 466 acres Watershed area: 2,131 acres, Watershed-to-lake surface area ratio: 3.57:1, Shoreline Length: 4.2 miles, Mean Depth: 10', Maximum Depth: 26.5', Littoral Area: 0-14', Water Volume: 4,817 acre –feet, Hydraulic retention time: 12.7 acres, Inlets: 2 intermittent inlets, Outlets: 1 intermittent, dam regulated outlet

b) Outline on the map the areas of developed and undeveloped shoreline.

See Figure 9.

c) List all aquatic plant species and their distribution in areas you wish to manage.

Aquatic plants present in management areas are listed on Table 1.

d) Describe the fishery in the lake and its' importance to the surrounding community. Also describe wildlife and waterfowl use of the lake.

Little Green Lake offers fishing opportunities for panfish, smallmouth basss, largemouth bass, northern pike, musky and walleye. Wildlife and waterfowl use the lake and feed on aquatic plants. The lake is heavily fished by local residents throughout the year. Ice fishing is extremely popular.

e) Identify and discuss other recreational activities including swimming and pleasure boating. Indicate on the map where public access and other public recreational facilities are located.

Swimming is done in many areas especially in developed areas. Boats, pontoon boats, paddle boats, and canoes are all used on Little Green Lake. Figure 9 illustrates public access points on Little Green.

f) Describe, and locate on the map, any private recreational areas such as campgrounds, resorts, etc.

There are camping areas on the south shore of Little Green on Park Road.

g) List any local ordinances which effect public use of the lake.

None

II – History of Aquatic Plant Problems

a) Describe how aquatic vegetation presently restricts recreational uses and document specific instances.

Dense aquatic macrophyte growth restricts boat navigation during early spring (CLP) and during summer (EWM, Coontail, and Elodea) are problem species.

b) Describe past and present efforts to control aquatic vegetation. Include dates, types, and amounts of aquatic herbicides used. Describe previous harvesting efforts including areas and amounts of vegetation harvested, etc. Discuss the results of these efforts.

In the past, harvesting and chemical control have been used to control nuisance aquatic vegetation. The District harvesting operation have provided adequate navigation access for boat navigation, however, dense EWM, CLP, Coontail, and Elodea stands have required repeate harvesting efforts. Chemical treatment records can be researched at the WDNR office for exact time and amounts.

Past chemical control has been successful. Harvesting has also been successful in managing nuisance levels of aquatic vegetation throughout the growing season.

c) Discuss any alternative methods for aquatic plant management.

The District promotes hand-pulling or raking for pier and boat access. Chemical treatment has been completed for a period of years. The advantages and disadvantages of a drawdown have also been discussed and researched.

III – Aquatic Plant Harvesting Proposal

a) Indicated on a map of the lake:

- **areas where aquatic plants restrict use:** Areas of high value aquatic plants, shoreline planting areas.
- **near shore areas**: Figure 9: (areas less than 3 ft. in depth).
- **areas to be harvested** areas highlighted on Figure 9.
- **areas that will not be harvested** areas not highlighted on Figure 9. Deep water areas greater than 12' and near shore areas less than 3'. Undeveloped or areas of special concern will not be harvested.

b) To what depth will aquatic plants be cut and how will plant fragments and floating plants be harvested. How will plant fragments be harvested along the shore?

Aquatic plants will be harvested to half the water column depth. When possible, the harvester will operate into the wind to reduce the amount of fragments not collected. Floating mats of aquatic invasive species such as EWM, CLP, Coontail, and Elodea will be collected to the maximum extent practicable.

c) Describe where marker buoys will be used (if needed) to direct harvesting and/or boat traffic in lanes.

Buoys are used in some areas to help guide boat traffic. Kearley bay has buoys guiding boaters out to open water. Shallow areas are also marked using buoys.

d) List, and locate on the map, the off loading site(s) and describe how they will be managed.

Figure 9

e) Describe how the harvested plants will be disposed of.

Aquatic plants are disposed of on local agricultural fields.

f) Detail any extra precautions which will be taken to protect fish, turtles, and sensitive areas.

Harvesting is not allowed in undeveloped areas. Harvesting operations protect fish and wildlife by only harvesting half the water column depth and do not operate the harvester in less than 3 feet of water. Harvesters do not engage the sediments. If sediments are encountered, the cutter head is raised immediately.

g) Describe how the public will be informed of the harvesting, and any educational efforts.

The public will be educated on the APM Plan during the annual meeting held in mid summer. Current events are also communicated through a lake newsletter and webpage.

h) Outline a harvesting schedule by day and month, including the number of hours to be spent harvesting.

Please refer to District's harvesting report.

IV – Equipment Needs and Operation

a) Outline equipment needs and projected total cost.

The District currently owns one (1) Aquarius mechanical weed harvester, a conveyor, trailer and dump truck for current and future weed harvesting. Total annual cost for District weed harvesting operations is approximately \$XX,000.

b) Describe the maintenance schedule, storage needs, and their cost.

A daily and weekly maintenance schedule is followed for the weed harvester and conveyor as recommended by the manufacturer. Appropriate maintenance of the dump truck also takes place. Equipment is stored inside building from November-April owned by the District. Maintenance cost of equipment runs about \$X. per year, not including employee's time.

c) Describe insurance coverage.

Provided through X. Inland marine policy covers conveyor (\$2,000), weed harvester (\$10,000). Vehicle insurance for dump truck includes \$1 million bodily injury insurance carried by subcontractor. In addition, \$1 million general liability insurance and public liability is also carried on the equipment for bodily injury or property damage.

Workers comp insurance is also carried for harvesting crew by the District..

d) Identify who will run operations (volunteers or paid employees) and describe operator training and supervision.

5 contract operators operate the harvestor under the direct supervision and training of the crew chief (one of the 5 paid employees). The crew chief and the harvesting crew are under the general supervision of the District Commissioners, specifically the President.

V – Evaluation and Monitoring

a) Describe method of daily record keeping. Records that should be kept include: work effort, estimated daily harvest in loads and tons, and an estimate of taxes harvested by percent.

See attached Daily Record Log.

b) Describe how daily maintenance and service records for equipment will be kept.

See attached Daily Record Log

Date:	_
Operator:	_
Harvester:	

 MANGEMENT ABEA
 Time
 del Last
 <math>fel Last
 <math>Aquatic Plants harvestoff Aquatic Plants harvestoff Notworthy Observations

 d ase being harvestoff
 <math>(ravitable idf) registry idf)
 <math>ravestoff (ravitable idf) registry idf)
 <math>(ravitable idf) registry idf)

 <math>(ravitable idf) registry idf) registry idf)
 <math>(ravitable idf) registry idf)
 <math>(ravitable idf) registry idf)
 <math>(ravitable idf) registry idf)
 <math>(ravitable idf) registry idf)
 <math>(ravitable idf) registry idf)

 <math>(ravitable idf) registry idf) registry idf)
 <math>(ravitable idf) registry idf)
 <math>(ravitable idf) registry idf)
 <math>(ravitable idf) registry idf)
 <math>(ravitable idf) registry idf)

 <math>(ravitable idf) registry idf)
 <math>(ravitable idf) registry idf)
 <math>(ravitable idf) registry idf)
 <math>(ravitable idf) registry idf)
 <math>(ravitable idf) registry idf)

 <math>(ravitable idf) registry idf)
 <math>(ravitable idf) registry idf)
 <math>(ravit

Service and Maintenance Needs

Routine Maintenance Required	Problems With Harvester?

Harvesting Documentation Record

APPENDIX G

SENSITIVE AREA INFORMATION



Sensitive Area Survey a lake management tool for critical habitat protection

What *are lake sensitive areas?* Sites within or around lakes that have been designated as "sensitive" typically fall under one or two categories: an area might provide unique and/or critical ecological habitat; and/or it might have historical, geological, and/or archaeological significance.

Who conducts the sensitive area survey?

These surveys are an integrated approach to resource management because they utilize the expertise of many natural resource managers. A team of professionals such as fishery biologists, water resource specialists, water regulations personnel, aquatic plant specialists, and wildlife biologists collaborate to identify the existing critical habitat areas within and around a lake.

What data is gathered during a sensitive

area survey? Sensitive area surveys are comprehensive in nature. That means a lot of information is gathered in several categories: general information about the site and the primary reason/s for site designation; water quality attributes that the site offers; a detailed physical description of the site; information about the site's fishery and wildlife diversity; identification of the existing aquatic vegetation; a listing of the site specific management recommendations, as well as an evaluation of the site's status regarding water regulation laws.

Where may sensitive areas be found?

Sensitive area designations exist in a wide variety of locations within and around the shoreline of a lake. It's a good bet that areas around the shoreline rich in aquatic and wetland vegetation would be designated as a critical habitat area. This is because vegetation is so crucial to the healthy functioning of a lake ecosystem. There may be an area around the shoreline of a lake that offers a unique or endangered species. Again, chances are good that the area would be selected as sensitive. More and more, scientists are finding the benefits that large submersed wood (downed trees) offer to a lake's fishery and wildlife. This wood provides wonderful habitat for shade, protective cover for voung fish, and a place for fish to feed on the invertebrates that flourish in this type of habitat. For these reasons alone, an area that contains downed woody structures would probably be cited as critical

habitat. Shoreline areas that contain clean gravel as the dominant bottom type are likely to be important spawning sites for certain species of fish like walleye or bass. In the interest of protecting the natural reproduction requirements of these fish, a fishery biologist would select this type of area as sensitive. There may be certain locations on Wisconsin lakes that offer unique or beautiful historical, geological, and/or archaeological significance. Since we wouldn't want to jeopardize these types of sites in any way, they would likely be selected as a sensitive areas.



Who can use sensitive area surveys?

Lake organizations, existing and potential shoreland residents, historical preservation groups, town governments, aquatic plant managers, fishery managers, water regs personnel, county zoning personnel, and people involved in the preservation of endangered plants and animals can all utilize sensitive area survey data and reports.

How can sensitive area survey results be

Used? The results of this type of survey can be used in many different capacities. Lake organizations have used results for planning and decision making for lake management or protection projects, WDNR personnel use the results for permit decisions regarding shoreline modifications and aquatic plant management. Comprehensive survey results can also be used to spur lake stewardship activities or to provide a wealth of educational information about a specific lake.

For more information contact:

Pamela Stubbe WDNR Water Resources Management Specialist (715) 395-6904 or



Frank Koshere WDNR Statewide Aquatic Plant Manager (715) 392-0807 **APPENDIX H**

PUBLIC EDUCATION MATERIALS



Aquatic Plant Management

the facts about the laws

Why should I care about aquatic plant management (APM)?

Aquatic plants are an important part of healthy ecosystems – both within lakes and rivers and on the shores around them. Aquatic plants provide habitat for fish, invertebrates, and wildlife; prevent shoreline erosion; and protect water quality by uptaking nutrients and producing oxygen. Furthermore, diverse native aquatic plant communities help prevent the establishment of nuisance exotic plants like Eurasian watermilfoil. In order to maintain healthy lakes and rivers, we must maintain healthy native aquatic plant communities.

What are the APM laws?

The Department regulates the removal of aquatic plants 1) any time that chemicals are used and 2) when plants are removed mechanically or manually from an area greater than thirty feet in width along the shore. Historically the Department required a permit only when chemicals were used to control aquatic plants as described in Administrative Rule NR 107 – Aquatic Plant Management. As of September 2001, however, the legislature passed a bill to further protect Wisconsin's invaluable aquatic plant communities. The result is NR 109 – Aquatic Plants: Introduction, Manual Removal & Mechanical Control Regulations.

Who needs a permit to remove aquatic plants?

Any person that controls aquatic plants with chemicals must apply for a Chemical Control of Aquatic Plants Permit from the Department. Any person or organization (e.g. a municipality, lake association, or lake district) that controls aquatic plants mechanically or manually must apply for a Mechanical/Manual Aquatic Plant Control Permit from the Department. The only time a permit is not required to control aquatic plants is when a riparian manually removes or gives permission to someone to manually remove plants, with the exception of wild rice, from his/her shoreline in an area that is thirty feet or less in width along the shore or when the exotic invasive plants Eurasian watermilfoil, curleyleaf pondweed, or purple loosestrife are manually removed.

How do I apply for a permit to remove aquatic plants?

Contact the aquatic plant management specialist in your area to discuss aquatic plant removal/control plans and request the appropriate application for your project.

When do I apply for a permit?

Upon receipt of a *complete* application, the Department has fifteen working days to issue or deny a permit to control or remove aquatic plants. Verification of a complete application and permit issuance, however, may depend on a site inspection of the aquatic plant community.

Where do I go for more information about aquatic plants?

The Department's webpage, <u>dnr.wi.gov</u>, <u>contain</u>s informational resources such as literature, links, and contacts regarding aquatic plants.



For more information on managing aquatic plants, please contact your local APM coordinator. For more information about the new aquatic plant management rules and their development, please contact Frank J. Koshere, Statewide Aquatic Plant Management Coordinator, at (715) 392-0807 or frank.koshere@wisconsin.gov




Native Water-milfoils Late fall and early spring identification characteristics



Several native water-milfoils form winter turions (buds). Turions are overwintering structures that are comprised of densely packed leaves. These turions form on the upper portion of the plant and/or on the plant's side branches during the fall of the year. The turions are often still attached to plants that are found washing up along shorelines in late fall (October-November). These turions break away from the plant and free-float to new areas. In the spring, the turions break dormancy and the small, thick, dark green turion leaves expand and grow. As the plant develops roots and continues to grow, the larger green summer leaves are produced at the tip of the plant. You can sometimes find the turion leaves at the base of the plant even into July. You may also see a "turionic arch" or U-shape at the base of northern water-milfoil throughout the year (early development of the arch is shown in pictures C and D on next page).

Eurasian water-milfoil (EWM) and some native water-milfoils (NWM) do not form winter turions. **If you see turions or the turion leaves, you DO NOT have Eurasian water-milfoil.** If you do not see turions, use other identification features to determine if you have a native water-milfoil or Eurasian water-milfoil. In 2007 some EWM/NWM hybrids were found to have turions. More research is needed in this area.

Whorled Water-milfoil (native)




collected in October



DNR PUB WT-861 2008

Northern Water-milfoil (native)

Turions (pictures A & B). Turion leaf expansion and growth (picture C), followed by formation of summer leaves (picture D).



LOOKING BEYOND THE LAKESHORE: WATERSHED MANAGEMENT

(fact sheet #16 of the Shoreland Management and Lake Classification Series)



Watershed management is critical for lake protection for several reasons:

- Surface water runoff draining from the land surrounding the lake and groundwater flows are likely to enter the lake and affect water quality.
- * A lake's water quality will ultimately reflect poor watershed development.

THE WATERSHED

A watershed is the entire land area or basin that contributes runoff to a body of water. Consideration of the watershed is important for lake protection because the geology, size and slope of the drainage basin, types of land use and amount of impervious surface area within a lake's watershed strongly influences the water quality and ecology of the receiving lake system. All water is essentially linked. Land-based activity occurring in one part of the watershed will inevitably affect water quality downstream. Given that all water is connected within the boundaries of a watershed, it follows that effective watershed management entails recognizing the various sources of pollution within the watershed and addressing them. This means that a community may need to adopt a "multi-tiered" approach consisting of several management actions such as construction site erosion controls, a program of information and education, initiatives to reduce stormwater discharge, and best management practices for lakefront property owners. An effective program will also entail working cooperatively across political jurisdictions; watersheds follow natural boundaries, not political ones.

STATE INITIATIVES

That urban and rural land uses such as agriculture can adversely affect surface waters and groundwater in the watershed was recognized through Wisconsin's Priority Watershed Program. Based on how a given watershed is ranked given certain criteria (administrative rule NR 120), communities can be eligible to receive funding to install best management practices (BMP's) and to put into effect other measures designed to prevent additional pollutants from entering the waterways. Some of the goals of the Priority Watershed Program include: establishment of water quality objectives, identification of nonpoint pollution sources and best management practices (BMP's) for landowners and municipalities, and monitoring of water quality. Specific management practices can include shoreline buffer restoration, streambank stabilization and wetland restoration.

Many federal, state and local agencies have become involved in some aspect of watershed management over the years. Some of these organizations include the Coastal Zone Management Agency, the Wisconsin Department of Agriculture, Trade and Consumer Protection and county land and water conservation departments.

INDIVIDUAL AND COMMUNITY EFFORTS

Watershed management requires one to think beyond the immediate backyard or lake shore to consider a larger water dynamic consisting of stream flow, groundwater flow and surface water runoff. Effective watershed management, then, should include not only measures to control polluted runoff, but also shoreland zoning, pier and surface use management and protection of ecologically critical areas.

Some communities have taken an active role in lake protection and watershed management. The case study below illustrates how individuals and lake groups can work cooperatively with local units of government, state agencies and other entities to address lake and watershed issues at several different levels.

Case Study: Community Initiatives in Green Lake County

Several lake groups around Big Green Lake in Green Lake County (Green Lake Preservation Society, Green Lake Association, Big Green Lake Volunteers) have worked closely with the WDNR (Wisconsin Department of Natural Resources), USGS (United States Geological Survey), the Green Lake Sanitary District and other local units of government over the years to implement various lake and watershed protection projects. Below is a listing of some of the more recent initiatives in this region:

- The lake groups surrounding Big Green Lake pride themselves on their involvement in local planning issues. Members are familiar with county and local government planning procedure, lake and watershed issues and the mechanics of effective citizen participation. Members have been instrumental in passing shoreland zoning amendments and surface use ordinances and have been involved in the review of proposed shoreland developments and pier expansion projects. A county-wide comprehensive planning effort was spear-headed by Big Green Lake groups.
- Property owner's identification of problem areas for nonpoint source pollution led to the construction of detention basins and the revegetation of certain critical areas. The Green Lake Conservancy, a local land trust, in association with the Green Lake Sanitary District and State of Wisconsin have recently purchased several ecologically valuable shoreland-wetland parcels. Plans to acquire additional properties are being developed.
- Lake planning grants have funded comprehensive monitoring of Big Green Lake with strategic placement of automatic samplers and gauging stations. Data obtained on nutrient loading from the surrounding uplands will be critical in the development of a management plan for Big Green Lake and the surrounding watershed. This initiative is being driven by the Green Lake Watershed Alliance, a cooperative effort between the cities of Ripon and Green Lake, Fox-Wolf Basin 2000, the Green Lake Sanitary District and Green Lake and Fond du lac Counties.
- Regular public educational forums have been organized by the Green Lake Preservation Society on topics of watershed-scale significance. The Partners with Education Program engages four area high schools and Ripon College in conducting lake and watershed based research. A core team of trained individuals from the Green Lake Association and the Green Lake Sanitary District visit individual homeowners and provide information on lakefront stewardship.

Additional Sources of Assistance:

Nonpoint Source Water Pollution Abatement Program Implementation Handbook, 1996. Wisconsin Department of Natural Resources .

Dresen, M., Korth, R. 1994. Life on the Edge, Wisconsin Lakes Parternship, University of Wisconsin-Extension, Stevens Point.

Drafted by Tamara Dudiak, UWEX-Lake Specialist (715-346-4744); tdudiak@uwsp.edu . Contributions from Marian Possin, Chair, Green Lake Preservation Society and Charlie Marks, Administrator of Green Lake Sanitary District.



For more information, contact your regional Department of Natural Resources lake coordinator, the Wisconsin Association of Lakes [800/542-5253] or UWEX/UW-Stevens Point [715/346-4744].

HOW ARE AQUATIC INVASIVE SPECIES (AIS) SPREAD?

Many of the invasives that are present in Wisconsin are originally from Europe and Asia. They were introduced into the United States through a variety of activities, such as in the ballast water of ocean-going ships, sport fish stocking, and accidental releases in the horticulture, aquaculture, and aquarium trades.



Unfortunately, aquatic invasive species, or AIS, travel from lake to lake primarily with our help. Since Wisconsin's lakes are essentially islands of water on the landscape, our boats, trailers, fishing nets, personal watercraft, and other equipment are the transportation devices for aquatic invasives. As we travel to lakes across the state, they tag along and become established in new areas. Once introduced, some species can travel to other places without our help, via seeds, fragments, tributaries, and other methods.



For more information about Clean Boats, Clean Waters and how you can help protect Wisconsin's lakes from invasive species, please contact:

Erin Henegar AIS Volunteer Coordinator phone: 715-346-4978 e-mail: ehenegar@uwsp.edu www.uwsp.edu/cnr/uwexlakes/CBCW



Sponsored by the Wisconsin Lakes Partnership PUB-WT-782 2008



Working with boaters to protect Our waters

HELP PREVENT THE INTRODUCTION AND SPREAD OF AQUATIC INVASIVE SPECIES!



Purple Loosestrife Eurasian Water-milfoil Lythrum salicaria Myriophyllum spicatum

Zebra Mussel Dreissena polymorpho

WHAT ARE INVASIVE SPECIES?

Invasive species are non-native plants, animals, or pathogens that may cause environmental or economic harm. In their native environments, invasive species like purple loosestrife or Eurasian water-milfoil have predators and competitors to keep their populations in check. However, when these species are introduced to a new location, those important limiting factors may not be present. The invasives can outcompete the native species by growing faster, maturing earlier, and reproducing more quickly and in larger numbers. This affects the diversity and abundance of native plants and animals, changes ecosystems, and impacts recreational activities.

What you can do!

Share the message CLEAN BOATS = CLEAN WATERS

Volunteers have been an integral part of protecting Wisconsin lakes for over two decades. With so many waterbodies and so few state resources, we rely heavily on volunteer efforts to educate boaters about AIS and how to prevent their spread.

Through the *Clean Boats, Clean Waters* program, volunteers are trained to organize and conduct a boater education campaign in their community. Adults and youth share information with boaters and the general public on AIS and how they travel from lake to lake. Volunteers also show boaters where invasives are most likely to hitch a ride, and encourage boaters to check their boats and equipment for invasive species before they enter the water.



Thanks to our volunteers, public awareness of AIS and how to prevent their spread continues to grow! The information and watercraft inspections that volunteers provide at the boat landings really do make a difference. Consider joining *Clean Boats, Clean Waters* volunteers in working to preserve our lakes!

ALUITYA

Take these AIS PREVENTION STEPS every time you boat

In order to prevent the arrival of new invasive species and keep the invasives already in Wisconsin from spreading further, it is important for all of us to follow the appropriate preventative steps. This message is the core of AIS prevention!

li a

Inspect and remove aquatic plants, animals, and mud from boat, trailer, and equipment before leaving the landing.

Drain all water from boat, motor, live wells, bilge, bait buckets and other containers before leaving the landing.





Ice your catch; don't leave landing with any live fish, bait, or fish eggs.

Dispose of unused bait in trash, not in the water or on land.

Rinse boat and equipment with hot or high pressure water OR Dry boat for at least five days. CLEAN BOILS

www.uwsp.edu/cnr/uwexlakes/CBCW/

State Regulations

Many states have regulations that prohibit the transportation of some or all species of aquatic plants. as well as, the possession and transport of prohibited species such as the zebra mussel.

For More Information

If you would like more information about aquatic invasive species, the problems they cause, regulations to prevent their spread, or methods and permits for their control, contact your state natural resource or conservation agency. Additional information on invasive species issues and problems, and how to prevent their spread is available at the following:



wwwaux.cerc.cr.usgs.gov/MICRA (A membership directory for the Mississippi River Basin Panel, which includes state contacts, is available on the above Web site.)



www.ProtectYourWaters.net

You may also contact:

©2004, State of Minnesota, Department of Natural Resources Printed on recycled paper containing a minimum of 10% post-consumer waste and vegetable based ink

HELP STOP AquatidHitchhikers



Enjoying the great outdoors is

important to many of us. Boating, fishing, hunting, and wildlife watching are traditions that we want to preserve for our children and their children. Today, these traditions are at risk. Aquatic invaders such as round goby, zebra

mussels, purple loosestrife. Eurasian watermilfoil. bighead and silver carp, and New Zealand mudsnail threaten our valuable waters and recreation. These and other non-native. or exotic, plants and animals do not naturally occur in our waters and

are called invasive species because they cause ecological or economic harm.

The main way invasive species get into lakes, rivers, and wetlands is by "hitching" rides with anglers, boaters, and

Eurasianwatermilfoil

other outdoor recreationists. If you leave a body of water without taking precautions recommended in this brochure, you may be transporting these harmful species from one lake, river, or wetland to another. These "aguatic hitchhikers," such as Eurasian watermilfoil (right), have invaded many waters, doing irreparable harm to lakes, streams, and wetlands and their native inhabitants.

The good news is that the majority of waters are not yet infested with invasive species and you can help protect our valuable waters.

Stop Aquatic Hitchhikers!

Aquatic hitchhikers can spread in many ways such as on aquatic plants, on recreational equipment, and in water. Fortunately, there are a few simple actions you can take to prevent them from spreading.



In many states and provinces it is illegal to transport aquatic invasive species, so taking the following actions may also help avoid a citation (see back page).

INSPECT yourboat, trailer, and equipment and **REMOVE** visible aquatic plants, animals, and mud before leaving the water access.

It is important to carefully remove all plant fragments before you leave the access area to ensure you are not transporting an invasive plant species. This will also reduce the threat of moving zebra mussels that hitchhike by attaching to aquatic plants.



"Stop Aquatic Hitchhikers!" is a national campaign that helps recreational users to become part of the solution in stopping the transport and spread of aquatic invasive species.

DRAIN water

fromyourboat, motor, bilge, live wells, and baitcontainersbefore leaving the water access.

Many types of invasive species are very small and easily overlooked. For example, zebra mussel larvae are invisible to the naked eye. Seeds or small fragments of invasive

plants and animals survive.

plants, spiny waterfleas, eggs of fish and small aquatic animals, and fish diseases can be carried in water. Draining water before you leave the access area will effectively reduce the chance that any remaining



Spiny waterfleas are tiny animals that can be a problem for anglers because they form gelatinous globs on fishing lines, lures, and downrigger cables. Their eggs can remain viable out of water for a long time, so it is important to inspect and remove them from equipment.

REPORT new sightings.

If you suspect a new infestation of an invasive plant or animal, save a specimen and report it to a local natural resource or Sea Grant office. Many agencies have "ID" cards, Web sites, and volunteer monitoring networks to help you identify and report invasive species.


DISPOSE of unwanted bait and other animals or aquatic plants in the trash.

Releasing live animals and plants in a lake, river, or along the shore often causes invasive species to become established. Identifying fish when they are small is difficult and it is hard to be absolutely sure there are no invasive fish in your bait bucket. Even earthworms



on the ground.

Likewise, other aquatic plants or Round gobies are bottom-dwelling animals that you fish from Europe. They're aggressive, collect, or buy in a attacking bait and eating the eggs of pet store, should other fish, such as smallmouth bass. This never be released aggressive behavior contributes to the into the wild. decline of valuable sport fish populations.



Silver (pictured) and bighead carp from Asia are threats to aquatic ecosystems and water recreation. Silver carp can jump into boats and hit boaters and waterskiers. Because young silver carp look similar to native minnows they could accidentally be spread via live bait.

SPRAY, RINSE, or DRY boats and

recreational equipment to remove or kill species that were not visible

when leaving a waterbody. Before transporting to another water:

• Spray/rinse with high pressure, and/or hot tap water (above 104° F or 40° C). especially if moored for more than a day.

- Or -Dry for at least five days.

CONSULT your natural resource agency.

Do-it-yourself control treatments could be illegal and can make matters worse by harming native fish, wildlife, and plants. It is best to contact your natural resource agency before you try to control an invasive species or add new plants along your shoreline. These agencies can

and notify you what permits are required.

Purple loosestrife invades wetlands, degrading wildlife habitat. Its seeds can be present in large amounts in mud that might be incidentally moved on waders, boots, and equipment



Zebra mussels attach to native mussels, plants, and boats. They foul beaches, cut swimmers' and . dogs' feet, interfere with food webs, and clog water intakes.

Purple loosestrife

provide recommendations

ADDITIONAL STEPS are

recommended for the following activities.

Shore and fly-fishing

Remove aquatic plants, animals, and mud from waders and hip boots.

Drain water from bait containers.

Personal watercraft

Avoid running engine through aquatic plants.

Run engine for 5-10 seconds on the trailer to blow out excess water and vegetation from internal drive, then turn off engine.

Remove aquatic plants and animals from water intake grate, steering nozzle, watercraft hull, and trailer.

Sailing

Remove aquatic plants and animals from hull, centerboard or bilgeboard wells, rudderpost area, and trailer.

Scuba diving

Remove aquatic plants, animals, and mud from equipment.

Drain water from buoyancy compensator (bc), regulator, tank boot, and other containers. Rinse suit and inside of bc with hot water.

Waterfowl hunting

Remove aquatic plants, animals, and mud from boat, motor, trailer, waders or hip boots. decoy lines, and anchors (elliptical and bulb-shaped anchors can help reduce snagging aquatic plants).

Cut cattails or other plants above the waterline when they are used for camouflage or blinds.





